NOTICE!!

These documents have been scanned! Do not place un-scanned documents beneath this notice! Do not remove this notice from this file!

GPO Jacket No. 560-102 Print Order 61540 Rise Business Services, LLC Job=AZ15 5/16/2019



Box Number= AZ15054



Claim Begin-End: AMC412210-AMC412210

1 Initial Receipt



United States Department of the Interior Bureau of Land Management

LANDS/RECREATION & PLANNING ONE N CENTRAL AVE PHOENIX, AZ 85004 -2203

Phone: 602-417-9200

Receipt

No:

2467407

Transaction #: 2543625

Date of Transaction: 11/22/2011

CUSTOMER:

DEC 15 2011 QB

EDWARD C HUSTING

PO BOX 814

CONGRESS,AZ 85332-0814 US

LINE #	QTY	DESCRIPTION	REMARKS	UNIT PRICE	TOTAL
1	1.00	LOCATABLE MINERALS / MINING CLAIMS-NEW,UNADJUD, ONE OR MORE AUTH NOS / NEW MINING CLAIM LOCATION FEE \$34 CASES: AMC412210/\$34.00		- n/a -	34.00
2	1.00	LOCATABLE MINERALS / MINING CLAIMS-NEW,UNADJUD, ONE OR MORE AUTH NOS / NEW MINING CLAIM MAINT FEE \$140 CASES: AMC412210/\$140.00		- n/a -	140.00
3	1.00	LOCATABLE MINERALS / MINING CLAIMS-NEW,UNADJUD, ONE OR MORE AUTH NOS / NEW MINING CLAIM PROCESSING FEE \$15 CASES: AMC412210/\$15.00		- n/a -	15.00
4	1.00	LOCATABLE MINERALS / MINING CLAIMS-NOT NEW- UNADJUD,ONE AUTH NO. ONLY / MINING CLAIM MONEY RECEIVED CASES: AMC412210/\$10.00	Amen downt	- n/a -	10.00
			TOTAL	J:	\$199.00

		PAYMENT INFORMATION	
NOTE: Iter	ns will appear on credit	card statement as "Bureau of Land Mgmt	CO".
1	AMOUNT:	199.00	POSTMARKED: N/A
	TYPE:	CREDIT CARD	RECEIVED: 11/22/2011
		HUSTING, EDWARD C PO BOX 814 CONGRESS AZ 85332-0814 US	
	CARD NO:	XXXXXXXXXXXX1750	AUTH CODE: 47034P
	NAME ON CARD:	EDWARD C HUSTING	
	EXPIRES:	09/2014	
	SIGNATURE:		

RE.	MA	IR	S
-----	----	-----------	----------

NOTICE!!

These documents have been scanned! Do not place un-scanned documents beneath this notice! Do not remove this notice from this file!

GPO Jacket No. 560-102 Print Order 61540 Rise Business Services, LLC Job=AZ15 5/16/2019



Box Number = AZ15054



Claim Begin-End: AMC412210-AMC412210

2 Correspondence





United States Department of the Interior



BUREAU OF LAND MANAGEMENT Arizona State Office One North Central Avenue, Suite 800 Phoenix, Arizona 85004-4427 www.blm.gov/az/

NOV 0 4 2014

In Reply Refer To: 3800 (9310) RM AMC412210, AMC414683

CERTIFIED MAIL – RETURN RECEIPT REQUESTED 7014 0150 0000 5453 3307

NOTICE

EDWARD C. AND KATHLEEN A. HUSTING 11805 AVENIDA SIVRITA SAN DIEGO, CA 92128-4530

BADGER, OH MY GOLD, RED FLATS TOP, ROCKY GULCH, THE RUSTY PICK, UPPER ANTELOPE EAST, UPPER ANTELOPE WEST AMC412210, AMC414687-AMC414692

Maintenance Fee Waiver Held for Rejection

This office received the Maintenance Fee Waiver Certification (waiver) for the above listed mining claim(s). The waiver is not properly completed and does not meet the annual filing requirements.

In accordance with 43 Code of Federal Regulations (CFR) 3835.10, the name, address, and original signatures of all owners of the mining claim must be included on the waiver form. Please correct the discrepancy as noted below:

Powers of Attorney were provided; however, the agent did not sign in the space provided for each owner's signature. If an agent signs, he should sign his own name, print his name and identify himself as signing on behalf of an owner.

In order to correct the defect in the waiver, per 43 CFR 3835.93, you must provide this office with the requested information within 60 days of your receipt of this notice. If you are unable to provide this information, you have the option of paying the annual maintenance fee of \$155 per claim (\$155 per 20 acres for placer claims larger than 20 acres). If we do not receive the requested corrections within the 60 day time frame, the claim(s) will be declared forfeited and closed.

SENDER: COMPLETE THIS SECTION	COMPLETE THIS SECTION ON DELIVERY		
 Complete items 1, 2, and 3. Also complete item 4 if Restricted Delivery is desired. Print your name and address on the reverse so that we can return the card to you. Attach this card to the back of the mailpiece, or on the front if space permits. 	A. Signature X		
EDWAND C. AND KATHLESS A. HUSTING 11805 AVENIDA SIVRITA	D. Is delivery address different from item 1? Yes If YES enter delivery address below: No N		
SAN DIEGO CA 92128-4530 9310/RM/AMC412210, AMC414683	3. Service Type ☐ Certified Mail® ☐ Priority Mail Express™ ☐ Registered ☐ Return Receipt for Merchandise ☐ Insured Mail ☐ Collect on Delivery 4. Restricted Delivery? (Extra Fee) ☐ Yes		
2. Article Number (Transfer from service label) 7014	1150 0000 5453 3307		
PS Form 3811, July 2013 Domestic Ret	urn Receipt		

UNITED STATES POSTAL SERVICE



First-Class Mail Postage & Fees Paid USPS Permit No. G-10

• Sender: Please print your name, address, and ZIP+4® in this box®

U.S. DEPARTMENT OF THE INTERIOR BUREAU OF LAND MANAGEMENT ARIZONA STATE OFFICE ONE NORTH CENTRAL AVENUE, SUITE 800 PHOENIX, AZ 85004-4427 Please include your AMC serial number on all correspondence. If additional information is required, please contact RéAnn Myers at 602-417-9413.

Sincerely,

Rebecca Heick

Acting Deputy State Director Lands and Minerals Division

Robecca Heick

2 Enclosures:

- 1 Copy of submitted waiver
- 2 Additional Owners



United States Department of the Interior

TAKE PRIDE IN AMERICA

BUREAU OF LAND MANAGEMENT Arizona State Office One North Central Avenue, Suite 800 Phoenix, Arizona 85004-4427 www.blm.gov/az/

NOV 0 4 2014

In Reply Refer To: 3800 (9310) RM AMC344707, AMC345232, AMC403516, AMC412210, AMC414683, AMC426134

CERTIFIED MAIL - RETURN RECEIPT REQUESTED 7014 0150 0000 5453 3277

NOTICE

MELBURN N. VROOMAN ROBERT J. PRITTY PO BOX 814 CONGRESS, AZ 85332-0814

COUGAR RUN, LIKKER GITTER, THATS SO NICE #2, BADGER, CROSSOVER, DE VAULT PLACER, FLETCHERS GOLD, FLETCHERS GOLD EXT, OH MY GOLD, RED FLATS TOP, ROCKY GULCH, THE RUSTY PICK, UPPER ANTELOPE EAST, UPPER ANTELOPE WEST, VIVA GOLD, FIRST FORTY, SECOND FORTY AMC344708, AMC345233, AMC403518, AMC412210, AMC414683-AMC414693, AMC426136, AMC426137,

Maintenance Fee Waiver Held for Rejection

This office received the Maintenance Fee Waiver Certification (waiver) for the above listed mining claim(s). The waiver is not properly completed and does not meet the annual filing requirements.

In accordance with 43 Code of Federal Regulations (CFR) 3835.10, the name, address, and original signatures of all owners of the mining claim must be included on the waiver form. Please correct the discrepancy as noted below:

- 1. Powers of Attorney were provided; however, pages 1 and 2 of Robert J. Pritty's Power of Attorney was not attached to the waiver.
- 2. The document is missing signatures. Next to each name there must be a signature: either that of the owner, or an authorized agent. The agent did not sign in the space provided for each owner's signature. If an agent signs, he should sign his own name, print his name and identify himself as signing on behalf of an owner.

CORRECTED FOR AND WASVERS RECEDIED 11/26/2011 PM In order to correct the defect in the waiver, per 43 CFR 3835.93, you must provide this office with the requested information within 60 days of your receipt of this notice. If you are unable to provide this information, you have the option of paying the annual maintenance fee of \$155 per claim (\$155 per 20 acres for placer claims larger than 20 acres). If we do not receive the requested corrections within the 60 day time frame, the claim(s) will be declared forfeited and closed.

Please include your AMC serial number on all correspondence. If additional information is required, please contact RéAnn Myers at 602-417-9413.

Sincerely,

Rebecca Heick

Acting Deputy State Director Lands and Minerals Division

Rebecca Heick

2 Enclosures:

1 - Copy of submitted waiver

2 - Additional Owners

UNITED STATES POSTAL SERVICE



First-Class Mail Postage & Fees Paid USPS Permit No. G-10

Sender: Please print your name, address, and ZIP+4 in this box

U.S. DEPARTMENT OF THE INTERIOR BUREAU OF LAND MANAGEMENT ARIZONA STATE OFFICE ONE NORTH CENTRAL AVENUE, SUITE 800 PHOENIX, AZ 85004-4427

SENDER: COMPLETE THIS SECTION	COMPLETE THIS SECTION ON DELIVERY		
 Complete items 1, 2, and 3. Also complete item 4 if Restricted Delivery is desired. Print your name and address on the reverse so that we can return the card to you. Attach this card to the back of the mailpiece, or on the front if space permits. 	A. Signature Agent Addressee B. Received by (Printed Name) C. Date of Delivery		
1. Article Addressed to:	D. Is delivery address different from item 1? \(\simeg\) Yes If YES, enter delivery address below: \(\simeg\) No		
MELBURN N. VROOMAN AND ROBERT J. PRITTY PO BOX 814 CONGRESS AZ 85332-0814	PHOENIX, ARIZONA		
9310/RM/AMC344707/345232/403516/4 12210/4144-83/426134	3. Service Type ☐ Certified Mail® ☐ Priority Mail Express™		
	☐ Registered ☐ Return Receipt for Merchandise ☐ Insured Mail ☐ Collect on Delivery 4. Restricted Delivery? (Extra Fee) ☐ Ves		
2. Article Number			

NOTICE!!

These documents have been scanned! Do not place un-scanned documents beneath this notice! Do not remove this notice from this file!

GPO Jacket No. 560-102 Print Order 61540 Rise Business Services, LLC Job=AZ15 5/16/2019



Box Number= AZ15054



Claim Begin-End: AMC412210-AMC412210

3 Transfers



NO DOCUMENTS FOUND

NO DOCUMENTS FOUND

NOTICE!!

These documents have been scanned! Do not place un-scanned documents beneath this notice! Do not remove this notice from this file!

GPO Jacket No. 560-102 Print Order 61540 Rise Business Services, LLC Job=AZ15 5/16/2019



Box Number = AZ15054



Claim Begin-End: AMC412210-AMC412210

4 Miscellaneous



NO DOCUMENTS FOUND

NO DOCUMENTS FOUND

NOTICE!!

These documents have been scanned! Do not place un-scanned documents beneath this notice! Do not remove this notice from this file!

GPO Jacket No. 560-102 Print Order 61540 Rise Business Services, LLC Job=AZ15 5/16/2019



Box Number = AZ15054



Claim Begin-End: AMC412210-AMC412210

5 Annual Filings



Form 3830-2 (January 2017)

UNITED STATES DEPARTMENT OF THE INTERIOR BUREAU OF LAND MANAGEMENT

MAINTENANCE FEE WAIVER CERTIFICATION

412210 414683

FORM APPROVED OMB NO. 1004-0114

Expires: January 31, 2020

SEE INSTRUCTIONS ON PAGE 2

- This small miner waiver is filed for the assessment year beginning on September 1, 2019 ending on September 1,
- The undersigned and all related parties owned ten or fewer mining claims, mill, or tunnel sites located and maintained on Federal lands in the United States of America on September 1, 2019
- The undersigned have performed the assessment work required by law for each mining claim listed prior to filing this waiver and understand that by filing this form, the undersigned must file an affidavit of assessment work with the Bureau of Land Management (BLM) by the December 30th following the filing of this waiver.
- The undersigned understand that if the assessment work obligation has not yet come due under 30 U 5.C. 28 (for those claims in their first assessment year only), a notice of intent to hold reciting this condition must be recorded by the December 30th following Le filing of this waiver.
- The undersigned understand that mill and tunnel sites may also be listed on this waiver and be vaived from payment of the maintenance fee, and that a notice of intent to hold for these sites is required to be filed with the BLM by the December 30th following the filing of this waiver.
- The undersigned understand and acknowledge that pursuant to 43 U.S.C. 1212 and 18 U.S.C. 1001, the filing or recording of a false, fictitious, or fraudulent document with the BLM may result in a fine of up to \$250,000, a prison term not to exceed five years, or both.
- The mining claims, mill or tunnel sites for which this waiver from payment of the maintenance fees is requested are:

CLAIM OR SITE NAME	BLM RE	CORDATION SERI	AL NOWIDLIC
1. BADGER	AMC 412210).	
2. OH MY GOLD	AMC 414687	- 100	ČD.
3. RED FLATS TOP	AMC 414688	9 9	X
4. THE RUSTY PICK	AMC 414690	HOENIX.	N Z
5. UPPER ANTELOPE EAST	AMC 414691	× 2	STATE OF THE STATE
5. UPPER ANTELOPE WEST	AMC 414692	AR	===
7. ROCKY GULCH	AMC 414689		29
3.		× ×	
).		00	R
10.		,	
EDWARD C HUSTING	X Thisty	-i-Fit	
(Owner's Name - Please Print)		er's Signature)	02818
11805 AVENIDA SIVRITA	SAN DIEGO	CA	92818 (Zip Code)
· · · · · · · · · · · · · · · · · · ·			92818 (Zip Code)
11805 AVENIDA SIVRITA (Owner's Mailing Address)	SAN DIEGO (City)	CA (State)	
(Owner's Mailing Address) KATHLEEN A HUSTING (Owner's Name - Please Print)	SAN DIEGO (City) X Kararea Alustia	CA (State)	(Zip Code)
(Owner's Mailing Address) KATHLEEN A HUSTING (Owner's Name - Please Print)	SAN DIEGO (City) X Kacaca a Hustin (Owner SAN DIEGO	CA (State)	(Zip Code)
(Owner's Mailing Address) KATHLEEN A HUSTING (Owner's Name - Please Print)	SAN DIEGO (City) X Kararea Alustia	CA (State)	(Zip Code)
(Owner's Mailing Address) (ATHLEEN A HUSTING (Owner's Name - Please Print) 1805 AVENIDA SIVRITA	SAN DIEGO (City) X Kacaca A Hustis (Owns) SAN DIEGO (City)	CA (State) CS Signature) CA	(Zip Code)
(Owner's Mailing Address) (ATHLEEN A HUSTING (Owner's Name - Please Print) 11805 AVENIDA SIVRITA (Owner's Mailing Address)	SAN DIEGO (City) X Kacaca A Hustis (Owns) SAN DIEGO (City)	CA (State) CS Signature) CA (State)	(Zip Code)
(Owner's Mailing Address) (ATHLEEN A HUSTING (Owner's Name - Please Print) (1805 AVENIDA SIVRITA (Owner's Mailing Address) (Owner's Name - Please Print)	SAN DIEGO (City) X Kacaca A Hustis (Owned) SAN DIEGO (City) (Owned)	CA (State) CA (State) CA (State) er's Signature) er's Signature)	(Zip Code) 92818 (Zip Code)
(Owner's Mailing Address) KATHLEEN A HUSTING (Owner's Name - Please Print) 11805 AVENIDA SIVRITA (Owner's Mailing Address) (Owner's Name - Please Print) (Owner's Name - Please Print)	SAN DIEGO (City) X Kacaca A Hustis (Owned) SAN DIEGO (City) (Owned)	CA (State) CA (State) CA (State) CA (State) CState)	92818 (Zip Code)

· Farm 3830-4 (January 2017)

UNI STATES **DEPARTMENT OF THE INTERIOR**

BUREAU OF LAND MANAGEMENT

FORM APPROVED OMB NO.: 1004-0114 Expires: January 31, 2020

AFFIDAVIT OF ANNUAL ASSESSMENT WORK

	7,010
WHEN RECORDED, MAIL DOCUMENT TO:	35883
NAME: MEL VROOMAN	35883 40351
ADDRESS: PO BOX 898	44123
CITY, STATE, ZIP: CONGRESS AZ 85332	
	FOR COUNTY RECORDER'S USE
	No. of Claims 7
	x \$10/claim
	Total due BLM \$ 70

TO ALL WHOM IT MAY CONCERN:

1. The undersigned certifies that at least \$100 per claim was expended for development, labor and improvements, or equivalent value added, as the annual assessment work for the assessment year ending for the following contiguous unpatented mining claim(s), located in the County of September 1, 2018 YAVAPAI , in the State of ARIZONA

BLM Serial No.	Name of Claim	Tp Exa	Rg mple: 131	Sec N 5E 14	Mer MDM	County Recordation Book and Page No.	Co. Recording
412210	BADGER	13N	1W	21	GSRM	B4835 P800	9/23/2011
414687	OH MY GOLD	10N	4W	18	GSRM	B4870 P928	3/29/2012
414688	RED FLATS TOP	10N	4W	18	GSRM	B4870 P924	3/29/2012
414690	THE RUSTY PICK	10N	4W	18	GSRM	B4870 P926	3/29/2012
414691	UPPER ANTELOPE EAST	10N	4W	17	GSRM	B4870 P929	3/29/2012
414692	UPPER ANTELOPE WEST	10N	4W	17	GSRM	B4870 P930	3/29/2012
414689	ROCKY GULCH	10N	4W	18	GSRM	B4870 P927	3/29/2012
						7 5	
							350
						7 6	

2. Type of labor and improvements (specify what was done and give the total value for that labor and improvement to show at least \$100 for each claim). If a geological, geochemical, or geophysical survey was performed, as per 30 U.S.C. 28-1, reference the title of the report of survey, give cost and date of the survey and report, and indicate it was filed with the County Recorder:

Description of Work Performed	Value of Work Performed	Date Work Was Performed
CLAIM IMPROVEMENTS,ROAD REPAIR,CLEANUP,LABOR	\$1450	10/24,10/25 2017
		3/16-19 2018
		4/12 - 4/15 2018
		5/11.12.13.14, 2018
	·	

Name (please print) MEL VROOMAN	Current Mailing Address (please print) PO BOX 898 CONGRESS, AZ 85332	
micrais contained therein. Be sui	n person who holds and claims the subject mining claim(s) fore to indicate if there is a change of address:	or the va
Same (please print) EDWARD C HUSTING	Current Mailing Address (please print) 11805 AVENIDA SIVRITA SAN DIEGO, CA 928	18
/ATIU CENT A 11116		
(ATHLEEN A HUSTING	11805 AVENIDA SIVRITA SAN DIEGO,CA 928	318
ATHLEEN A HUSTING	11805 AVENIDA SIVRITA SAN DIEGO,CA 928	318
ATHLEEN A HUSTING	11805 AVENIDA SIVRITA SAN DIEGO,CA 928	
ATHLEEN A HUSTING		
ATHLEEN A HUSTING	- TO 15	
ATHLEEN A HUSTING	- P - P - P - P - P - P - P - P - P - P	
ne undersigned testifies that on		

(Form 3830-4, page 2)

(Continued on page 3)

markings sufficient to appropriately designate the corner of the claim to which it pertains and the name of the
I hereby certify under penalty of perjury under the laws of the State of ARIZONA that the foregoing statements are true and correct: Molburn Date: Colice 18 Colice 1
Title 18 U.S.C. 1001 and 43 U.S.C. 1212 make it a crime for any person knowingly and willfully to make to any department or agency of the United States any false, fictitious or fraudulent statements or representations as to any matter within its jurisdiction.
SUBSCRIBED AND SWORN TO before me, this
Title: NOTORY PUBLIC My Commission Expires: FB. 15, 2020 Crystal Santlago Notary Public Maricopa County, Arizona My Comm. Expires 02-15-2020
INSTRUCTIONS
 This is an optional form that may be used to satisfy the requirements for the Bureau of Land Management (BLM) under the provisions of 43 U.S.C. §1744 and 30 U.S.C. §28-28d and the regulations thereunder (43 CFR part 3835). Since local and State laws may vary, you should contact your local and State agencies where the claims are located to ensure all applicable laws and requirements are satisfied. The claimant(s) must fill in the date in paragraph 1 for the applicable assessment year and the county and state where the claims are located. All claim names, BLM serial numbers, legal descriptions, and original county recording information must be listed for the claims pertaining to this assessment notice. The claimant(s) must complete paragraph 2 listing all labor or improvements which was performed on or did.

The claimant(s) must complete paragraph 2 listing all labor or improvements which was performed on or did benefit the subject mining claims. The value and date of the labor or improvements must also be listed. The total

amount of labor or improvements can be listed, but the total expenditure must equal at least \$100 for each claim. The names and current mailing addresses of the person(s) performing the labor shall be listed in paragraph 3.

6. The name and current mailing address of each owner (claimant) of the claims shall be listed in paragraph 42. The mailing address shall be the owner's address and not the address of an agent or anyone representing the claimant. Be sure to note if there has been a change of address.

7. Paragraph 5 shall be completed to show the date it was verified that all monuments required by law were properly

erected, all notices were posted, and that corners were appropriately designated for all claims listed.

An exact legible reproduction or duplicate (other than microfilm or other electronic media) of this affidavit or another type of affidavit of assessment work that you file or will file in the county where each claim is located, must be filed with the BLM on or before December 30 of the calendar year in which the assessment year ends. For mill or tunnel sites, a separate notice of intent to hold must be filed with the BLM on or before December 30. Requirements for filing a notice of intent to hold can be found at 43 CFR 3835.33.

A processing fee of \$10 for each claim listed must be remitted to the BLM along with this or any other affidavit

of assessment work.

Form 3830-4 (January 2017)

UNITED STATES DEPARTMENT OF THE INTERIOR BUREAU OF LAND MANAGEMENT

FORM APPROVED OMB NO.: 1004-0114 Expires: January 31, 2020

AFFIDAVIT OF ANNUAL ASSESSMENT WORK

WHEN RECO	RDED, MAIL DOCUMENT	TO:					
NAME:	obert Pritty						
ADDRESS:	POB 814						
CITY, STATE, Z	Congress, 4	2853	332		FOR CO	UNTY RECORDER'S	USE
						No. of Claims 3	
						x \$10/claim	
1. The unders	M IT MAY CONCERN: signed certifies that at lents, or equivalent value add 1, 2018 for the followir , in the State	ied, as th	ie annua uous un	1 accec	sment w	ork for the accommon	nt, labor and
BLM Serial No.	Name of Claim	Tp Exai	Rg mple: 13N	Sec 5E 14	Mer MDM	County Recordation Book and Page No.	Co. Recording Date
426136	FIRST FORTY	9N	4W	18	GSR	B 4996 P 754	12/12/13
426137	SECOND FORTY	9N	4W	18	GSR	B 4996 P 755	12/12/13
414683	CROSSOVER	10N	4W	18	GSR	B 4870 P 925	3/29/12
						7 5	1
		×				× w	28
							ols
						2 .0	77
		1 1				She say	10 1

2. Type of labor and improvements (specify what was done and give the total value for that labor and improvement to show at least \$100 for each claim). If a geological, geochemical, or geophysical survey was performed, as per 30 U.S.C. 28-1, reference the title of the report of survey, give cost and date of the survey and report, and indicate it was filed with the County Recorder:

Description of Work Performed	Value of Work Performed	Date Work Was Performed
Claim Improvements, road repairs, clean up, labor,	\$425	2/13/18, 4/22/18
	,	

3. Name and mailing address of each person who performed the labor and improvements: Name (please print) **Current Mailing Address (please print)** ROBERT PRITTY PO BOX 814, CONGRESS, AZ 85332 PATRICIA STEINMETZ 3115 N. FAIRVIEW AVE #68, TUCSON, AZ 85705 4. Name and mailing address of each person who holds and claims the subject mining claim(s) for the valuable minerals contained therein. Be sure to indicate if there is a change of address: Name (please print) **Current Mailing Address (please print)** ROBERT PRITTY POB 814, CONGRESS, AZ 85332 PATRICIA STEINMETZ 3115 N. FAIRVIEW AVE #68, TUCSON, AZ 85705 5. The undersigned testifies that on the date of 5/2 , 2018 all monuments required by law were erected upon the subject claim(s), and all notices required by law were posted on the subject claim(s) or copies thereof were in place, and at said date, each corner monument bore or contained

markings sufficient to appropriately designate the corner of the claim to wh claim(s).	ich it pertains and the name of the
I hereby certify under penalty of perjury under the laws of the State of foregoing statements are true and correct: Date: 7/32 (Signature of person responsible for above statement)	
Title 18 U.S.C. 1001 and 43 U.S.C. 1212 make it a crime for any person knowingly and agency of the United States any false, fictitious or fraudulent statements or representations	willfully to make to any department or
Notary Block	
SUBSCRIBED AND SWORN TO before me, this7 day of30	20 13
By: MAR L	
(Signature of Affiant) Title: ARTHUR Notary Public - Sta MARICOPA (te of Arizona
My Commission Expires: 5 20 January 15	n Expires

INSTRUCTIONS

- 1. This is an optional form that may be used to satisfy the requirements for the Bureau of Land Management (BLM) under the provisions of 43 U.S.C. §1744 and 30 U.S.C. §28-28d and the regulations thereunder (43 CFR part 3835). Since local and State laws may vary, you should contact your local and State agencies where the claims are located to ensure all applicable laws and requirements are satisfied.
- 2. The claimant(s) must fill in the date in paragraph 1 for the applicable assessment year and the county and state where the claims are located.
- 3. All claim names, BLM serial numbers, legal descriptions, and original county recording information must be listed for the claims pertaining to this assessment notice.
- 4. The claimant(s) must complete paragraph 2 listing all labor or improvements which was performed on or did benefit the subject mining claims. The value and date of the labor or improvements must also be listed. The total amount of labor or improvements can be listed, but the total expenditure must equal at least \$100 for each claim.
- 5. The names and current mailing addresses of the person(s) performing the labor shall be listed in paragraph 3.
- 6. The name and current mailing address of each owner (claimant) of the claims shall be listed in paragraph 4. The mailing address shall be the owner's address and not the address of an agent or anyone representing the claimant. Be sure to note if there has been a change of address.
- 7. Paragraph 5 shall be completed to show the date it was verified that all monuments required by law were properly erected, all notices were posted, and that corners were appropriately designated for all claims listed.
- 8. An exact legible reproduction or duplicate (other than microfilm or other electronic media) of this affidavit or another type of affidavit of assessment work that you file or will file in the county where each claim is located, must be filed with the BLM on or before December 30 of the calendar year in which the assessment year ends. For mill or tunnel sites, a separate notice of intent to hold must be filed with the BLM on or before December 30. Requirements for filing a notice of intent to hold can be found at 43 CFR 3835.33.
- 9. A processing fee of \$10 for each claim listed must be remitted to the BLM along with this or any other affidavit of assessment work.

Form 3830-4 (January 2017)

UN STATES DEPARTMENT OF THE INTERIOR BUREAU OF LAND MANAGEMENT

AFFIDAVIT OF ANNUAL ASSESSMENT WORK

FORM APPROVED OMB NO.: 1004-0114 Expires: January 31, 2020

WHEN RECORDED, MAIL DOCUMENT TO:	
NAME: PATRICIA STEINMETZ	
ADDRESS: 3115 N. FAIRVIEW AVE. #68	
CITY, STATE, ZIP: TUCSON, AZ 85705	
	FOR COUNTY RECORDER'S USE
	No. of Claims 6
	x \$10/claim
TO ALL WHOM IT MAY CONCERN:	Total due BLM \$ 60
1. The undersigned certifies that at least \$100 per comprovements, or equivalent value added, as the annumation September 1, 2018 for the following contiguous un yavapai in the State of ARIZONA	al accecement work for the accessor

BLM Serial No.	Name of Claim	Tp Exa	Rg mple: 13	Sec N 5E 14 N	Mer IDM	County Recordation Book and Page No.	Co. Recording
426139	LITTLE WEAVER	9N	5W	24	GSR	B 4999 P 792	12/31/13
426141	RED TWISTER	10N	5W	25	GSR	B 4999 P 788	12/31/13
426142	TWISTED SISTER	10N	5W	25	GSR	B 4999 P 789	12/31/13
426138	INDIAN CREEK NORTH	10N	5W	25/26	GSR	B4999 P 790	12/31/13
426140	RED METAL	10N	5W	25	GSR	B 4999 P 791	12/31/13
426134	EAST TWENTY	9N	4W	18	GSR	B 4999 P 756	12/12/13
						7 3	
						S C	1.00
						× 6	

_, in the State of ARIZONA

2. Type of labor and improvements (specify what was done and give the total value for that labor and improvement to show at least \$100 for each claim). If a geological, geochemical, or geophysical survey was performed, as per 30 U.S.C. 28-1, reference the title of the report of survey, give cost and date of the survey and report, and indicate it was filed with the County Recorder:

Description of Work Performed	Value of Work Performed	Date Work Was Performed
Claim Improvements, road repairs, clean up, labor,	\$550	3/16/18, 5/5/18
	7	

Name (please print) PATRICIA STEINMETZ	Current Mailing Address () 3115 N. FAIRVIEW AVE	please print) #68, TUCSC	ON, A	AZ 8	5705
Name and mailing address of each	n person who holds and claims the su	hiect mining al	laim(g) for	tho wo
minerals contained therein. Be su	are to indicate if there is a change of a	iddress:	anne	3) 101 1	ine va
Name (please print) PATRICIA STEINMETZ	Current Mailing Address (p 3115 N. FAIRVIEW AVE #4		ΑZ	8570	5
	Current Mailing Address (p 3115 N. FAIRVIEW AVE #		AZ	8570	5
			AZ	8570	5
			7	8570	5
			TO STATE OF THE ST	8570	5
			7	8570	5
			7	8570	5
			7	8570	5

markings sufficient to appropriately designate the corner of the claim to which it pertains and the name of the claim(s). I hereby certify under penalty of perjury under the laws of the State of ARIZONA that the foregoing statements are true and correct: (Signature of person responsible for above statement) Title 18 U.S.C. 1001 and 43 U.S.C. 1212 make it a crime for any person knowingly and willfully to make to any department or agency of the United States any false, fictitious or fraudulent statements or representations as to any matter within its jurisdiction. Notary Block SUBSCRIBED AND SWORN TO before me, this day of (Signature of Affiant) ARTHUR SANA Notary Public - State of Arizona Title: MARICOPA COUNTY My Commission Expires My Commission Expires: INSTRUCTIONS 1. This is an optional form that may be used to satisfy the requirements for the Bureau of Land Management (BLM) under the provisions of 43 U.S.C. §1744 and 30 U.S.C. §28-28d and the regulations thereunder (43 CFR part

- 3835). Since local and State laws may vary, you should contact your local and State agencies where the claims are located to ensure all applicable laws and requirements are satisfied.
- 2. The claimant(s) must fill in the date in paragraph 1 for the applicable assessment year and the county and state where the claims are located.
- 3. All claim names, BLM serial numbers, legal descriptions, and original county recording information must be listed for the claims pertaining to this assessment notice.
- The claimant(s) must complete paragraph 2 listing all labor or improvements which was performed on or did benefit the subject mining claims. The value and date of the labor or improvements must also be listed. The total amount of labor or improvements can be listed, but the total expenditure must equal at least \$100 for each claim.
- The names and current mailing addresses of the person(s) performing the labor shall be listed in paragraph 3.
- The name and current mailing address of each owner (claimant) of the claims shall be listed in paragraph 4. The mailing address shall be the owner's address and not the address of an agent or anyone representing the claimant. Be sure to note if there has been a change of address.
- 7. Paragraph 5 shall be completed to show the date it was verified that all monuments required by law were properly erected, all notices were posted, and that corners were appropriately designated for all claims listed.
- An exact legible reproduction or duplicate (other than microfilm or other electronic media) of this affidavit or another type of affidavit of assessment work that you file or will file in the county where each claim is located, must be filed with the BLM on or before December 30 of the calendar year in which the assessment year ends. For mill or tunnel sites, a separate notice of intent to hold must be filed with the BLM on or before December 30. Requirements for filing a notice of intent to hold can be found at 43 CFR 3835.33.
- A processing fee of \$10 for each claim listed must be remitted to the BLM along with this or any other affidavit of assessment work.

Form 3830-4 (January 2017)

UNI STATES DEPARTMENT OF THE INTERIOR BUREAU OF LAND MANAGEMENT

AFFIDAVIT OF ANNUAL ASSESSMENT WORK

FORM APPROVED OMB NO.: 1004-0114 Expires: January 31, 2020

WHEN RECORDED, MAIL DOCUMENT TO:	
NAME: MEL VROOMAN	
ADDRESS: PO BOX 898	
CITY, STATE, ZIP: CONGRESS AZ 85332	
	FOR COUNTY RECORDER'S USE
	No. of Claims 4
	x \$10/claim
	Total due BLM \$ 40
TO ALL WHOM IT MAY CONCERN:	
1. The undersigned certifies that at least \$100 per improvements, or equivalent value added, as the annu September 1, 2018 for the following contiguous under yavapal for the State of ARIZONA	18 assessment work for the assessment year anding

BLM Serial No.	Name of Claim	Tp Exa	Rg mple: 13	Sec N 5E 14 N	Mer MDM	County Recordation Book and Page No.	Co. Recording Date
358838	DEVILS NEST AU10	10N	4W	30/31	GSRM	B 4108 P 100	1/5/2004
358839	DEVILS NEST AU 11	10N	4W	31	GSRM	B 1108 P 95	1/5/2004
403516	THATS NICE	9N	4W	5	GSRM	B 4766 P 491	9/24/2010
426135	END RUN	10N	5W	36	GSRM	B 4996 P 757	12/12/2013
						P 20	2
						0 0	
			,			ENIX.	RECE 7 ST
				2		A.R. A	AM
						N	
Continued						0.1A	G .

(Continued on page 2)

2. Type of labor and improvements (specify what was done and give the total value for that labor and improvement to show at least \$100 for each claim). If a geological, geochemical, or geophysical survey was and report, and indicate it was filed with the County Recorder:

Description of Work Performed CLAIM IMPROVEMENTS, LABOR, ACCESS	Value of Work Performed	Date Work Was Performed	
TO VEINENTS, LABOR, ACCESS	\$900	3/23 - 28, 201	

3. Name and mailing address of each person who performed the labor and improvements:

	Name (please print) MELBURN VROOMAN	Current Mailing Address (please print) PO BOX 898 CONGRESS, AZ 85332
	TODD VROOMAN	100 MILL 07 100 CONGRESS, AZ 85332
		103 MILL ST, GOUVERNEUR, NY 13642
1	Name and mailing address of each per minerals contained therein. Be sure to	rson who holds and claims the subject mining claim(s) for the valoring indicate if there is a change of address:
I	Name (please print) MELBURN VROOMAN	Current Mailing Address (please print)
		POB 898, CONGRESS, AZ 85332
		× w s
	1	D 27
		R D C
		S & 3

markings sufficient to appropriately designate the corner of the claim to which it pertains and the name of the claim(s).
I hereby certify under penalty of perjury under the laws of the State of ARIZONA that the foregoing statements are true and correct:
(Signature of person responsible for above statement) Date: 6/16/18
Title 18 U.S.C. 1001 and 43 U.S.C. 1212 make it a crime for any person knowingly and willfully to make to any department or agency of the United States any false, fictitious or fraudulent statements or representations as to any matter within its jurisdiction.
Notary Block
SUBSCRIBED AND SWORN TO before me, this
By: (Signature of Affiant)
Title: Notary Public Crystal Santiago
My Commission Expires: 15, 2020 Notary Public Marlcopa County, Arizona My Comm. Expires 02-15-2020
INSTRUCTIONS
1. This is an optional form that may be used to satisfy the requirements for the Bureau of Land Management (BLM)

- 1. This is an optional form that may be used to satisfy the requirements for the Bureau of Land Management (BLM) under the provisions of 43 U.S.C. §1744 and 30 U.S.C. §28-28d and the regulations thereunder (43 CFR part 3835). Since local and State laws may vary, you should contact your local and State agencies where the claims are located to ensure all applicable laws and requirements are satisfied.
- 2. The claimant(s) must fill in the date in paragraph 1 for the applicable assessment year and the county and state where the claims are located.
- 3. All claim names, BLM serial numbers, legal descriptions, and original county recording information must be listed for the claims pertaining to this assessment notice.
- 4. The claimant(s) must complete paragraph 2 listing all labor or improvements which was performed on or did benefit the subject mining claims. The value and date of the labor or improvements must also be listed. The total amount of labor or improvements can be listed, but the total expenditure must equal at least \$100 for each claim.
- 5. The names and current mailing addresses of the person(s) performing the labor shall be listed in paragraph 3.
- 6. The name and current mailing address of each owner (claimant) of the claims shall be listed in paragraph 4. The mailing address shall be the owner's address and not the address of an agent or anyone representing the claimant. Be sure to note if there has been a change of address.
- 7. Paragraph 5 shall be completed to show the date it was verified that all monuments required by law were properly erected, all notices were posted, and that corners were appropriately designated for all claims listed.
- 8. An exact legible reproduction or duplicate (other than microfilm or other electronic media) of this affidavit or another type of affidavit of assessment work that you file or will file in the county where each claim is located, must be filed with the BLM on or before December 30 of the calendar year in which the assessment year ends. For mill or tunnel sites, a separate notice of intent to hold must be filed with the BLM on or before December 30. Requirements for filing a notice of intent to hold can be found at 43 CFR 3835.33.
- 9. A processing fee of \$10 for each claim listed must be remitted to the BLM along with this or any other affidavit of assessment work.

Form 3830-4 (January 2017)

UNITED STATES DEPARTMENT OF THE INTERIOR BUREAU OF LAND MANAGEMENT

AFFIDAVIT OF ANNUAL ASSESSMENT WORK

FORM APPROVED OMB NO.: 1004-0114 Expires: January 31, 2020

WHEN RECOR	RDED, MAIL DOCUMENT	TO:					
NAME: MELE	BURN N VROOMAN						
ADDRESS: PO BOX 898							
CITY, STATE, Z							
				FOR COUNTY RECORDER'S USE			
						No. of Claims 2	
						x \$10/claim	
1. The unders	igned certifies that at leasts, or equivalent value add for the following, in the State	ied, as th	ie annua uous uni	SCCAC	ement w	ouls for the same	nt, labor and
BLM Serial No.	Name of Claim	Tp Exai	Rg mple: 13N	Sec Mer 3N 5E 14 MDM		County Recordation Book and Page No.	Co. Recording
441239	AU Flats	10N	4W	31	GSR	2017-0004371	1/26/17
441240	Rich Hill Lookout	10N	4W	30	GSR	2017-0004370	1/26/17
				- X Y			
						(3
							NR
							RECENTED STATE

2. Type of labor and improvements (specify what was done and give the total value for that labor and improvement to show at least \$100 for each claim). If a geological, geochemical, or geophysical survey was performed, as per 30 U.S.C. 28-1, reference the title of the report of survey, give cost and date of the survey and report, and indicate it was filed with the County Recorder:

Description of Work Performed	Value of Work Performed	Date Work Was Performed
CLAIM IMPROVENTS, LABOR, ACCESS	\$500	5/20-28, 2018
	,	

3. Name and mailing address of each person who performed the labor and improvements:

Melburn Vrooman	Current Mailing Address (please print) PO 898 Congress, Az 85332
Kenneth G. Wagner	3460 W. Redrock Rd, Kirkland, Az 86332
Name and mailing address of ea minerals contained therein. Be	ach person who holds and claims the subject mining claim(s) for the valuabe sure to indicate if there is a change of address:
Name (please print)	Current Mailing Address (please print)
Melburn Vrooman	PO 898 Congress, Az 85332
Kenneth G. Wagner	3460 W. Redrock Rd, Kirkland, Az 86332
	A TIC

5. The undersigned testifies that on the date of 5/22 , 20 18 all monuments required by law were erected upon the subject claim(s), and all notices required by law were posted on the subject claim(s) or copies thereof were in place, and at said date, each corner monument bore or contained

markings sufficient to appropriately designate the corner of the claim to which it pertains and the name of the claim(s).
I hereby certify under penalty of perjury under the laws of the State of ARIZONA that the foregoing statements are true and correct:
(Signature of person responsible for above statement) Date: 6/16/18
Title 18 U.S.C. 1001 and 43 U.S.C. 1212 make it a crime for any person knowingly and willfully to make to any department or agency of the United States any false, fictitious or fraudulent statements or representations as to any matter within its jurisdiction.
Notary Block
SUBSCRIBED AND SWORN TO before me, this
By: (Signature of Affiant)
Title:
My Commission Expires: FYB 15 2020 My Comm. Expires 02-15-2020
INSTRUCTIONS
1. This is an optional form that may be used to satisfy the requirements for the Bureau of Land Management (BLM) under the provisions of 43 U.S.C. §1744 and 30 U.S.C. §28-28d and the regulations thereunder (43 CFR part

- 3835). Since local and State laws may vary, you should contact your local and State agencies where the claims are located to ensure all applicable laws and requirements are satisfied. 2. The claimant(s) must fill in the date in paragraph 1 for the applicable assessment year and the county and state
- where the claims are located. 3. All claim names, BLM serial numbers, legal descriptions, and original county recording information must be
- listed for the claims pertaining to this assessment notice.
- The claimant(s) must complete paragraph 2 listing all labor or improvements which was performed on or did benefit the subject mining claims. The value and date of the labor or improvements must also be listed. The total amount of labor or improvements can be listed, but the total expenditure must equal at least \$100 for each claim.
- The names and current mailing addresses of the person(s) performing the labor shall be listed in paragraph 3.
- The name and current mailing address of each owner (claimant) of the claims shall be listed in paragraph 4. The mailing address shall be the owner's address and not the address of an agent or anyone representing the claimant. Be sure to note if there has been a change of address.
- 7. Paragraph 5 shall be completed to show the date it was verified that all monuments required by law were properly erected, all notices were posted, and that corners were appropriately designated for all claims listed.
- An exact legible reproduction or duplicate (other than microfilm or other electronic media) of this affidavit or another type of affidavit of assessment work that you file or will file in the county where each clasm is located, must be filed with the BLM on or before December 30 of the calendar year in which the assessment year ends. For mill or tunnel sites, a separate notice of intent to hold must be filed with the BLM on or before December 30. Requirements for filing a notice of intent to hold can be found at 43 CFR 3835.33.
- A processing fee of \$10 for each claim listed must be remitted to the BLM along with this or any other affidavit of assessment work.

Form 3830-4 (January 2017)

UNIT TATES DEPARTMENT OF THE INTERIOR BUREAU OF LAND MANAGEMENT

FORM APPROVED OMB NO.: 1004-0114 Expires: January 31, 2020

AFFIDAVIT OF ANNUAL ASSESSMENT WORK

WHEN RECORD	ED, MAIL DOCUMENT	TO:			
NAME: ROBER	RT PRITTY				
ADDRESS: POB	814				
CITY, STATE, ZIP:	CONGRESS, AZ 85	332			
			FOR CO	OUNTY RECORDER'S USE	
				No. of Claims 3	_
				x \$10/claim	
TO ALL WHOM I	T MAY CONCERN:			Total due BLM \$ 30	
improvements,	or equivalent value ad	ded, as the annual ng contiguous unp	assessment w	nded for development, labor a fork for the assessment year end g claim(s), located in the County	:
BLM Serial No.	Name of Claim	Tp Rg Example: 13N	Sec Mer	County Recordation Co. Record	ing

BLM Serial No.	Name of Claim	Tp Exa	Rg mple: 13N	Sec V 5E 14 I	Mer MDM	County Recordation Book and Page No.	Co. Recording Date
414684	DEVAULT PLACERS	10N	4W	18	GSR	B 4870 P 934	3/29/12
414685	FLETCHERS GOLD	10N	4W	18	GSR	B 4870 P 932	03/29/12
403518	THATS NICE #2	10N	4W	30	GSR	B 4766 P 492	9/24/10
						₽ ≈	
						30 HG	<u> </u>
						JUL 3 I	RECEI
				2		ARIZ	VED OF
							<u> </u>
						C.	111

2. Type of labor and improvements (specify what was done and give the total value for that labor and improvement to show at least \$100 for each claim). If a geological, geochemical, or geophysical survey was performed, as per 30 U.S.C. 28-1, reference the title of the report of survey, give cost and date of the survey and report, and indicate it was filed with the County Recorder:

Description of Work Performed	Value of Work Performed	Date Work Was Performed
Claim Improvements, road repairs, clean up, labor,	\$450	9/25/17, 4/22/18
·		

Name (please print) ROBERT PRITTY	Current Mailing Address (p PO BOX 814, CONGRE	lease print) SS, AZ 85332	
Name and mailing address of each	person who holds and claims the sub	oject mining claim((s) for the v
innerals contained therein. Be su	ite to indicate if there is a change of ac	auress.	
Name (please print)			
minerals contained therein. Be su Name (please print) ROBERT PRITTY	Current Mailing Address (pl	lease print)	
Name (please print)	Current Mailing Address (pl	lease print)	
Name (please print)	Current Mailing Address (pl	lease print)	
Name (please print)	Current Mailing Address (pl	lease print) 85332	20
Name (please print)	Current Mailing Address (pl	lease print) 85332	20.8
Name (please print)	Current Mailing Address (pl	lease print) 85332	
Name (please print)	Current Mailing Address (pl	lease print) 85332	
Name (please print)	Current Mailing Address (pl	lease print) 85332	
Name (please print)	Current Mailing Address (pl	lease print) 85332	
Name (please print)	Current Mailing Address (pl	lease print) 85332	8 JUL 3 I

markings sufficient to appropriately designate the corner of the claim to which it pertains and the name of the claim(s). I hereby certify under penalty of perjury under the laws of the State of ARIZONA that the foregoing statements are true and correct: Date: 7/30/2018 (Signature of person responsible for above statement) Title 18 U.S.C. 1001 and 43 U.S.C. 1212 make it a crime for any person knowingly and willfully to make to any department or agency of the United States any false, fictitious or fraudulent statements or representations as to any matter within its jurisdiction. Notary Block SUBSCRIBED AND SWORN TO before me, this day of (Signature of Affiant) My Commission Expires: . January 15, 2020 INSTRUCTIONS 1. This is an optional form that may be used to satisfy the requirements for the Bureau of Land Management (BLM) under the provisions of 43 U.S.C. §1744 and 30 U.S.C. §28-28d and the regulations thereunder (43 CFR part 3835). Since local and State laws may vary, you should contact your local and State agencies where the claims are located to ensure all applicable laws and requirements are satisfied. 2. The claimant(s) must fill in the date in paragraph 1 for the applicable assessment year and the county and state where the claims are located. 3. All claim names, BLM serial numbers, legal descriptions, and original county recording information must be listed for the claims pertaining to this assessment notice. The claimant(s) must complete paragraph 2 listing all labor or improvements which was performed on or did benefit the subject mining claims. The value and date of the labor or improvements must also be listed. The total amount of labor or improvements can be listed, but the total expenditure must equal at least \$100 for each claim. The names and current mailing addresses of the person(s) performing the labor shall be listed in paragraph 3. The name and current mailing address of each owner (claimant) of the claims shall be listed in paragraph 4. The mailing address shall be the owner's address and not the address of an agent or anyone representing the claimant. Be sure to note if there has been a change of address. 7. Paragraph 5 shall be completed to show the date it was verified that all monuments required by law were properly erected, all notices were posted, and that corners were appropriately designated for all claims listers An exact legible reproduction or duplicate (other than microfilm or other electronic media) of this affidavit or another type of affidavit of assessment work that you file or will file in the county where each claim is located, must be filed with the BLM on or before December 30 of the calendar year in which the assessment year ends. For mill or tunnel sites, a separate notice of intent to hold must be filed with the BLM on or before December 30. Requirements for filing a notice of intent to hold can be found at 43 CFR 3835.33. A processing fee of \$10 for each claim listed must be remitted to the BLM along with this or any other affidavit of assessment work.

(Form 3830-4, page 3)

(Continued on page 4)

United States Department of the Interior Bureau of Land Management

Receipt

DIV OF LANDS, MINRLS & ENERGY ONE N CENTRAL AVE PHOENIX, AZ 85004 -4427 Phone: 602-417-9200

No:

4223119

Transaction #: 4338340

Date of Transaction: 07/31/2018

CUSTOMER:

PATRICIA STEINMETZ

3115 N FAIRVIEW AVE UNIT 68 TUCSON,AZ 85705-3734 US

LINE #	QTY	DESCRIPTION	REMARKS	UNIT PRICE	TOTAL
1	1.00		POL2018/25 WAV	- n/a -	250.00
	TO THE TOTAL PROPERTY OF THE PARTY OF THE PA		TOTAL		\$250.00

	PAYMENT INFORMATION							
NOTE: Ite	NOTE: Items will appear on credit card statement as "Bureau of Land Mgmt CO".							
1	AMOUNT:	250.00	POSTMARKED:	N/A				
	TYPE:	CREDIT CARD	RECEIVED:	07/31/2018				
		STEINMETZ, PATRICIA 3115 N FAIRVIEW AVE UNIT 68 TUCSON AZ 85705-3734 US						
	CARD NO:	XXXXXXXXXXXX6634	AUTH CODE:	143966				
	NAME ON CARD: PATRICIA M STEINMETZ							
	SIGNATURE:							

REMARKS	

This receipt was generated by the automated BLM Collections and Billing System and is a paper representation of a portion of the official electronic record contained therein.

Form 3830-2 (January 2017)

UNITED STATES DEPARTMENT OF THE INTERIOR BUREAU OF LAND MANAGEMENT



KMC414683

FORM APPROVED OMB NO. 1004-0114 Expires: January 31, 2020

SEE INSTRUCTIONS ON PAGE 2

- This small miner waiver is filed for the assessment year beginning on September 1, 2018 and ending on September 1, 2019
- The undersigned and all related parties owned ten or fewer mining claims, mill, or tunnel sites located and maintained on Federal lands in the United States of America on September 1, 2018
- The undersigned have performed the assessment work required by law for each mining claim listed prior to filing this waiver and understand that by filing this form, the undersigned must file an affidavit of assessment work with the Bureau of Land Management (BLM) by the December 30th following the filing of this waiver.
- The undersigned understand that if the assessment work obligation has not yet come due under 30 U.S.C. 28 (for those claims in their first assessment year only), a notice of intent to hold reciting this condition must be recorded by the December 30th following the filing of this waiver.
- The undersigned understand that mill and tunnel sites may also be listed on this waiver and be waived from payment of the maintenance fee, and that a notice of intent to hold for these sites is required to be filed with the BLM by the December 30th following the filing of this waiver.
- The undersigned understand and acknowledge that pursuant to 43 U.S.C. 1212 and 18 U.S.C. 1001, the filing or recording of a false, fictitious, or fraudulent document with the BLM may result in a fine of up to \$250,000, a prison term not to exceed five years, or both,
- The mining claims, mill or tunnel sites for which this waiver from payment of the maintenance fees is requested are:

CLAIM OR SITE NAME		BLM RECORDATION SERIAL NUMBER			
1. BADGER		AMC 412210			
2. OH MY GOLD		AMC 414687			
3. RED FLATS TOP		AMC 414688			
4. THE RUSTY PICK		AMC 414690			
5. UPPER ANTELOPE EAST		AMC 414691			
6. UPPER ANTELOPE WEST	AMC 414692	70 ~	ω ,		
7. ROCKY GULCH	AMC 414689				
8.			TT 39-	720	
9.			× 1	35	
10.		,	A		
The owner(s) (claimants) of the above mining claims and sites are:	Q _A	1	ZON		
EDWARD C HUSTING	X	histor	~	ń	
(Owner's Name - Please Print)		(Owner	's Signature)		
11805 AVENIDA SIVRITA	SAN DIEGO		CA	92818	
(Owner's Mailing Address)	(C	City)	(State)	(Zip Code)	
KATHLEEN A HUSTING	X Kathee	Q. Hust	ine		
(Owner's Name - Please Print)	(Owner's Signature)				
11805 AVENIDA SIVRITA	SAN DIEGO		CA	92818	
(Owner's Mailing Address)	(C	City)	(State)	(Zip Code)	
(Owner's Name - Please Print)	***************************************	(Owner	's Signature)		
(Owner's Mailing Address)	(C	(City) (State)		(Zip Code)	
(Owner's Name - Please Print)		AC483	's Signature)	****	
(Owner's Mailing Address)	(C	ENTERED'S	EP 0 4 2018 (State)	(Zip Code)	
(Continued on page 2)		110			



412210

FAREAED RESIDENCES

18 WIG -P D St 34

他



Edward Husting 11805 Avenida Sivrita San Diego, CA 92128-4530







U.S. POSTAGE SAN DIEGO, CA

UNITED STATES

DERT. OF THE INTERIOR

BUREAU OF LAND MANAGMENT

ARIZONA STATE OFFICE

ARIZONA STATE OFFICE ZZONA STATE OFFICE ZZONA STATE OFFICE ZZONA STATE OFFICE ZZONA SUITE 8000 PHOENIX, AZ 85004-4427

85004-442700

Form 3830-2 (January 2017)

UNITED STATES DEPARTMENT OF THE INTERIOR BUREAU OF LAND MANAGEMENT



FORM APPROVED OMB NO. 1004-0114 Expires: January 31, 2020

MAINTENANCE FEE WAIVER CERTIFICATION

SEE INSTRUCTIONS ON PAGE 2

- This small miner waiver is filed for the assessment year beginning on September 1, 2017 and ending on September 1, 2018.

 The undersigned and all related parties owned ten or fewer mining claims, mill, or tunnel sites located and maintained on Federal lands in the United States of America on September 1, 2017
- The undersigned have performed the assessment work required by law for each mining claim listed prior to filing this waiver and understand that by filing this form, the undersigned must file an affidavit of assessment work with the Bureau of Land Management (BLM) by the December 30th following the filing of this waiver.
- 4. The undersigned understand that if the assessment work obligation has not yet come due under 30 U.S.C. 28 (for those claims in their first assessment year only). a notice of intent to hold reciting this condition must be recorded by the December 30th following the filing of this waiver.
- The undersigned understand that mill and tunnel sites may also be listed on this waiver and be waived from payment of the maintenance fee, and that a notice of intent to hold for these sites is required to be filed with the BLM by the December 30th following the filing of this waiver.
- The undersigned understand and acknowledge that pursuant to 43 U.S.C. 1212 and 18 U.S.C. 1001, the filing or recording of a false, fictitious, or fraudulent document with the BLM may result in a fine of up to \$250,000, a prison term not to exceed five years, or both.

7. The mining claims, mill or tunnel sites for which this waiver for					
CLAIM OR SITE NAME		/		DRDATION SERIA	L NUMBER
Badger		V	Amc	412210	ad .
Oh My Gold			Amc	414 687	7
Red Flats Top			Amc	414 688	
Rocky Gulch			Amc	414689	9
The Rusty Pick	,		Amc	414691	
	AST		Ame	41469	(
	Vest		Amc	41469	2 00
3.				7	3 7
).	And the second second			- A	
10.			/		E VR
The owner(s) (claimants) of the above mining claims and sites are:		1	//	- (5 E
		SIA	1=	A R	n H
EDWARD C. HUSTIN (Owner's Name - Please Print)	6	2//6	Justo	7 6 .	20
		. /.	(Owner	s Signatur o r	77
11805 AVENIDA SIVRI	TTA S	SAN DI	E60	CA.	92728
(Owner's Mailing Address)		(City)	(State)	(Zip Code)
KNTHI COLD WHETE	10	X +11	1 41	_	
KATHLEN A, HUSTIN (Owner's Name - Please Print)	16	Kathleon SAN DI	G. Cu.	's Signature)	
11805 AVENIDA SIVR	TTA	SANAT	=	CA	97175
(Owner's Mailing Address)		(City)	(State)	(Zip Code)
(Owner's Name - Please Print)			(Owner)	's Signature)	
(Owner's Mailing Address)		(City)	(State)	(Zip Code)
(Owner's Name - Please Print)			(Owner)	s Signature)	
(Owner's Mailing Address)	A	(City)	(State)	(Zip Code)
Continued on page 2)	BUTE	FEF			
	SEP 1	3 2017			
	14				
	RV. MY				

When Recorded Return Document to: Mel Vrooman Po Box 398
Congress Az
85332
☐ Check here is this is a change of address.
Telephone: 480 - 399 - 5805
E-mail address: VRO 78 @ yahoo.com

412210

AFFIDAVIT OF PERFORMANCE OF ANNUAL WORK		7	201		
1. State of Arizona, County of Yavapa; ss: 2. I (Name) Melburn N Vrooman 3. Reside at (Address) Po Box 898	BLM Date Stamp	OENIX, ARIZON	17 AUG 31, A 10:	RECEIVED	
City Congress County Yavapai		D	р h	G E	
State AZZip 85332 being duly sworn, depose and say that I am eighteen years of age, and that all of the facts set forth in this affidavit, subjut S.C. 1001 partialized to the filing of false, figitious, or fraudulent statement.	ject to the pr	ovisions a	nd pen	alties of 18	

U.S.C. 1001 pertaining to the filing of false, fictitious, or fraudulent statements with the United States, are true and correct according to the best of my knowledge, information and belief.

4. Owner's name and address (If not shown in Items 1-3 above). Edward C Husting, KAth Leen A Husting

11805 Avenida Sivrita, San Diego, CA, 92818

5. That I am personally acquainted with the mining claim(s). The work and improvements were made by and at the expense of the owner(s) of said claim(s). Said contiguous group of claims, listed on this document, are situated in the

Weaver (optional) Mining District; Yavapai County, Arizona.

Line No.	AMC NUMBER	CLAIM/SITE NAME	COUNTY RECORDER DATA (If available)	TWP	RNG	SEC
1	412210	Badger	B 4835 P 200	131	IW	21
2	414 687	OH MY GOLD	B 4870 P 928	1014	HW	18
3	414688	Red Flatstop	B 4870 P 924	ION	4 W	18
4	414690	The Rusty Pick	B 4870 P 926	ION	46	18
5	414691	upper Antelope East	B 4870 P 929	NOI	4W	17
6	414692	upper Anlelope west	B 4870 P 930	101	400	17

Two Sided Document.

Form: MCF108 Revised July 2014



BLM Date Stamp	PHOENIX, ARIZONA	2017 AUG 31 A 10: 4	N M A 7 STATE OFF
	<u> </u>	ا ک	m

7	414689	Rocky Gulch	B4870 P927	ION	4w 18
8					
9					
10					

6. That between the dates starting at 12 o'clock noon on September 1, 20 16 and ending at 12 o'clock noon on September 1, 20 17 at least \$ 950 dollars worth of work and improvements were done and performed upon said claim(s) or upon one or more of a contiguous group of claims for the benefit of all, wholly or partly outside of a contiguous group of claims for the benefit of all, not including the location work.

7. That the following persons were employed to perform the work and improvements described herein:					
Melburn N. Vrooman, Tob	y Walker, I	odd Vrooman			
8. That the work and improvements performed were:					
9. Dated: 8/31/3017 Signature: Melbw	m N Vioon	man			
SUBSCRIBED AND SWORN TO before me, a Notary R	Public, this 31st	_ day of August 2017			
By: Melbour U Uraman		Terri Gasparini Notary Public			
Notary Public Star Star Surve	· · · · · · · · · · · · · · · · · · ·	Maricopa County, Arizona My Comm. Expires 01-09-19			
My Commission Expires 01/09/2019		My Comm. Expires of			
	No. of Claims:	$7 \times 10 = 70.00$			
Bureau of Land Management Arizona State Office Check No.: Cash Init.					
www.blm.gov/az Receipt No.: 3967298					
For BLM Use Only					

Form: MCF108 Revised July 2014 Page 2 of 2

United States Department of the Interior Bureau of Land Management

Receipt

DIV OF LANDS, MINRLS & ENERGY ONE N CENTRAL AVE PHOENIX, AZ 85004 -4427

No:

3967298

Phone: 602-417-9200

Transaction #: 4077190 Date of Transaction: 08/31/2017

CUSTOMER:

EDWARD HUSTING 11805 AVENIDA SIRITA SAN DIEGO,CA 92818 US

LINE #	QTY	DESCRIPTION	REMARKS	UNIT PRICE	TOTAL
1	1.00	LOCATABLE MINERALS / MINING CLAIMS- NOT NEW-UNADJUD,ONE AUTH NO. ONLY / MINING CLAIM MONEY RECEIVED CASES: AMC412210/\$70.00	2017 POL - 7	- n/a -	70.00
			TOTA	AL:	\$70.00

		PAYMENT INFORMATION		
1	AMOUNT:	70.00	POSTMARKED:	N/A
	TYPE:	CASH	RECEIVED:	08/31/2017
	NAME:	HUSTING, EDWARD 11805 AVENIDA SIRITA SAN DIEGO CA 92818 US		

REMARKS

This receipt was generated by the automated BLM Collections and Billing System and is a paper representation of a portion of the official electronic record contained therein.

Form 3830-2 (October 2013)

UNITED STATES DEPARTMENT OF THE INTERIOR BUREAU OF LAND MANAGEMENT

MAINTENANCE FEE WAIVER CERTIFICATION

R 535

FORM APPROVED OMB NO. 1004-0114

OMB NO. 1004-0114 Expires: October 31, 2016

SEE INSTRUCTIONS ON PAGE 2

This small miner waiver is filed for the assessment year beginning on September 1, 2016 and ending on September 1, 2017

2. The undersigned and all related parties owned ten or fewer mining claims, mill, or tunnel sites located and maintained on Federal lands in the United States of America on September 1, 2016

The undersigned have performed the assessment work required by law for each mining claim listed prior to filing this waiver and understand that by filing this form,
the undersigned must file an affidavit of assessment work with the Bureau of Land Management (BLM) by the December 30th following the filing of this waiver.

4. The undersigned understand that if the assessment work obligation has not yet come due under 30 U.S.C. 28 (for those claims in their first assessment year only), a notice of intent to hold reciting this condition must be recorded by the December 30th following the filing of this waiver.

5. The undersigned understand that mill and tunnel sites may also be listed on this waiver and be waived from payment of the maintenance fee, and that a notice of intent to hold for these sites is required to be filed with the BLM by the December 30th following the filing of this waiver.

 The undersigned understand and acknowledge that pursuant to 43 U.S.C. 1212 and 18 U.S.C. 1001, the filing or recording of a false, fictitious, or fraudulent document with the BLM may result in a fine of up to \$250,000, a prison term not to exceed five years, or both.

7. The mining claims, mill or funnel sites for which this waiver from payment of the maintenance fees is requested are:

CLAIM OR SITE NAME	BLM RECO	RDATION SERIA	L NUMBER
1. Badger	Amc	412210	V
2. Oh My Gold	Amc	414687)
3. Red Flats TOP	Anc	414688	
4. Rocky Gulch Amc	414689 Amc	414689	
5. The Rusty Pick	Amc	414690	
6. Upper Antelope East	Anc	41469	
7. Upper Anlelope West	Anc	41469	2
8.			
9,			
10.			
The owner(s) (claimants) of the above mining claims and sites are:	XS Opysta	1	
(Owner's Name - Please Print)	Owners	Signature)	03010
(Owner's Mailing Address)	Jan Diego	(State)	92818 (Zip Code)
(Owner's Maning Address)	(City)	(State)	(Zip Code)
Kathleen A. Husting	X Rathleen a. The	dus	
(Owner's Name - Please Print)	(Owner's	Signature)	00000
11805 Avenida Sivrita	San Diego	CA	92818
(Owner's Mailing Address)	(City)	(State)	(Zip Code)
(Owner's Name - Please Print)	(Owner's	Signature)	
(Owner's Mailing Address)	(City)	(State)	(Zip Code)
(Owner's Name - Please Print)	IN30Hd (Owner's	Signature)	
(Owner's Mailing Address)	(City)	(State)	(Zip Code)
(Continued on page 2) 9E: II \(\forall \) [E	SOIA AIOS		

BLM AZ STATE OFFICE



NNV

When Recorded Return Document to: Mel Vrooman Po Box 898 Congress Az 85332 Check here is this is a change of address. Telephone: 480-399-5805 E-mail address: VRO 76 @ Yakoo Com		34470 34523 358834 403514 412210 414683 426134	2
		20	BL
AFFIDAVIT OF PERFORMANCE OF ANNUAL WORK		TOE A	M AZ
1. State of Arizona, County of Vauapai ss:	BLM	DENIX, ARIZONA	SEC
2. I (Name) Melburn N Yroman	Date	. AR	TATE OFFICE
3. Reside at (Address) Po Box 898	Stamp	A II: 3	OFF
Ghost town Road		A u	S E
City Congress County Yavapai			
State A2 Zip 85332 being duly sworn, depose and say that I am eighteen years of age, and that all of the facts set forth in this affidavit, sul U.S.C. 1001 pertaining to the filling of false, fictitious, or fraudulent statemed correct according to the best of my knowledge, information and belief. 4. Owner's name and address (If not shown in Items 1-3 above). Po Box 814 Congress Az 85332	oject to the provision	ons and pen	alties of 18
5. That I am personally acquainted with the mining claim(s). The work and	improvements we	re made by	and at the
expense of the owner(s) of said claim(s). Said contiguous group of claims, Weaver (optional) Mining District; Yavapa'	listed on this docu	ıment, are si /, Arizona.	tuated in the
Line NUMBER CLAIM/SITE NAME COUNTY RECORDS DATA (If available)	TWP	RNG	SEC
1 414684 De Vault Placers	lo N	4W	17
2 414685 Fletchers Gold	ION	4w	18
3 414686 Fletchers Gold Ext.	10 N	40	18
4 414693 VIVA Gold	10 N	4w	18
5 344 708 Cougar Run	ION	5W	35
6 345233 Likker Gitter	10 N	5W	35

Two Sided Document

Form: MCF108 Revised July 2014 Page 1 of 2

				BLM Date Stamp		PHOENIX, ARIZON	RECEIVED BLM AZ STATE OFFICEL
					·	<u> </u>	<u> </u>
7	403518	That's Nice #2	BK 4766	P.492	ION	4w	_5
8							
9							
10	• -	·					
upon s a cont 7. Tha 8. Tha	eaid claim(s) or iguous group of the following Claim It the work and the work and the Leste		not including the erform the work a Road were: Dave	location work	c. nents descri	bed herein:	carriy outside s
		6/6 Signature: Mold		211	day of M	ugust:	20.16
By: Notar	y Public Exponentiasion Exp	mita & P	No. of C			Jennifer L Photory Put Maricopa County by Comm. Expire	enta blic v. Arizona
Arizo	au of Land Ma na State Offic bim.gov/az		Check N	10.: <u>CG</u>	16479	37 27	W

Form: MCF108 Revised July 2014 Page 2 of 2

For BLM Use Only

WI	hen Re	ecorded Return	n Document to:				
	lephor	18:	is a change of address.				
	pribrother process, dynamic						
AF	FIDA	/IT OF PERF	ORMANCE OF ANNUAL W	ORK		200	
1.	State o	of Arizona, Co	unty of Yava pai	ss: BLM		HOENIX, ARIZONA	REC AZ S
			Lburn N VROOM			. AR	TATE
3.	Reside	at (Address)	Po Box 898			A II:	E OFFICE
			Shost town R	The state of the s		D W	HOE.
		-	County 4a			THE RESERVE OF THE PROPERTY OF	
U.	S.C, 10 rrect ac Owner	years of age, 001 pertaining ccording to the 's name and a	and that all of the facts set to to the filing of false, fictitious best of my knowledge, infol address (if not shown in Items	s 1-3 above). Edward C. 1	the provision the United	ons and pen d States, ar	alties of 18 s true and
-		1805 Ave	enida Sivrita, So	in Diego, CA, 928	218		<i>y</i>
CX	That I a	am personally of the owner(s	acquainted with the mining on the continuity of said claim(s). Said continuity	claim(s). The work and improv guous group of claims, listed o	emente wo	re made by iment, are s	and at the ituated in th
	Near	lex	(optional) Mining District;	Yavapai	County	, Arizona.	,
	Line No.	AMC NUMBER	CLAIM/SITE NAME	COUNTY RECORDER DATA (If available)	TWP	RNG	SEC
	1	412210	Badger	16-10-7-1-1	13N.	IW	21
	2	414687	OH My Gold	1 1.4 j. E.	ION	HW	18
	3	414688	Red Flats Top		lon	4W	18
	4	414690	The Rusty Pick		ION	4w	18
	5	414691	Upper Antelope Fast		ION	400	17
	6	414692	upper Antelope West		10 M	400	

Form: MCF108 Revised July 2014 Page 1 of 2

				BLM Date Stamp		HOFNIX. ARIZONA	RECEIVED M AZ STATE OFFIC
7	414689	Rocky Gulch			10 N	40	18
8			····				
9							
10				·			
To 3. That Cl.	by Walke the work and ean up	persons were employed to peer, Mel Urooman, improvements performed were Trash - Metal Rec	Todd VRO : Claim moval	onan			d work
	1 1	6 Signature: Mell		Viso	na_		
3y:	Public Exploration	enniger & F	san Sata	30,2	Mar	Jennifer L Pen Notary Publik ricopa County, A comm. Expires 1	rizona
Arizon	u of Land Mar a State Office Im.gov/az		Check No	ims: .: o.: (se Only	Init		

Form: MCF108 Revised July 2014 Page 2 of 2

2

This form is available from the Arizona Geological Survey and may be reproduced.

Wh	en Red	corded Return	Docall thit to:					
	1	icia Sto 0x 953	einmete					
2			Arizona					
	55 3	332						•
			s a change of address.					•
Tel	ephon:	e: <u>928-2</u>	231-6507 secting PATTY @ AOL	Com				
E-n	nail ad	dress: <u>Fros</u> [seering 14114E 1100	- C				
1.4.								
٠.								
AF	FIDAV	IT OF PERFO	RMANCE OF ANNUAL WO	RK		_	y a	<u> </u>
				en e		Č	AUG	A R
1. 8	State o	f Arizona, Cou	inty of <u>Yavapai</u>	\$9:	BLM Date	2	ξ G	ECE
			12 Steinmetz		Stamp		HANG 31 A II: 3	ATE
			PO BOX 953			1	170W	E OFFICE
ä	427	80 Alegr	ia Lone			5	ξ ü	ice Ce
Cit	y <u>('o</u>	ngress	County	Vapai				
Sta	teAZ	Zip <u>853</u>	being duly sworn, der	oose and say that I am	a citizen of	the Unit	ed States,	more than
. บ.ร	S.C. 10	01 pertaining	and that all of the facts set fo to the filing of false, fictitious	, or fraudulent stateme				
			best of my knowledge, infor ddress (If not shown in Items					· · · · · · · · · · · · · · · · · · ·
				e in the second				
	That t	om nomonally	acquainted with the mining o	doim/s). The work and	improveme	nte word	made by a	and at the
			of said claim(s). Said contig					
	We	aver	(optional) Mining District; _	Yavapai		County,	Arizona.	
	Line No.	AMC NUMBER	CLAIM/SITE NAME	COUNTY RECORDS	ER	TWP	RNG	SEC
	1	426139	Little Weaver			9N	5W	24
; !	21	426141	RedTwister		. /	N O	5W	25
	3	426142	Twisted Sister		/	0 2	5W	25
	4	426138	Indian Creek Non			102	5W	25
	5	426140	Red Metal			10 N	5W	25
	6	426134	East Twenty			9N	4W	18

(Two Sided Document)

Form: MCF108 Revised July 2014 Page 1 of 2

			BLM Date Stamp		PHOENIX, ARIZONA	RECEIVED RECEIVED	
7	·						
8							
9	t sy						
10				<u> </u>			
Patr	icia Steinm	etz, Pauloak	erform the work and improve es, John Barre ere: Claim Impr			Q Wo	- <u>r</u> k
n Date	ed:8/30/16	Signature: Africa	ia M. Stein.	metz			
SUBS	CRIBED AND SW	(7	otary Public, this30	day of	<u>\$</u> _20_	<i>ا</i> ا	-
		•			ARTHUR SA	MA	
		1-15-2020	VAPAT CECIMTY	N N	otary Public - State of MARICOPA COU My Commission E January 15, 20	MAIZONA MITY Wilne	·
Burea Arizor							7

Form: MCF108 Revised July 2014 Page 2 of 2

nen Rec	orded Return	Document to:					
Mel	VRooma	Δ					
Po	Box 898						
Con	gress AZ	PARTY CANADA CAN					
	<u>, 8</u>	5332					
Chec	k here is this i	s a change of address.					
		399-5805					
mail add	dress: VR	70 @ yahoo com					
FIDAV	IT OF PERFO	RMANCE OF ANNUAL WO	PK -				
IIDAV	II OI I LIXI O	MINIMOL OF AMIOAL WO				H /	BLM.
State o	f Arizona Cou	inhere Manage	00: 1	N	Ç	PHOENIX, ARIZONA	
		inty of Yavapai	T	BLM Date	:	AUG 31	ZE
I (Name	e) <u>Mel</u>	burn N VROOM		Stamp		<u>ب</u>	. ₹B
Reside	at (Address)	Po Box 898				AR .	
					A*	RIZON	EOFFICE
-	^		0				. E
ity	Congress	County Yav	apai	-	-		1 111
Owner's	am personally of the owner(s	to the filing of false, fictitious best of my knowledge, inforddress (If not shown in Items acquainted with the mining of of said claim(s). Said contig	mation and belief. 1-3 above). Same claim(s). The work and imguous group of claims, lis	provements ted on this c	were docume	made by ent, are s Arizona.	and at th
Libe	AMC	CLAIM/SITE NAME	COUNTY RECORDER	ארד	VP	BNG	SEC
Line No.	NUMBER	CLAIM/SITE NAME	DATA (If available)	IV	VP	RNG	SEC
	35883.8	Deuils Nest Au 10		TV 10		RNG 4w	SEC 30,31
No.	NUMBER		DATA (If available)	10,	N	·	30,31
No.	35883 <u>8</u>	Deuils Nest Auro	BK 4108 P.100	10,	N	4w	30,31
1 2	358838 358839	Devils Nest Auro Devils Nest Auro	BK 4108 P.100 BK 4108 P.95	10,	N	4w 4w	30,31

Two Sided Document

6

Form: MCF108 Revised July 2014 Page 1 of 2

That between the dates starting at 12 o'clock noon on September 1, 20 15 and ending at 12 o'clock noon on ptember 1, 20 16 at least \$ 750 dollars worth of work and improvements were done and perform said claim(s) or upon one or more of a contiguous group of claims for the benefit of all, wholly or partly outsing ontiguous group of claims for the benefit of all, not including the location work. That the following persons were employed to perform the work and improvements described herein: Mcl VRooman, Toby Walker, Todd VRooman That the work and improvements performed were: Claim Improvements, Road work	That between the dates starting at 12 o'clock noon on September 1, 20 15 and ending at 12 o'clock noon on ptember 1, 20 16 at least \$ 750 dollars worth of work and improvements were done and perform said claim(s) or upon one or more of a contiguous group of claims for the benefit of all, wholly or partly outsign ontiguous group of claims for the benefit of all, not including the location work. That the following persons were employed to perform the work and improvements described herein: Met Vrooman, Toby Walker, Todd Vrooman	That between the dates starting at 12 o'clock noon on September 1, 20 15 and ending at 12 o'clock noon on optember 1, 20 16 at least \$ 750 dollars worth of work and improvements were done and perform a said claim(s) or upon one or more of a contiguous group of claims for the benefit of all, wholly or partly outside ontiguous group of claims for the benefit of all, not including the location work. That the following persons were employed to perform the work and improvements described herein: Mel VRooman, Toby Walker, Tobd VRooman That the work and improvements performed were: Claim Improvements, Road work Metal Removal Dated: 8/30/2016 Signature: Melau Signature:									BLM Date Stamp		PHOENIX, ARIZON	2016 AUG 31 A	RECEIVED BLM AZ STATE OFF
That between the dates starting at 12 o'clock noon on September 1, 20 15 and ending at 12 o'clock noon on prember 1, 20 16 at least \$ 750 dollars worth of work and improvements were done and perform a said claim(s) or upon one or more of a contiguous group of claims for the benefit of all, wholly or partly outsigning on the benefit of all, not including the location work. That the following persons were employed to perform the work and improvements described herein: Mel VRooman, Toby Walker, Todd VRooman That the work and improvements performed were: Claim Improvements, Road work	That between the dates starting at 12 o'clock noon on September 1, 20 15 and ending at 12 o'clock noon on ptember 1, 20 16 at least \$ 750 dollars worth of work and improvements were done and perform a said claim(s) or upon one or more of a contiguous group of claims for the benefit of all, wholly or partly outside ontiguous group of claims for the benefit of all, not including the location work. That the following persons were employed to perform the work and improvements described herein: Mel VRooman, Toby Walker, Todd VRooman That the work and improvements performed were: Claim Improvements, Road work	That between the dates starting at 12 o'clock noon on September 1, 20 15 and ending at 12 o'clock noon on Ditember 1, 20 16 at least \$ 750 dollars worth of work and improvements were done and perform a said claim(s) or upon one or more of a contiguous group of claims for the benefit of all, wholly or partly outside ontiguous group of claims for the benefit of all, not including the location work. That the following persons were employed to perform the work and improvements described herein: Mel VRooman , Toby Walker, Todd VRooman That the work and improvements performed were: Claim Improvements, Road work Metal Removal Dated: 8/30/2016 Signature: Melbum Museuman						- ; ········· .	. Territoria				ZONA	=======================================	왕
That between the dates starting at 12 o'clock noon on September 1, 20 15 and ending at 12 o'clock noon on ptember 1, 20 16 at least \$ 750 dollars worth of work and improvements were done and perform a said claim(s) or upon one or more of a contiguous group of claims for the benefit of all, wholly or partly outsign on tiguous group of claims for the benefit of all, not including the location work. That the following persons were employed to perform the work and improvements described herein: Mel VRooman, Toby Walker, Todd VRooman That the work and improvements performed were: Claim Improvements, Road work	That between the dates starting at 12 o'clock noon on September 1, 20 15 and ending at 12 o'clock noon on prember 1, 20 16 at least \$ 750 dollars worth of work and improvements were done and perform an said claim(s) or upon one or more of a contiguous group of claims for the benefit of all, wholly or partly outside ontiguous group of claims for the benefit of all, not including the location work. That the following persons were employed to perform the work and improvements described herein: Mel VRooman, Toby Walker, Todd VRooman That the work and improvements performed were: Claim Improvements, Road work	That between the dates starting at 12 o'clock noon on September 1, 20 15 and ending at 12 o'clock noon on otember 1, 20 16 at least \$ 750 dollars worth of work and improvements were done and perform a said claim(s) or upon one or more of a contiguous group of claims for the benefit of all, wholly or partly outside ontiguous group of claims for the benefit of all, not including the location work. That the following persons were employed to perform the work and improvements described herein: Mel VRooman, Toby Walker, Told VRooman That the work and improvements performed were: Claim Improvements, Road work Metal Removal Dated: 8/30/2016 Signature: Melbum N Junna	,			.,) () () () () () () () () () (Mary Court		er e			
That between the dates starting at 12 o'clock noon on September 1, 20 15 and ending at 12 o'clock noon on ptember 1, 20 16 at least \$ 750 dollars worth of work and improvements were done and perform said claim(s) or upon one or more of a contiguous group of claims for the benefit of all, wholly or partly outsigned on tiguous group of claims for the benefit of all, not including the location work. That the following persons were employed to perform the work and improvements described herein: Mel Vroman, Toby Walker, Todd Vroman That the work and improvements performed were: Claim Improvements, Road work	That between the dates starting at 12 o'clock noon on September 1, 20 15 and ending at 12 o'clock noon on ptember 1, 20 16 at least \$ 750 dollars worth of work and improvements were done and perform said claim(s) or upon one or more of a contiguous group of claims for the benefit of all, wholly or partly outsing ontiguous group of claims for the benefit of all, not including the location work. That the following persons were employed to perform the work and improvements described herein: Mel Vrooman, Toby Walker, Todd Vrooman That the work and improvements performed were: Claim Improvements, Road was	That between the dates starting at 12 o'clock noon on September 1, 20 15 and ending at 12 o'clock noon on obtember 1, 20 16 at least \$ 750 dollars worth of work and improvements were done and perform a said claim(s) or upon one or more of a contiguous group of claims for the benefit of all, wholly or partly outside ontiguous group of claims for the benefit of all, not including the location work. That the following persons were employed to perform the work and improvements described herein: Mel VRooman, Toby Walker, Todd VRooman That the work and improvements performed were: Claim Improvements, Road work Metal Removal Dated: 8/30/2016 Signature: Mel Signa													
That between the dates starting at 12 o'clock noon on September 1, 20 15 and ending at 12 o'clock noon on obtember 1, 20 16 at least \$ 750 dollars worth of work and improvements were done and perform said claim(s) or upon one or more of a contiguous group of claims for the benefit of all, wholly or partly outsing ontiguous group of claims for the benefit of all, not including the location work. That the following persons were employed to perform the work and improvements described herein: Mel Vrooman, Toby Walker, Todd Vrooman That the work and improvements performed were: Claim Improvements, Road work	That between the dates starting at 12 o'clock noon on September 1, 20 15 and ending at 12 o'clock noon on obtember 1, 20 16 at least \$ 750 dollars worth of work and improvements were done and perform said claim(s) or upon one or more of a contiguous group of claims for the benefit of all, wholly or partly outside ontiguous group of claims for the benefit of all, not including the location work. That the following persons were employed to perform the work and improvements described herein: Mel Vrooman, Toby Walker, Todd Vrooman That the work and improvements performed were: Claim Improvements, Road work	That between the dates starting at 12 o'clock noon on September 1, 20 15 and ending at 12 o'clock noon on otember 1, 20 16 at least \$ 750 dollars worth of work and improvements were done and perform said claim(s) or upon one or more of a contiguous group of claims for the benefit of all, wholly or partly outside ontiguous group of claims for the benefit of all, not including the location work. That the following persons were employed to perform the work and improvements described herein: Mel VRooman, Toby Walker, Todd VRooman That the work and improvements performed were: Claim Improvements, Road work Metal Removal Dated: 8/30/2016 Signature: Melbum N Visoma													
That between the dates starting at 12 o'clock noon on September 1, 20 15 and ending at 12 o'clock noon on obtember 1, 20 16 at least \$ 750 dollars worth of work and improvements were done and perform said claim(s) or upon one or more of a contiguous group of claims for the benefit of all, wholly or partly outsing ontiguous group of claims for the benefit of all, not including the location work. That the following persons were employed to perform the work and improvements described herein: Mel Vrooman, Toby Walker, Todd Vrooman That the work and improvements performed were: Claim Improvements, Road work	That between the dates starting at 12 o'clock noon on September 1, 20 15 and ending at 12 o'clock noon on obtember 1, 20 16 at least \$ 750 dollars worth of work and improvements were done and perform said claim(s) or upon one or more of a contiguous group of claims for the benefit of all, wholly or partly outside ontiguous group of claims for the benefit of all, not including the location work. That the following persons were employed to perform the work and improvements described herein: Mel Vrooman, Toby Walker, Todd Vrooman That the work and improvements performed were: Claim Improvements, Road work	That between the dates starting at 12 o'clock noon on September 1, 20 15 and ending at 12 o'clock noon on otember 1, 20 16 at least \$ 750 dollars worth of work and improvements were done and perform said claim(s) or upon one or more of a contiguous group of claims for the benefit of all, wholly or partly outside ontiguous group of claims for the benefit of all, not including the location work. That the following persons were employed to perform the work and improvements described herein: Mel VRooman, Toby Walker, Todd VRooman That the work and improvements performed were: Claim Improvements, Road work Metal Removal Dated: 8/30/2016 Signature: Mel Signature:	n:												
	Metal Bemodel	Dated: 8/30/2016 Signature: Molbern N Vicomo	on s onti That	aid claim(guous gro the follow	(s) or upo oup of cla wing per	on one (aims for sons we	or more the ben re empl	of a conti efit of all, oyed to p	guous gro not include erform the	oup of clading the law work and	aims for the location wor nd improver	benefit of al k. nents descr	ll, wholly	or pa	rtly outsi
BSCRIBED AND SWORN TO before me, a Notary Public, this 30th day of August 20 16			on sonting	aid claim(guous grown) the follow the work the w	s) or upour of classics of the contract of the	on one on aims for sons we sons we so a large sons	re emplore the ben re emplored to by ents performers.	of a contine of a contine of a contine of all, oyed to pormed we comed we comed we comed with a contine of a	erform the ere:	bup of clading the let work and	aims for the location world improver VROOMS IMPS Usoms	benefit of alk. ments described.	ll, wholly	or pa	d war
BSCRIBED AND SWORN TO before me, a Notary Public, this 30th day of August 20 16 Pelburn M. Vooman Jennifer L. Penta Notary Public	melburn W. Vroman Jennifer L. Penta Notary Public	Jennifer L Penta Notary Public	on sontilities on the control of the	aid claim(guous grown) the follow the Work the work ad: 8/3 CRIBED	s) or upour of classics of the contract of the	on one on aims for sons we sons we so a large sons	re emplore the ben re emplored to by ents performers.	of a contine of a contine of a contine of all, oyed to pormed we comed we comed we comed with a contine of a	erform the ere:	bup of clading the let work and	aims for the location world improver VROOMS IMPS Usoms	benefit of alk. ments described.	ibed her	rein:	d wa
BSCRIBED AND SWORN TO before me, a Notary Public, this 30th day of August 20 16 The burn M. Voom an Jennifer L Penta Notary Public Maricopa County, Arizona My Comm. Expires 10-29-16	tary Public Jennifer L Penta Notary Public Maricopa County, Arizona My Comm. Expires 10-29-16	Jennifer L Penta Notary Public Maricopa County, Arizona My Comm. Expires 10-29-16	That That Date BSG	aid claim(guous grown) the follow the Work the work cribed: 8/3 CRIBED	s) or upoup of classics wing personal companies and impersonal companies and impersonal companies and companies an	Signatu	re emplore the ben re emplored to by ents performers.	of a contine of a contine of a contine of all, oyed to pormed we comed we comed we comed with a contine of a	erform the ere:	bup of clading the let work and	aims for the location world improver VROOMS IMPS Usoms	benefit of alk. hents described we ments. day of P	ibed her	ein:	Lucinta ilc Arizona
BSCRIBED AND SWORN TO before me, a Notary Public, this 30th day of August 20 16 The Course W. Voom an Jennifer L. Penta Notary Public Maricopa County, Arizona My Comm. Expires 10-29-16	The Journ M. Vooman Jennifer L Penta Notary Public Maricopa County, Arizona My Comm. Expires 10-29-18	Jennifer L Penta Notary Public Maricopa County, Arizona My Comm. Expires 10-29-18	on sonting that the the that the the that the the that the that the that the that the the that the that the the the that the the the the the the the the the th	aid claim(guous grown) the follow the work the w	s) or upour of classics of the contract of the	Signatu	re emplore the ben re emplored to by ents performers.	of a contine of a contine of a contine of all, oyed to pormed we comed we comed we comed with a contine of a	guous gronot include erform the e	lic, this	aims for the location world improver VROOMS	benefit of alk. nents described we ments day of P	Jenr No: Maricopa My Comm	Poc.	Lucinta ilc Arizona
BSCRIBED AND SWORN TO before me, a Notary Public, this	tary Public Commission Expires No. of Claims: x \$10 =	Tennifer L Penta Notary Public Commission Expires No. of Claims: x \$10 =	That That Date BSC tary Co	aid claim(guous grown) the following the work start wor	s) or upour of classics wing personal company and improvements of 2016 AND SW	Signatu	re emplore the ben re emplored to by ents performers.	of a contine of a contine of a contine of all, oyed to pormed we comed we comed we comed with a contine of a	guous gronot include erform the e	lic, this	aims for the location work work work with the location with the location work with the location with	day of A	Jenr No Maricopa My Comm	Poc.	Lucinta ilc Arizona
BSCRIBED AND SWORN TO before me, a Notary Public, this	tary Public Commission Expires No. of Claims: x \$10 = Check No.: Init. Receipt No.: Receipt No.:	Tennifer L Penta Notary Public Commission Expires No. of Claims: x \$10 = Check No.: Init. Receipt No.: Receipt No.:	That That Date JBSC Litary Co	aid claim(guous grown) the following the work sed: 8/3 CRIBED A Public mmission u of Lance a State (s) or upour of classic state of classic	Signatu	re emple cobyents perfere:	of a contine of a contine of a contine of all, oyed to pormed we comed we comed we comed with a contine of a	guous gronot include erform the e	loup of clading the let work at the work a	laims: location work VROOM	day of A	Jenr No Maricopa My Comm	Poc.	Lucinta ilc Arizona

Form: MCF108 Revised July 2014 Page 2 of 2

VVII	en re	corded Retur	n Document to:					
Tele			is a change of address.					
E-m	naii ad	idress:						
-		the Land						
AFI	FIDA	/IT OF PERF	ORMANCE OF ANNUAL W	ORK			10Hc	
			unty of Yava pair	ss:	BLM Date		HOENIX, ARIZONA	RECEIV
		_	DURN NYROOMAN		Stamp		AR	
3. F	Reside	at (Address)	Po Bax 898				A II: RIZON	90
		host town			•		A A	EOFFICE
City		Congress	County Vav	apai				
U.S con 4. C	nteen S.C. 10 rect a Owner	years or age, 101 pertaining coording to the 's name and a	being duly sworn, de and that all of the facts set for to the filling of false, fictitious best of my knowledge, inforddress (If not shown in Item	orth in this affidavit, subj s, or fraudulent statemer rmation and belief. is 1-3 above). <u>Rober</u>	ect to the ots with the	provision e United Hy	ns and pend States, are	alties of 18 e true and
	ongr	ess Az 8	5332 , Patricia S	ternmetz PaBox	753 Co	ogress	Az 853	32.
5. T	hat I	am personally	acquainted with the mining	claim(s). The work and ir	nnmvem	ante war	n mada kv	and at the
	Wea	ver	of said claim(s). Said conti (optional) Mining District;				ment, are s , Arizona.	ituated in th
	Line No.	AMC NUMBER	CLAIM/SITE NAME	COUNTY RECORDER DATA (If available)	₹.	TWP	RNG	SEC
	1	426136	First Forty	es (A) E e e e e e e e	e jili getijit	90	4W	18
	2	426137	Second Forty	ing ayan na marana n Na marana na marana		9N	4W	18
	3	414683	Cross Over			ON	4W	18
	4							
	5							
	6							

Form: MCF108 Revised July 2014 Page 1 of 2

					BLM Date Stamp		10 AUG 31 A II: 3	RECEIVED M AZ STATE OFFICE	
								FICE	
7			·						
8	:			•					
9									
10	er gjar jare			, i	1		agh sa in Tha		
3. Tha		ett , Paul Improvements per			Imp	erove m	ents,	Roadb	<u>Jork</u>
		SWORN TO before	/		3040	day of Av	awst 2	0/10	
3y: Notary	Public S		Vreon 2 Y	nan Ente		A STATE OF THE PARTY	Jennifer L Penta Notary Public copa County, As mm. Expires 10	tzona	
Arizon	u of Land Mar na State Office nim.gov/az			Check No	.: o.:	x \$: Init			

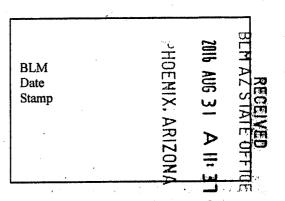
Form: MCF108 Revised July 2014 Page 2 of 2

This form is available from the Arizona Geological Survey and may be reproduced.

NOTICE OF INTENTION TO HOLD MINING CLAIMS/SITES When Recorded Return Document to: Mellourn N VRooman Po Box 898 Congress, Az 85332 Check here if this is a change of address. Telephone: 480 - 399 - 5805	BLM Date Stamp	PHOENIX, ARIZONA	2016 AUG 3 1 A 11: 37	RECEIVED BLM AZ STATE OFFICE
E-mail Address VRD 70 Q Yahoo Com				
I (We) intend to hold the claims(s) and/or site(s) listed below for the cale file a Notice of Intent to Hold in the county where the claim (s) is located Reason for filing a Notice of Intent to Hold instead of an assessment wo Maintenance fee was paid to maintain claim(s) during this assessment will or tunnel sites. Claim(s) was located during the current assessment year. BLM has deferred assessment work (attach copy of decision grantic deferment including date petition was filed.)	l. rk filing (check one nent year.):		

Line No.	AMC NUMBER	CLAIM/SITE NAME	COUNTY RECORDER DATA (If available)	TWP	RNG	SEC
1	437420	Au FLATS	2016-0014060	10 N	4w	31
2	437421	Rich Hill Lookon	1+ 2016-0014059	ION	4W	30
3						
4					-	
5						
6						
7						
8						
9			*			
10		*				

Form: MCF110 Revised Jan.2006 Page 1 of 2 NOTICE OF INTENTION TO HOLD MINING CLAIMS/SITES page 2



1. State of Arizona, County of Yavap	Dai
2.1 (Name) Melburn N Vroo	
3. Reside at (Address) Po Box 80	78
say that I am a citizen of the United States, mornotice, subject to the provisions and penalties of	State AZ Zip 85332 being duly sworn, depose and re than eighteen years of age, that all of the facts set forth in this of 18 U.S.C. 1001 pertaining to the filing of false, fictitious, or fraudulent correct according to the best of my knowledge, information and belief.
5. Dated: <u>8/16/16</u> Signature: <u>Me</u>	lburn N Vrooman
	No. of Claims: $\chi = \chi \times 10 = $
Bureau of Land Management	Check No: CAS Init. MC
Arizona State Office www.az.blm.gov	Receipt No.: 3647927
	For BLM Use Only

Form: MCF110 Revised Jan. 2006 Page 2 of 2 United States Department of the Interior Bureau of Land Management

Receipt

DIV OF LANDS, MINRLS & ENERGY ONE N CENTRAL AVE PHOENIX, AZ 85004 -4427 Phone: 602-417-9200

No:

3647927

Transaction #: 3751919

Date of Transaction: 08/31/2016

CUSTOMER:

MELBURN VROOMAN

PO BOX 898

CONGRESS, AZ 85332-0898 US

LINE #	QTY	DESCRIPTION	REMARKS	UNIT PRICE	TOTAL
1	1.00	HONLLY / MINING CI AIM MONEY RECEIVED I		- n/a -	290.00
			TOTA	AL:	\$290.00

	PAYMENT INFORMATION				
1	AMOUNT:	290.00	POSTMARKED:	N/A	
	TYPE:	CASH	RECEIVED:	08/31/2016	
		VROOMAN, MELBURN PO BOX 898 CONGRESS AZ 85332-0898 US			

	REMARKS	

This receipt was generated by the automated BLM Collections and Billing System and is a paper representation of a portion of the official electronic record contained therein.



Form 3830-2 (October 2013)

1.

UNITED STATES DEPARTMENT OF THE INTERIOR BUREAU OF LAND MANAGEMENT



FORM APPROVED OMB NO. 1004-0114 Expires: October 31, 2016

BLM RECORDATION SERIAL NUMBER

MAINTENANCE FEE WAIVER CERTIFICATION

SEE INSTRUCTIONS ON PAGE 2

This small miner waiver is filed for the assessment year beginning on September 1, 2015 and ending on September 1, 2016

The undersigned and all related parties owned ten or fewer mining claims, mill, or tunnel sites located and maintained on Federal lands in the United States of America on September 1, 2015.

3. The undersigned have performed the assessment work required by law for each mining claim listed prior to filing this waiver and understand that by filing this form, the undersigned must file an affidavit of assessment work with the Bureau of Land Management (BLM) by the December 30th following the filing of this waiver.

The undersigned understand that if the assessment work obligation has not yet come due under 30 U.S.C. 28 (for those claims in their first assessment year only), a notice of intent to hold reciting this condition must be recorded by the December 30th following the filing of this waiver.

The undersigned understand that mill and tunnel sites may also be listed on this waiver and be waived from payment of the maintenance fee, and that a notice of intent to hold for these sites is required to be filed with the BLM by the December 30th following the filing of this waiver.

The undersigned understand and acknowledge that pursuant to 43 U.S.C. 1212 and 18 U.S.C. 1001, the filing or recording of a false, fictitious, or fraudulent document with the BLM may result in a fine of up to \$250,000, a prison term not to exceed five years, or both

The mining claims, mill or tunnel sites for which this waiver from payment of the maintenance fees is requested are:

CLAIM OR SITE NAME

1. Badaar		- THIST SERVICE HOWIDER
s wager	AM	C 412210
2. OH My Gold 3. Pal Fluta	AMO	
Ned FLATS 16D	AMO	414688
nocky Guich	AMC	- 414689
The Rusty Pirk	AMC	. 414690
6. Upper Antelope East	AMO	414691
7. Upper Antelope West	AMO	414692
8.		4 11 416
9.		
10.		3
The owner(s) (claimants) of the above mining claims and sites are:		
	Melburn N V. Room	44
Edward C Husting	Melburn N Krames	Pop ment
(Owner's Name - Please Print)	(Owner's S	TICICIA I
11805 Avenida Sivrita	San Dieno	CA 92818
(Owner's Mailing Address)	(City)	(State) (Zip Code)
Vallet a valle	Melburn N VRA	, , , , , , , , , , , , , , , , , , , ,
Kathleen A. Husting	Melburn N Vra	oman Pop agent
(Owner's Name - Please Print)	(Owner's S	gnature) only
211119	San Diego	CA 92818
(Owner's Mailing Address)	(City)	(State)
		Z S NZ
(Owner's Name - Please Print)		× N NO
,	(Owner's Si	
(Owner's Mailing Address)	(Cir.)	T D MM
	(City)	(State) (Zip Code)
		> W C
(Owner's Name - Please Print)	(Owner's Sig	gnature)
(Owner's Mailing Address) 483	(0')	SATE AND
Continued on a 2	(City)	(State) (Zip Code)
Corrective Warves 247 SEP 0	2015	NW
of attached bate of		NUN 9/1/20
F-15 wonver filed 6-22-15		ffor

Firm 3830-2 (Chotober 2013)

UNITED STATES DEPARTMENT OF THE INTERIOR BUREAU OF LAND MANAGEMENT

MAINTENANCE FEE WAIVER CERTIFICATION

FORM APPROVED OMB NO."1004-0114 Expires: October 31, 2016

	SEE INSTRUCTIONS OF	N PAGE 2		11	
		and the state of t	And the second second second second	CONTRACTOR OF THE PROPERTY OF THE PARTY OF T	mentals paints their being before comes
Name and Address of	Protection of the State of the	The second secon	The second secon	AND DESCRIPTION OF THE PARTY OF	party and health of the second party of the second

This small miner waiver is filed for the assessment year beginning on September 1, 2015 and ending on September 1, 2016 The undersigned and all related parties owned ten or fewer mining claims, mill, or tunnel sites located and maintained on Federal lands in the United States of America on September 1, 2015.

The undersigned have performed the assessment work required by law for each mining claim listed prior to filing this waiver and understand that by filing this form, the undersigned must file an affidavit of assessment work with the Bureau of Land Management (BLM) by the December 30th following the filing of this waiver, the undersigned understand that if the assessment work obligation has not yet come due under 30 U.S.C. 28 (for those claims in their first assessment year only), a notice of intent to hold reciting this condition must be recorded by the December 30th following the filing of this waiver.

The undersigned understand that mill and tunnel sites may also be listed on this waiver and be waived from payment of the maintenance fee, and that a notice of intent to hold for these sites is required to be filed with the BLM by the December 30th following the filing of this waiver.

The understand and according that purposes to 43 U.S.C. 1212 and U.S.L.S.C. 1001, the filing or recording of a files. fortions or fraudulant

The undersigned understand and acknowledge that pursuant to 43 U.S.C. 1212 and 18 U.S.C. 1001, the filing or recording of a false, fictitious, or fraudulent document with the BLM may result in a fine of up to \$250,000, a prison term not to exceed five years, or both.

The mining claims, mill or tunnel sites for which this waiver from payment of the CLAIM OR SITE NAME		DATION SERIAL NUMBER
Badger	AM	
	Amo	11115
Red Flats TOP	AMC	
Red Filats Top	AMC	
nocky Quiek	AMO	
The Kusty Fick Wood Antelope East	Amo	1 1 2 1
	AMO	
Upper Antelope West		medbb_S_
	,	
·		
e owner(s) (claimants) of the above mining claims and sites are:		
	Melburn N V, Room	144
Edward C Husting	Welburn N Krooms	in YoH Agent
(Owner's Name - Please Print)	(Owner's	Signature) / Only
11805 Avenida Sivilta	San Diego	CA 92818
(Owner's Mailing Address)	(City)	(State) (Zip Code)
	Melburai N VR	agman.
Kathleen A. Husting	- Melbura N Ve	roman Pop agent
(Owner's Name - Please Print)	(Owner's	
11805 Avenida Sivrita	San Diego	CA 92818
(Owner's Maring Address)	(City)	(State) (Zip Code)
TAMARA ULICATUR	9/16/11/10	三 三 2名
EDWARD C. HUSTING	(Oxforts	Signature) N
(Owner's Name - Please Print)	SAN SIEGO	ECAT # 9212
11805 AVENTDA STVRITA	(Cirv)	(State) (Zip Code)
(Owner's Walling Address)		- S W
KATHLEEN A. HUSTING	Lattern a Thestire	9
(Owner's Name - Please Print)	(Univers	Signature)
11805 AVENIDA SIVRITA	SAN DIEGO	CA 9212
(Owner's Mailing Address)	(City)	(State) (Zip Code)
ontinued on page 2)		72 F
		AZ DEC ENI
		C SEC
This document cor	wests the	(1) 1 1 1 1 1 1 1 1 1
I'ms accument con	10013 1100	ARII
deficiencies of the	rects the waiver recid	
		OFFICE OFFICE O 2: 54
June 22, 2015.		Z
alune La		
aune 25	DSO CIDTI	SH SH

When Recorded Return Document to: Mc VRooman Po Box 914 Congress, AZ 85332 Check here is this is a change of address. Telephone: 480 - 399 - 5805 E-mail address:				71	16
AFFIDAVIT OF PERFORMANCE OF ANNUAL WORK				70 5	1-4
1. State of Arizona, County of Vavapai 2. I (Name) Melburk N VRooman 3. Reside at (Address) Po Box 814 City Congress County Yavapai State AZ Zip 85332 being duly sworn, depose and eighteen years of age, and that all of the facts set forth in this U.S.C. 1001 pertaining to the filing of false, fictitious, or fraudu correct according to the best of my knowledge, information and 4. Owner's name and address (If not shown in Items 1-3 above)	say that I am a cit affidavit, subject t	izen of the United vith the United	ns and pen States, are	more the alties of the true and	40
5. That I am personally acquainted with the mining claim(s). The	he work and impr	, , , , , , , , , , , , , , , , , , ,	9.	2818	
of said claim(s). Said contiguous grot	up of claims, listed	on this docu	ment, are s	ituated in	the
Weaver (optional) Mining District; yava	pai	County	, Arizona.		
Line No. CLAIM/SITE NAME COUNTY DATA (If	Y RECORDER available)	TWP	RNG	SEC	
1 412210 Badger B483	5 P. 900 B.4846 P.40	01 13N	IW	21	
2 414687 OHMY GOLD B.48	70 P.928	10 N	HW	18	
3 414688 Red Flats Top B. 48	370 P. 924	ION	HW	18	
4 414689 Rocky Gulch B 48	70 P. 927	ION	4W	18	7
5 414690 The Rusty Pick B 48"	70 P.926	10N	4w	18	
6 414691 upper antelope East B487	0 p.929	JON	4W	17	
			Form: MCl	F108	

Form: MCF108
Revised Jan. 2006
Page 1 of 2
JUN 2 4 2015

			BLM Date Stamp		HOENIX, ARIZONA	M AZ STATE OFFICE
7	414692	Upper Antelope West	B. 4870 P. 930			
8						
9						
10						
7. That Med. 8. That	the following p	mprovements performed were:	orm the work and improvement	ents describ	ed herein: _ Dave Pe	pin Id Work
	7 1	WORN TO before me, a Notan	v Public this 22	dough	And O	15
By:	Mel	burn N. Vno	man.	day of	Maria Urros Notary Public - A Mariospa Cou My Commission B Queber 31, 26	fizone ney implication in the second in the
Bureau Arizona www.az.	of Land Mana State Office .blm.gov	gement	No. of Claims: Check No.: Receipt No.: For BLM Use Only	Init		

Form: MCF108 Revised Jan. 2006 Page 2 of 2

1	When Recorded, mail to:
2	
3	
4	
5	
6	CDECTAL DIDAGE
7	SPECIAL DURABLE FINANCIAL POWER OF ATTORNEY
8	KNOW ALL MEN BY THESE PRESENTS:
9	
10	N N A
	That I, Kathleen A. Husting, the undersigned principal, whose address is
11	1/805 Aveniba Siveita SAN Diego CA 92/28 by this instrument, hereby constitute and appoint to the superior of
12	Melburn N. Vrooman, whose address is P.O.Box 814, 25545 South Ghost Town Road, Congress, Arizona
13	85332, as my Agent to act in my name, place, stead, and for my use and benefit, as if I were
14	personally present to transact such business and perform every act requisite and necessary to:
15	to:
16	 Locate, acquire, contract, manage, file and record mining claims on my behalf; and to
1,7	effect any or all of the above described transactions to any entities on such terms
18	and at prices my attorney may deem proper, and in my name to make, execute,
19	acknowledge and deliver any instrument necessary to effect such transactions; and to
20	ask for, demand, sue for collect recessary to effect such transactions; and to
21	ask for, demand, sue for, collect, recover and receive all monies which may become due
22	and owing to me by reason of such transaction;
23	S OC
24	specifically authorize my above named agent to:
25	1. Buy, sell, contract, receive, possess, transfer, lease,
26	Let, demise, remise, release, encumber, hypothecate, or mortgage,
27	whichever is applicable to accomplish the objectives heretofore described.
28	
29	 Sign, seal, deliver or otherwise execute and/or acknowledge
30	any and all instruments, papers, or documents requisite and necessary to
	accomplish the objectives heretofore described

2	
3	
4	
5	
6	
7	
8	
9	
10	
11	
12	
13	
14	
15	
16	
17	
18	
19	
20	
21	
22	
23	
24	
25	
26	
27	

23

24

25

26

27

28

29

30

1

KAH
I, MAThleen A, Husting, the principal, sign my name to this
KAH I, KAHleen A, Husting, the principal, sign my name to this power of attorney this 2012 KAH power of attorney this 2015 day of MARCA, 2011, and being
first duly sworn, do declare to the undersigned authority that I sign and
execute this instrument as my power of attorney, and that I sign it
willingly, or willingly direct another to sign for me, that I execute it
as my free and voluntary act for the purposes expressed in the power of
attorney and that I am eighteen years of age or older, of sound mind and
under no constraint or undue influences.

Heen a. Thesting Signature of

AFFIDAVIT OF WITNESS

JAMES 1, WASS the witness, sign my name to the foregoing power of attorney being first duly sworn and do declare to the undersigned authority that the principal signs and executes this instrument as his power of attorney and that he signs it willingly, or willingly directs another to sign for him, and that I in the presence and hearing of the principal, sign this power of attorney as witness to the principal's signing and that to the best of my knowledge , the principal is eighteen years of age or older, of sound mind and under no constraint PHOENIX, ARIZONA or undue influence.

2012 JUN 22 P 2: 52

BLM AZ STATE OFFICE

Signature of Witness

1	
2	
3	
4	ACKNOWLEDGMENT
5	
6	State of Q1. forn. q County of San Diego
7	County of S
8	Jan Elego
9	SUBSCRIBED, SWORN TO AND ACKNOWLEGE before me by Kathleen
10	the principal, and subscribed and sworn to before me by Janua Gotting Notwo Public, the witness, this 19 day of Mach, 2011. 2012
11	Notary Public, the witness, this (9 to the by KAH)
12	1 day of 1110ch, 2011. 2012
13	
14	Janus OSDI)
15	NOTARY PUBLIC
16	JANICE GRIFFING COMM. #1952528
17	Notary Public California SAN DIEGO COUNTY My Comm. Exp. OCT 14, 2016
18	
19	
20	AUG 27
21	1000
22	
23	DOFFICE 2: 20
24	
25	
26	
27	
28	PHOENIX, ARIZONA
29	2015 JUN 22 P 2: 52
30	

SECENTED STATE OFFICE

1	men Recorded, mail to:
2	
3	
4	
5	
6	CDECTAL DOWN
7	SPECIAL DURABLE FINANCIAL POWER OF ATTORNEY
8	KNOW ALL MEN BY THESE PRESENTS:
9	0 4 2
10	That I, EDWARD C. Husting, the undersigned principal, whose address is
11	Joseph Style 1 B
12	SANDIEGO, CA 901128 by this instrument, hereby constitute and appoint
13	Melburn N. Vrooman, whose address is P.O.Box 814, 25545 South Ghost Town Road, Congress, Arizona 85332, as my Agent to act in The Property of
14	85332, as my Agent to act in my name, place, stead, and for my use and benefit, as if I were personally present to transact such by
15	personally present to transact such business and perform every act requisite and necessary to:
16	1. Locate, acquire, contract
17	addite, contract, manage, file and record mining claims on my behalf; and to
18	effect any or all of the above described transactions to any entities on such terms
19	and at prices my attorney may deem proper, and in my name to make, execute,
20	acknowledge and deliver any instrument necessary to effect such transactions; and to
	ask for, demand, sue for, collect, recover and receive all monies which may become due
21	and owing to me by reason of such transaction;
22	S O'C
23	FURTHERMORE, I specifically authorize my above named agent to:
24	
25	1. Buy, sell, contract, receive, possess, transfer, lease,
26	Let, demise, remise, release, encumber, hypothecate, or mortgage,
27	whichever is applicable to accomplish the objectives heretofore described.
28	
29	Sign, seal, deliver or otherwise execute and/or acknowledge
30	any and all instruments, papers, or documents requisite and necessary to
	accomplish the objectives heretofore described

1				
2	GIVING AND GRANTING unto said Agent	t, full power and authority to transact		
3	any business, perform every act and thing whatsoever requisite and			
4	necessary to fully accomplish the intent and purposes of this Special			
5	Power of Attorney, and therefore, I hereby ratify and confirm every act			
6	that said Agent shall lawfully do or cause to be done by virtue of these			
7	presents.	22 cause to be done by virtue or these		
8				
9	The validity of this Special Power	of Attorney shall not be affected by		
10	any subsequent disability, incapacit			
11				
12	revoked or terminated by me in writi	continue in full force and effect during my lifetime, unless sooner revoked or terminated by me in and the		
13		cug.		
14	IN WITNESS WHEREOF, I (we) have here	Punto set my (our) hand(a) and and		
15	lost this got day of man he	Zorz 2W		
16		21/1		
17	James & was			
18	Signature of Witness	Signature of		
19				
20	101.567 CISENORD	11805 AVENIDASWELTA SANDIE		
21	Address of Witness	11805 AVENIDASIVELTA, SANDIES Address of Principal LA 92128		
22		53		
23	SAN DIEGO CA. 92126			
24	City/State/Zip	City/State/Zin		
25		-1-		
26				
27		IS AND		
28		MAZSTATE OFFICE OFFICE OFFICE AND 22 P 2: 5		
29		ARI:		
30		ECEIVED STATE OFFICE 22 P 2: 52		
		10E		

2	
3	ACKNOWLEDGMENT OF PRINCIPAL
4	
5	I, EDWARD C, HUSTING, the principal, sign my name to this
6	With power of attornough the 2 and 1
7	
8	first duly sworn, do declare to the undersigned authority that I sign and
9	execute this instrument as my power of attorney, and that I sign it
10	willingly, or willingly direct another to sign for me, that I execute it
	as my free and voluntary act for the purposes expressed in the power of
11	attorney and that I am eighteen years of age or older, of sound mind and
12	under no constraint or whoue influences.
13	
14	A Right
15	Signature of
16	
17	
18	AFFIDAVIT OF WITNESS
19	
20	1. James J. Wass
21	foregoing power of attorney being si
22	foregoing power of attorney being first duly sworn and do declare to the undersigned authority that the
23	undersigned authority that the principal signs and executes this
24	instrument as his power of attorney and that he signs it willingly, or willingly directs stated
25	willingly directs another to sign for him, and that I in the presence and
26	hearing of the principal, sign this power of attorney as witness to the
27	principal's signing and that to the best of my knowledge the principal
	is eighteen years of age or older, of sound mind and under no constraint
28	or undue influence.

106 569 James Uten

Signature of Witness

1	
2	
3	
4	ACKNOWLEDGMENT
5	
6	State of California County of San Die 90
. 7	County of San O
8	J.e.g.
9	SUBSCRIBED, SWORN TO AND ACKNOWLEGE before me by Edward ()
10	the principal, and subscribed and support
11	Notary Puble, the witness, this 19 day of Murch; 2011 Doia 2011
12	ady of March , 2012 Sora self)
13	9
14	Donce Heling
15	NOTARY PUBLIC
16'	O Special Control of the Control of
17	JANICE GRIFFING COMM. #1952528
18	Notary Public-California SAN DIEGO COUNTY
19	My Comm. Etp. OCT 14, 2018
20	
21	2 3
22	
23	OFFICE OFFICE 170NA
24	0 M
25	
26	
27	N 2 STEER
28	RECEIVED RAZ STATE O PHOENIX, ARIZ
29	RECEIVED RM AZ STATE OFFIC RM AZ STATE OFFIC RM AZ STATE OFFIC
30	RECEIVED RAZ STATE OFFICE 2015 JUN 22 P 2: 52 PHOENIX, ARIZONA

United States Department of the Interior Bureau of Land Management

Receipt

LANDS/RECREATION & PLANNING ONE N CENTRAL AVE PHOENIX, AZ 85004 -2203 Phone: 602-417-9200

No:

3326425

Transaction #: 3423775

Date of Transaction: 06/22/2015

CUSTOMER:

MELBURN VROOMAN

PO BOX 814

CONGRESS,AZ 85332-0814 US

LINE #	QTY	DESCRIPTION	REMARKS	UNIT PRICE	TOTAL
1	1.00	LOCATABLE MINERALS / MINING CLAIMS- NOT NEW-UNADJUD,ONE AUTH NO. ONLY / MINING CLAIM MONEY RECEIVED CASES: AMC426139/\$220.00	POL 2015/22 WAV	- n/a -	220.00
TOTAL: \$220.00					

PAYMENT INFORMATION						
NOTE: Items will appear on credit card statement as "Bureau of Land Mgmt CO".						
1	AMOUNT:	220.00	POSTMARKED:	N/A		
	TYPE:	CREDIT CARD	RECEIVED:	06/22/2015		
	NAME: VROOMAN, MELBURN PO BOX 814 CONGRESS AZ 85332-0814 US					
		XXXXXXXXXXXII17	AUTH CODE:	830639		
	NAME ON CARD:	N MELBURN N VROOMAN				
	EXPIRES:	ES: 09/2017				
	SIGNATURE:					

REMARKS

This receipt was generated by the automated BLM Collections and Billing System and is a paper representation of a portion of the official electronic record contained therein.

REFERENCE: 3800 (9310) RE AMC: 412210, 414687-414692 11-30-15 ROD HOPE THE RESOLVES THE SIGNATURE ISSUE. WE SIGNED IN BLUE INK SO THAT ORTGINAL SIGNATURES ARE VALID. PLEASE ADVISE IF THIS IS SATIS FACTORY. THANK YOU EDHUSTING & D 3 S HOME: 858-673-0324 CELL8 858-776-1197

11/02/15

REFERENCE:

3800 (9310) RE

AMC 412210, AMC 414687 - AMC 414692

ROD EBERT

ROD I HAVE ENCLOSED A COPY OF ORIGINAL WAIVER FILING, WITH OUR SIGNATURES AND ADDRESS.

I HOPE THIS RESOLVES THE PROBLEM.

I APOLOGIZE FOR THE INK SPOTS ON THE FORM.

THE HEAVY RAINS BROKE THRU THE ROOF WHERE

OUR RECORDS ARE KEPT AND CAUSED SOME DAMAGE.

THANK YOU FOR YOUR ATTENTION AND HELP WITH
THIS MATTER, PREASE LET ME KNOW I; ANYTHING
ELSE IS REQUIRED.

EDHUSTENG

HOME: 858-673-0324

CELL: 858-776-1197

Stephensty

Mr. Husting - he will send signatures

UNITED STATES DEPARTMENT OF THE INTERIOR BUREAU OF LAND MANAGEMENT

MAINTENANCE FEE WAIVER CERTIFICATION

inc

FORM APPROVED OMB NO. 1004-0114 Expires: October 31, 2016

SEE INSTRUCTIONS ON PAGE 2

I. This small miner waiver is filed for the assessment year beginning on September 1, 2015 and ending on September 1. 2016

- The undersigned and all related parties owned ten or fewer mining claims, mill, or tunnel sites located and maintained on Federal lands in the United States
 of America on September 1, 2015.
- 3. The undersigned have performed the assessment work required by law for each mining claim listed prior to filing this waiver and understand that by filing this form, the undersigned must file an affidavit of assessment work with the Bureau of Land Management (BLM) by the December 30th following the filing of this waiver.
- 4. The undersigned understand that if the assessment work obligation has not yet come due under 30 U.S.C. 28 (for those claims in their first assessment year only), a notice of intent to hold reciting this condition must be recorded by the December 30th following the filing of this waiver.
- 5 The undersigned understand that mill and tunnel sites may also be listed on this waiver and be waived from payment of the maintenance fee, and that a notice of intent to hold for these sites is required to be filed with the BLM by the December 30th following the filing of this waiver.
- 6 The undersigned understand and acknowledge that pursuant to 43 U.S.C. 1212 and 18 U.S.C. 1001, the filing or recording of a false, fictitious, or fraudulent document with the BLM may result in a fine of up to \$250,000, a prison term not to exceed five years, or both.
- 7. The mining claims, mill or tunnel sites for which this waiver from payment of the maintenance fees is requested are:

CLAIM OR SITE NAME		BLM RECORI	DATION SERI	AL NUMBER
1. Badger		AMO	1 412.	210
2. OH My Gold		AMC	414	687
3. Red Flats TOD	· ·	AMC	4146	88
4. Rocky Gulch		AMC	- 4146	89
5. The Rusty Pick		AMC	4146	90
6. Upper Antelope East		AMC	4146	91
7. Upper Antelope West		AMC	4146	92_
8.				
9.				
10.				
The owner(s) (claimants) of the above mining claims and sites are:				
	Melburn	N V, Room	1A _	
Edward C Husting (Owner's Name - Please Print)	Melburn	/	POA	agent
		(Owner's Si	gnature)	· omy
11805 Avenida Sivrita	San	Diego	CA	92818
(Owner's Mailing Address)	(C	ity)	(State)	(Zip Code)
Kathleen A. Husting	Melbu			Dant
(Owner's Name - Please Print)	Melbu	(Owner's Si	oman 12 gnature)	Ragent only
11805 Avenida Sivrita	San	Dieco	CA	92818
(Owner's Mailing Address)	/2 (Ci	ty)	(State)	(Zip Code)
	····C·/~			72
EDWARD C. HUSTING	26/2	fusty	K N	S C C
(Owner's Name - Please Print)	SAUNT		unature) N	HH 92128
1/805 AVENTDA SIVRITA (Owner's Mailing Address)	SANDI		1 00.7	1 (Zip Code)
(Owner Financia)		,	j (State)	Ti (Zip Code)
KATHLEEN A. HUSTING	Kathlena	Thestine	39	-1
(Owner's Name - Please Print)	`-	(Owher's Sig	znature)	-
11805 AVENIDA SIVRITA	SANDI	EGO	CA	92128
(Owner's Mailing Address)	(Ci	ty)	(State)	(Zip Code)
(Continued on page 2)				growing.

This w

BLM AZ STATE OFFICE

2015 NOV -9 P 3: 04

PHOENIX. ARIZONA

(Owner's Name - Please Print)	(Own	ner's Signature)	
(Owner's Mailing Address)	(City)	(State)	(Zip Code
(Owner's Name - Please Print)	(Ow)	ner's Signature)	
(Owner's Mailing Address)	(City)	(State)	(Zip Code
(Owner's Name - Please Print)	(Own	ner's Signature)	
(Owner's Mailing Address)	(City)	(State)	(Zip Code)
(Owner's Name - Please Print)	(Own	er's Signature)	
(Owner's Mailing Address)	(City)	(State)	(Zip Code)

- 1. This certification is made under the provisions of 43 U.S.C. § 1744 and 30 U.S.C. §28-28k and the regulations thereunder (43 CFR Part 3830).
- 2. The claimant(s) must fill in the dates in paragraph 1 for the beginning and ending of the assessment year for which this waiver is sought.
- 3. The claimant(s) must fill in the date in paragraph 2 for the beginning of the assessment year for which this waiver is sought.
- 4. All claim and site names and BLM serial numbers must be listed for the mining claims, mill sites, and tunnel sites for which the waiver is sought.
- 5. All owners of the mining claims, mill sites, and tunnel sites and their addresses must be given.

false, fictitious or fraudulent statements or representations as to any matter within its jurisdiction.

- 6. This waiver form must be signed by all the claimants or their designated agent, in original form. If an agent is designated, a notarized designation of agent, signed by all of the claimants with proper address given, must be submitted with this waiver.
- 7. This form must be filed no later than September 1st for the upcoming assessment year in the BLM State Office where the mining claims or sites are recorded, or the waiver cannot be granted by the BLM. (Example: To obtain a waiver for the assessment year 2012, which begins on September 1, 2011, you must qualify for and file for a waiver no later than September 1, 2011, in the proper BLM State Office.)
- 8. For all mining claims which require assessment work, you must record an affidavit of labor on or before the December 30th immediately following the filing of this waiver. For all other mining claims or sites waived, you must record a notice of intent to hold on or before the December 30th immediately following the filing of this waiver.
- Mill and tunnel sites may also be listed on this waiver and be waived from payment of the maintenance fee. A notice of infent to hold for these sites is required to be filed by the December 30th following the filing of this waiver.

HOENIX, ARIZONA

2015 JUN 22 P 2: 39

M AZ STATE OFFIC

FOR OFFICIAL USE ONLY

(Continued on page 3)

PHOENIX. ARIZONA



United States Department of the Interior

BUREAU OF LAND MANAGEMENT

Arizona State Office One North Central Avenue, Suite 800 Phoenix, Arizona 85004-4427 www.blm.gov/az/



OCT 1 4 2015

In Reply Refer To: 3800 (9310) RE AMC412210, AMC414683

CERTIFIED MAIL - RETURN RECEIPT REQUESTED 7014 0150 0000 5578 5453

NOTICE

EDWARD C HUSTING KATHLEEN A HUSTING 11805 AVENIDA SIVRITA SAN DIEGO, CA 92818-4530

BADGER, OH MY GOLD, RED FLATS TOP, ROCKY GULCH, THE RUSTY PICK, UPPER ANTELOPE EAST, UPPER ANTELOPE WEST AMC412210, AMC414687 - AMC414692

Maintenance Fee Waiver Held for Rejection

This office received the Maintenance Fee Waiver Certification (waiver) for the above listed mining claim(s). The waiver is not properly completed and does not meet the annual filing requirements.

In accordance with 43 Code of Federal Regulations (CFR) 3835.10, the name, address, and original signatures of all owners of the mining claim must be included on the waiver form. Please correct the discrepancy as noted below:

The waiver is signed by an agent; however, the Powers of Attorney provided were executed March 19, 2012. The execution date on the Power of Attorney must be current within 3 years.

In order to correct the defect in the waiver, per 43 CFR 3835.93, you must provide this office with the requested information within 60 days of your receipt of this notice. If you are unable to provide this information, you have the option of paying the annual maintenance fee of \$155 per claim (\$155 per 20 acres for placer claims larger than 20 acres). If we do not receive the requested corrections within the 60 day time frame, the claim(s) will be declared forfeited and closed.

Corrective Worver filed 12-4-15 RS 12-8-15

SENDER: COMPLETE THIS SECTION .	COMPLETE THIS SECTION ON DELIVERY
 Complete items 1, 2, and 3. Also complete item 4 if Restricted Delivery is desired. Print your name and address on the reverse so that we can return the card to you. Attach this card to the back of the mailpiece, or on the front if space permits. 	A. Signature Agent Addressee
1. Article Addressed to:	If YES, enter delivery address below: No 2015 NOV -2 P 3: 14
EDWARD C HUSTING KATHLEEN A HUSTING	PHOENIX. ARIZONA
11805 AVENIDA SIVRITA SAN DIEGO, CA 92818-4530 931/RE/AMC412210, AMC414683	3. Service Type Certified Mail® ☐ Priority Mail Express™ ☐ Registered ☐ Return Receipt for Merchandise ☐ Insured Mail ☐ Collect on Delivery
	4. Restricted Delivery? (Extra Fee) ☐ Yes
2. Article Number (Transfer from service label) 7014 0150	0000 5578 5453
PS Form 3811, July 2013 Domestic Retu	ırn Receipt

United States Rostal Service CA 920 25 OCT 15



First-Class Mail Postage & Fees Paid USPS Permit No. G-10

FINE COL

Sender: Please print your name, address, and ZIP+4® in this box

U.S. DEPARTMENT OF THE INTERIOR BUREAU OF LAND MANAGEMENT ARIZONA STATE OFFICE ONE NORTH CENTRAL AVENUE, SUITE 800 PHOENIX, AZ 85004-4427

Please include your AMC serial number on all correspondence. If additional information is required, please contact Rod Ebert at 602-417-9397.

Sincerely,

Rebecca Heick

Acting Deputy State Director Lands and Minerals Division

Rebecca Heick

UNITED STATES 27/1 DEPARTMENT OF THE INTERIOR BUREAU OF LAND MANAGEMENT

MAINTENANCE FEE WAIVER CERTIFICATION

Amc 426134 403598 405743 405743 405743 4035/6 FORM APPROVED 344708 OMB NO. 1004-0114 345232 Expires: October 31, 2016

WAINTENANCE FEE WAIVER CERTIFICATION	3447708 Olvib NO. 1004-0114
SEE INSTRUCTIONS ON PAGE 2	345232 Expires: October 31, 2016 4644683
1. This small miner waiver is filed for the assessment year beginning on September 1, 2014 and end 2. The undersigned and all related parties owned ten or fewer mining claims, mill, or tunnel sites locate of America on September 1, 2014. 3. The undersigned have performed the assessment work required by law for each mining claim listed pp the undersigned must file an affidavit of assessment work with the Bureau of Land Management (BLI 4. The undersigned understand that if the assessment work obligation has not yet come due under 30 U.S. a notice of intent to hold reciting this condition must be recorded by the December 30th following the 5. The undersigned understand that mill and tunnel sites may also be listed on this waiver and be waived intent to hold for these sites is required to be filed with the BLM by the December 30th following the 6. The undersigned understand and acknowledge that pursuant to 43 U.S.C. 1212 and 18 U.S.C. 1001, the document with the BLM may result in a fine of up to \$250,000, a prison term not to exceed five years 7. The mining claims, mill or tunnel sites for which this waiver from payment of the maintenance fees in	and and maintained on Federal lands in the United States rior to filing this waiver and understand that by filing this form, M) by the December 30th following the filing of this waiver. S.C. 28 (for those claims in their first assessment year only), e filing of this waiver. d from payment of the maintenance fee, and that a notice of filing of this waiver. he filing or recording of a false, fictitious, or fraudulent s, or both.
CLAIM OR SITE NAME	BLM RECORDATION SERIAL NUMBER
1. East Twenty	AMC 426134
2. Little Weaver	AMC 426139
3. TWISTED SISTER	AMC 426142
4. RED TWISTER	Amc 426141
5. INDIAN CREEK NORTH	AMC 426138
6. Red Metal	AMC 426140
7.	
8.	8
9.	
10.	
The owner(s) (claimants) of the above mining claims and sites are: Patricia SteinMetz (Owner's Name - Please Print) Po Box 953 maiting Address	(Owner's Signature) RESS AZ 85332 City) (State) (Zip Code)
(Owner's Name - Please Print)	(Owner's Signature)

(State) (Owner's Mailing Address) (City) (Zip Code) (Owner's Name - Please Print) (Owner's Signature) (Owner's Mailing Address) (City) (Zip Code) S (Owner's Name - Please Print) (Owner's Signature) (Owner's Mailing Address) (City) (State) (Zip Code) (Continued on page 2)

UNITED STATES DEPARTMENT OF THE INTERIOR **BUREAU OF LAND MANAGEMENT**

MAINTENANCE FEE WAIVER CERTIFICATION

FORM APPROVED OMB NO. 1004-0114 Expires: October 31, 2016

055	MIOTO	IOTIONIO	0415	2400	_
SEE	INSTRU	JCTIONS	ONF	PAGF	2

This small miner waiver is filed for the assessment year beginning on September 1, 20/4 and ending on September 1, The undersigned and all related parties owned ten or fewer mining claims, mill, or tunnel sites located and maintained on Federal lands in the United States of America on September 12014.

The undersigned have performed the assessment work required by law for each mining claim listed prior to filing this waiver and understand that by filing this form, the undersigned must file an affidavit of assessment work with the Bureau of Land Management (BLM) by the December 30th following the filing of this waiver.

4. The undersigned understand that if the assessment work obligation has not yet come due under 30 U.S.C. 28 (for those claims in their first assessment year only), a notice of intent to hold reciting this condition must be recorded by the December 30th following the filing of this waiver.

The undersigned understand that mill and tunnel sites may also be listed on this waiver and be waived from payment of the maintenance fee, and that a notice of intent to hold for these sites is required to be filed with the BLM by the December 30th following the filing of this waiver.


The undersigned understand and acknowledge that nursuant to 43 U.S.C. 1212 and 18 U.S.C. 1001 the filing or re-

Continued on page 2)	961 BY:	10 1017			NWV 91231
(Owner's Mailing Address)	610	12 2014 (City)	(State)	(Zip Code)
(Owner's Name - Please Print)		Andrew Ch. March 19	(Owner's Sig	gnature)	

(Owner's Mailing Address)		(City)	(State)	(Zip Code)
(Owner's Name - Please Print)		<i>)</i> -	agent and	On On	
		· V	Jelburn 1	V Vio	ma. D
(Owner's Name - Please Print) PO Box 814 25545 Ghos (Owner's Mailing Address)	st two Rdi		Robert J (Owner's Sign of 1855 (eity)	(State)	85332 (Zip Code)
Robert J Pritty			PLATI	Da'th	
Patricia Steinmetz (Owner's Name - Please Print) POBOX 953 (Owner's Mailing Address)	(Congre	Vicia Fel Owner's Sig City)	mme formature) AZ ((State)	85332 (Zip Code)
The owner(s) (claimants) of the above mining claims and sites are:					
0.					
1.		***************************************			
5.		- 9		DECEMBER 1	
5,	***************************************				
·					
Jelond Forty			AMC 426	0137	
rikst tonty		V	AMC 426	136	
CLAIM OR SITE NAME			BEM RECORD	ATION SERIA	L NUMBER

(Owner's	Name - Please Print)	(Ow	mer's Signature)
(Owner	's Mailing Address)	(City)	(State) (Zip Code)
(Owner's	Name - Please Print)	(Ow	mer's Signature)
(Owner	's Mailing Address)	(City)	(State) (Zip Code)
(Owner's	Name - Please Print)	(Ow	vner's Signature)
(Owner	's Mailing Address)	(City)	(State) (Zip Code)
(Owner's	Name - Please Print)	(Ow	vner's Signature)
(Owner	's Mailing Address)	(City)	(State) (Zip Code)

- 1. This certification is made under the provisions of 43 U.S.C. § 1744 and 30 U.S.C. §28-28k and the regulations thereunder (43 CFR Part 3830).
- 2. The claimant(s) must fill in the dates in paragraph 1 for the beginning and ending of the assessment year for which this waiver is sought.
- 3. The claimant(s) must fill in the date in paragraph 2 for the beginning of the assessment year for which this waiver is sought.
- 4. All claim and site names and BLM serial numbers must be listed for the mining claims, mill sites, and tunnel sites for which the waiver is sought.
- 5. All owners of the mining claims, mill sites, and tunnel sites and their addresses must be given.
- 6. This waiver form must be signed by all the claimants or their designated agent, in original form. If an agent is designated, a notarized designation of agent, signed by all of the claimants with proper address given, must be submitted with this waiver.
- 7. This form must be filed no later than September 1st for the upcoming assessment year in the BLM State Office where the mining claims or sites are recorded, or the waiver cannot be granted by the BLM. (Example: To obtain a waiver for the assessment year 2012, which begins on September 1, 2011, you must qualify for and file for a waiver no later than September 1, 2011, in the proper BLM State Office.)
- 8. For all mining claims which require assessment work, you must record an affidavit of labor on or before the December 30th immediately following the filing of this waiver. For all other mining claims or sites waived, you must record a notice of intent to hold on or before the December 30th immediately following the filing of this waiver.
- 9. Mill and tunnel sites may also be listed on this waiver and be waived from payment of the maintenance fee. A notice of intent to hold for these sites is required to be filed by the December 30th following the filing of this waiver.



480-399-5805

Form 3830-2 (October 2013)

UNITED STATES DEPARTMENT OF THE INTERIOR BUREAU OF LAND MANAGEMENT

MAINTENANCE FEE WAIVER CERTIFICATION

FORM APPROVED OMB NO. 1004-0114 Expires: October 31, 2016

VS ON PAGE 2


_	
	This small miner waiver is filed for the assessment year beginning on September 1, $\partial U = 0$
	The undersigned and all related parties owned ten or fewer mining claims, mill, or tunnel sites located and maintained on Federal lands in the United States
	of America on September 1, 20/4.
	The undersigned have performed the assessment work required by law for each mining claim listed prior to filing this waiver and understand that by filing this form,
	the undersigned must file an affidavit of assessment work with the Bureau of Land Management (BLM) by the December 30th following the filing of this waiver.
	The undersigned understand that if the assessment work obligation has not yet come due under 30 U.S.C. 28 (for those claims in their first assessment year only),

a notice of intent to hold reciting this condition must be recorded by the December 30th following the filing of this waiver.

 The undersigned understand that mill and tunnel sites may also be listed intent to hold for these sites is required to be filed with the BLM by the D. The undersigned understand and acknowledge that purpose to 43 U.S.C. 	becember 30th following the filing of the	nis waiver.	
 The undersigned understand and acknowledge that pursuant to 43 U.S.C. document with the BLM may result in a fine of up to \$250,000, a prison to 	term not to exceed five years, or both.		, or fraudulent
7. The mining claims, mill or tunnel sites for which this waiver from payme	ent of the maintenance fees is requested	l are:	
CLAIM OR SITE NAME	BI	M RECORDATION SERIA	AL NUMBER
1. FIRST-FORTY	Anic	426136	
2. Serond Forty	AMI	1 426137	
3.	7),//((700101	
4.			
5.			
6.			
7.			
8.			
9.			
10.			
The owner(s) (claimants) of the above mining claims and sites are:			
Patricia Steinmetz	Diena	Point to	
POBOX 953	Congress	(Owner's Signature) AZ AZ (Owner's Signature)	85332
(Owner's Mailing Address)	(City)	(State)	(Zip Code)
Robert J Pritty	- Robe	rt J Pritty	
(Owner's Name - Please Print)	41	(Owner's Signature)	
PO Box 814 25545 Ghost tw (Owner's Mailing Address) Rd	N <u>Congress</u>	(State)	85332 (Zip Code)
Melburn N Vrooman		ourn N Vior	man Pal
(Owner's Name - Please Print) Agen + 6nly	Agent	(Carried On	ly
(Owner's Mailing Address)	(City)	(State)	(Zip Code)
(0)))			
(Owner's Name - Please Print)	W Samue A la Care	(Owner's Signature)	
(Owner's Mailing Address)	EP 12 2014 (City)	(State)	(Zip Code)
(Continued on page 2)	L. A. C. L.		
EV.	lm		NWV

				 	(Owner's	Signature)	
(Owner's Name	- Pleașe Print)				(
		 	· · · · · ·	(City)		(State)	(Zip Code)
(Owner's Mai	ling Address)			(City)			
(Owner's Name	- Please Print)				(Owner's	Signature)	
							· . ·
(Owner's Mai	iling Address)			(City)		(State)	(Zip Code)
		 		Ann land Anni anni ann ann ann ann ann ann		خط اعدا شدی جنو مید آشیر بدن بدن خطب م دی	Ann Dan Dan San San San Ann San San
(Owner's Name	e - Please Print)				(Owner's	Signature)	
(Owner's Ma	iling Address)	 •		(City)		(State)	(Zip Code)
(Owner's Nam	e - Please Print)				(Owner's	Signature)	
(Owner's Ma	ailing Address)			(City)		(State)	(Zip Code)

- 1. This certification is made under the provisions of 43 U.S.C. § 1744 and 30 U.S.C. §28-28k and the regulations thereunder (43 CFR Part 3830).
- The claimant(s) must fill in the dates in paragraph 1 for the beginning and ending of the assessment year for which this waiver is sought.
- 3. The claimant(s) must fill in the date in paragraph 2 for the beginning of the assessment year for which this waiver is sought.
- 4. All claim and site names and BLM serial numbers must be listed for the mining claims, mill sites, and tunnel sites for which the waiver is sought.
- 5. All owners of the mining claims, mill sites, and tunnel sites and their addresses must be given.
- This waiver form must be signed by all the claimants or their designated agent, in original form. If an agent is designated, a notarized designation of agent, signed by all of the claimants with proper address given, must be submitted with this waiver.
- 7. This form must be filed no later than September 1st for the upcoming assessment year in the BLM State Office where the mining claims or sites are recorded, or the waiver cannot be granted by the BLM. (Example: To obtain a waiver for the assessment year 2012, which begins on September 1, 2011, you must qualify for and file for a waiver no later than September 1, 2011, in the proper BLM State Office.)
- 8. For all mining claims which require assessment work, you must record an affidavit of labor on or before the December 30th immediately following the filing of this waiver. For all other mining claims or sites waived, you must record a notice of intent to hold on or before the December 30th immediately following the filing of this waiver.
- 9. Mill and tunnel sites may also be listed on this waiver and be waived from payment of the maintenance fee. A notice of intent to hold for these sites is required to be filed by the December 30th following the filing of this waiver.



UNITED STATES 27 DEPARTMENT OF THE INTERIOR BUREAU OF LAND MANAGEMENT

MAINTENANCE FEE WAIVER CERTIFICATION

CLAIM OR SITE NAME

FORM APPROVED OMB NO. 1004-0114 Expires: October 31, 2016

BLM RECORDATION SERIAL NUMBER

SEE I	NSTRU	CTIONS O	N PAGE 2
-------	-------	----------	----------


50

This small miner waiver is filed for the assessment year beginning on September 12014 and ending on September 12015.
 The undersigned and all related parties owned ten or fewer mining claims, mill, or tunnel sites located and maintained on Federal lands in the United States of America on September 12014.
 The undersigned have performed the assessment work required by law for each mining claim listed prior to filing this waiver and understand that by filing this form, the undersigned must file an affidavit of assessment work with the Bureau of Land Management (BLM) by the December 30th following the filing of this waiver.
 The undersigned understand that if the assessment work obligation has not yet come due under 30 U.S.C. 28 (for those claims in their first assessment year only), a notice of intent to hold reciting this condition must be recorded by the December 30th following the filing of this waiver.
 The undersigned understand that mill and tunnel sites may also be listed on this waiver and be waived from payment of the maintenance fee, and that a notice of intent to hold for these sites is required to be filed with the BLM by the December 30th following the filing of this waiver.
 The undersigned understand and acknowledge that pursuant to 43 U.S.C. 1212 and 18 U.S.C. 1001, the filing or recording of a false, fictitious, or fraudulent document with the BLM may result in a fine of up to \$250,000, a prison term not to exceed five years, or both.
 The mining claims, mill or tunnel sites for which this waiver from payment of the maintenance fees is requested are:

1. 10/1	•			1 1 1018 :	100 -00	
2. That	1/1-1/2		***********************	1HILL 4	403548	
3. Flia	5 /Vice #3			AMC	+03599	
4. FIIG	ht Deck		1	AMC G	105743	
5.						-
6.						
7.						
8.						
9.						
10.						
The owner(s) (claim	ants) of the above mining claims and s	sites are:				
	0 1 1					
Will	1am P. Kirks	ERMINDE	Wil	liam Pf	Kirkermi	NOE
	(Owner's Name - Please Print)	•		(Own	er's Signature)	
	95 RAIN bow Ro	7	LIVIA	igston	TX	77339
	(Owner's Mailing Address)			(City)	(State)	(Zip Code)
				0 01		
				Lelbury	N Wom	ar TOA
	(Owner's Name - Please Print)		Д	gent (MO (Signature)	Y
	(Ouman's Mailing Add		-	/		
	(Owner's Mailing Address)			(City)	(State)	(Zip Code)
A. A.	(Owner's Name - Please Print)			(Ou/ne	er's Signature)	
Z.,				(Own	or a signature)	
Lig-	(Owner's Mailing Address)			(City)	(State)	(Zip Code)
	(Owner's Name - Please Print)	MIL	a fee lighten	(Owne	er's Signature)	
			2041			
	(Owner's Mailing Address)	SE1 12	2019	(City)	(State)	(Zip Code)
Continued on page 2		la la	4			Mal

(Owner's Name - Please Print)	(Ow	ner's Signature)	
(Owner's Mailing Address)	(City)	(State)	(Zip Code
(Owner's Name - Please Print)	(Ow	ner's Signature)	
(Owner's Mailing Address)	(City)	(State)	(Zip Code
(Owner's Name - Please Print)	(Ow	ner's Signature)	
(Owner's Mailing Address)	 (City)	(State)	(Zip Code
(Owner's Name - Please Print)	(Ow	ner's Signature)	1
(Owner's Mailing Address)	 (City)	(State)	(Zip Cod

- 1. This certification is made under the provisions of 43 U.S.C. § 1744 and 30 U.S.C. §28-28k and the regulations thereunder (43 CFR Part 3830).
- 2. The claimant(s) must fill in the dates in paragraph 1 for the beginning and ending of the assessment year for which this waiver is sought.
- 3. The claimant(s) must fill in the date in paragraph 2 for the beginning of the assessment year for which this waiver is sought.
- 4. All claim and site names and BLM serial numbers must be listed for the mining claims, mill sites, and tunnel sites for which the waiver is sought.
- 5. All owners of the mining claims, mill sites, and tunnel sites and their addresses must be given.
- 6. This waiver form must be signed by all the claimants or their designated agent, in original form. If an agent is designated, a notarized designation of agent, signed by all of the claimants with proper address given, must be submitted with this waiver.
- 7. This form must be filed no later than September 1st for the upcoming assessment year in the BLM State Office where the mining claims or sites are recorded, or the waiver cannot be granted by the BLM. (Example: To obtain a waiver for the assessment year 2012, which begins on September 1, 2011, you must qualify for and file for a waiver no later than September 1, 2011, in the proper BLM State Office.)
- 8. For all mining claims which require assessment work, you must record an affidavit of labor on or before the December 30th immediately following the filing of this waiver. For all other mining claims or sites waived, you must record a notice of intent to hold on or before the December 30th immediately following the filing of this waiver.
- Mill and tunnel sites may also be listed on this waiver and be waived from payment of the maintenance fee. A notice of intent to hold for these sites is required to be filed by the December 30th following the filing of this waiver.



UNITED STATES DEPARTMENT OF THE INTERIOR **BUREAU OF LAND MANAGEMENT**

480-399-5805

FORM APPROVED OMB NO. 1004-0114 Expires: October 31, 2016

MAINTENANCE FEE WAIVER CERTIFICATION

SEE INSTRUCTIONS ON PAGE 2

1.	This small miner waiver is filed for the assessment year beginning on September 130/4 and ending on September 130/5.
2	The understand and all related parties consolitors of the beginning on beptember 1
	The undersigned and all related parties owned ten or fewer mining claims, mill, or tunnel sites located and maintained on Federal lands in the United States
	of America on September 12014
3.	The undersigned have performed the assessment work required by law for each mining claim listed prior to filing this waiver and understand that by filing this property and understand that by filing this waiver are understand that the property of
-	the anticonglish have performed the assessment work required by law for each mining claim listed prior to filing this waiver and understand that by filing this
	the undersigned must file an affidavit of accessment work with the Days of the undersigned must file an affidavit of accessment work with the Days of the undersigned must file an affidavit of accessment work with the Days of the undersigned must file an affidavit of accessment work with the Days of the undersigned must file an affidavit of accessment work with the Days of the undersigned must file an affidavit of accessment work with the Days of the undersigned must file an affidavit of accessment work with the Days of the undersigned must file an affidavit of accessment work with the Days of the undersigned must file an affidavit of accessment work with the Days of the undersigned must file an affidavit of accessment work with the Days of the undersigned must file and the un

is form, file an affidavit of assessment work with the Bureau of Land Management (BLM) by the December 30th following the filing of this waiver. 4. The undersigned understand that if the assessment work obligation has not yet come due under 30 U.S.C. 28 (for those claims in their first assessment year only),

a notice of intent to hold reciting this condition must be recorded by the December 30th following the filing of this waiver.


The undersigned understand that mill and tunnel sites may also be listed on this waiver and be waived from payment of the maintenance fee, and that a notice of intent to hold for these sites is required to be filed with the BLM by the December 30th following the filing of this waiver.

6. The undersigned understand and acknowledge that pursuant to 43 U.S.C. 1212 and 18 U.S.C. 1001, the filing or recording of a false, fictitious, or fraudulent

(Continued on page 2)	(City)	(State)	(Zip Code)
(Owner's Mailing Address)	(Cit.)	175	
(Owner's Name - Please Print)	(Owner	's Signature)	
(Owner's Mailing Address)	(City)	(State)	(Zip Code)
(Owner's Name - Please Print)	(Owner's Signature)		
(Owner's Mailing Address)	(City)	(State)	(Zip Code)
	ugent (Commerce On	ly
(Owner's Name - Please Print)	Melburn	V Vwom	an TOA
	(Ĉity)	(State)	(Zip Code)
(Owner's Mailing Address)	LIVINGSTON	_ TX	77339
(Owner's Name - Please Print)	(Owne	r's Signature)	NOF
William P. Kirkerminde	William PK		agen on
The owner(s) (claimants) of the above mining claims and sites are:	melban 1	111	
10.			
9.			
8.			
7.			-
6.			
5.	/		
3. Flight Deck	AMC S	45743	
2. Thats Nice #3	AMC 5	413599	
1. Delta,	ANA U	12598	AL NUMBER
CLAIM OR SITE NAME	BIMRE	CORDATION SER	IAI MUMDED

	(Owner's Name - Please Print)	 -			(Owner's Sign	nature)	
	(Owner 5 Marie						
	(Owner's Mailing Address)	- ,		(City)		(State)	(Zip Code)
1 2	(Owner's Name - Please Print)	 -			(Owner's Sign	nature)	
			A				
	(Owner's Mailing Address)	-		(City)		(State)	(Zip Code)
	(Owner's Name - Please Print)				(Owner's Sign	nature)	
	(Owner's Mailing Address)			(City)		(State)	(Zip Code)
		 			-		
:	(Owner's Name - Please Print)	-			(Owner's Sig	nature)	· V · · · · · · · · · · · · · · · · · ·
						· · · · · · · · · · · · · · · · · · ·	
	(Owner's Mailing Address)			(City)		(State)	(Zip Code)

- 1. This certification is made under the provisions of 43 U.S.C. § 1744 and 30 U.S.C. §28-28k and the regulations thereunder (43 CFR Part 3830).
- 2. The claimant(s) must fill in the dates in paragraph 1 for the beginning and ending of the assessment year for which this waiver is sought.
- 3. The claimant(s) must fill in the date in paragraph 2 for the beginning of the assessment year for which this waiver is sought.
- 4. All claim and site names and BLM serial numbers must be listed for the mining claims, mill sites, and tunnel sites for which the waiver is sought.
- 5. All owners of the mining claims, mill sites, and tunnel sites and their addresses must be given.
- 6. This waiver form must be signed by all the claimants or their designated agent, in original form. If an agent is designated, a notarized designation of agent, signed by all of the claimants with proper address given, must be submitted with this waiver.
- 7. This form must be filed no later than September 1st for the upcoming assessment year in the BLM State Office where the mining claims or sites are recorded, or the waiver cannot be granted by the BLM. (Example: To obtain a waiver for the assessment year 2012, which begins on September 1, 2011, you must qualify for and file for a waiver no later than September 1, 2011, in the proper BLM State Office.)
- 8. For all mining claims which require assessment work, you must record an affidavit of labor on or before the December 30th immediately following the filing of this waiver. For all other mining claims or sites waived, you must record a notice of intent to hold on or before the December 30th immediately following the filing of this waiver.
- 9. Mill and tunnel sites may also be listed on this waiver and be waived from payment of the maintenance fee. A notice of intent to hold for these sites is required to be filed by the December 30th following the filing of this waiver.



UNITED STATES <u>1579</u> DEPARTMENT OF THE INTERIOR BUREAU OF LAND MANAGEMENT

MAINTENANCE FEE WAIVER CERTIFICATION

FORM APPROVED OMB NO. 1004-0114 Expires: October 31, 2016

SC

This small miner waiver is filed for the assessment year beginning on September. The undersigned and all related parties owned ten or fewer mining claims, mill, or	
of America on September 1, 2014. The undersigned have performed the assessment work required by law for each me the undersigned must file an affidavit of assessment work with the Bureau of Land	nining claim listed prior to filing this waiver and understand that by filing this form,
The undersigned understand that if the assessment work obligation has not yet con	me due under 30 U.S.C. 28 (for those claims in their first assessment year only),
a notice of intent to hold reciting this condition must be recorded by the Decembe	er 30th following the filing of this waiver.
5. The undersigned understand that mill and tunnel sites may also be listed on this w	
intent to hold for these sites is required to be filed with the BLM by the December 5. The undersigned understand and acknowledge that pursuant to 43 U.S.C. 1212 and	
document with the BLM may result in a fine of up to \$250,000, a prison term not	
7. The mining claims, mill or tunnel sites for which this waiver from payment of the	maintenance fees is requested are:
CLAIM OR SITE NAME	BLM RECORDATION SERIAL NUMBER
Badger	19MC 4/22/0
2. Oh My Gold	AMC 414687
Red Platsion	AMC 414688
1. Kocky Gulch.	AMC 414689
The Kusty Pick	AMC 414 1090
. Unner Autolone East	AMC HILLOGI
Dober Antologo West	AMO 11116692
3. The west	7/4012
).	
0.	
The owner(s) (claimants) of the above mining claims and sites are:	
Edward C Husting	Edward C Husting (Owner's Signature)
(Owner's Name - Please Print)	(Owner's Signature)
11805 Avenida Sivrita	C Dia CA 02018
(Owner's Mailing Address)	Jan Piego CA 72010
(Owner's Maining Address)	(City) (State) (Zip Code)
Kathleen A. Husting	Kathleen A Husting
(Owner's Name - Please Print)	(Owner's Signature)
11805 Avenida Sivrita	San Diego CA 92818
(Owner's Mailing Address)	
(Owner's Maining Address)	(City) (State) (Zip Code)
	Melburn N Krooman POA
(Owner's Name - Please Print)	Agent (Omer) DALV DA
K	
(Owner's Mailing Address)	(City) (State) (Zip Code)
(Owner's Name - Please Print)	(Owner's Signature)

(City)

(Continued on page 2)

(Owner's Mailing Address)

NW V 9123/2019 Jen

(Zip Code)

(State)

	(0	wner's Signature)	-
	(City)	(State)	(Zip Code)
	(O	wner's Signature)	
	(City)	(State)	(Zip Code)
<u> </u>	(0	wņer's Signature)	
	(City)	(State)	(Zip Code)
	~~~~~~~~~~~~~~~~~~		
And the second	(0	wner's Signature)	
	(City)	(State)	(Zip Code)
		(City)  (City)  (City)	(City) (State)  (Owner's Signature)  (City) (State)  (City) (State)

- 1. This certification is made under the provisions of 43 U.S.C. § 1744 and 30 U.S.C. §28-28k and the regulations thereunder (43 CFR Part 3830).
- 2. The claimant(s) must fill in the dates in paragraph 1 for the beginning and ending of the assessment year for which this waiver is sought.
- 3. The claimant(s) must fill in the date in paragraph 2 for the beginning of the assessment year for which this waiver is sought.
- 4. All claim and site names and BLM serial numbers must be listed for the mining claims, mill sites, and tunnel sites for which the waiver is sought.
- 5. All owners of the mining claims, mill sites, and tunnel sites and their addresses must be given.

false, fictitious or fraudulent statements or representations as to any matter within its jurisdiction.

- 6. This waiver form must be signed by all the claimants or their designated agent, in original form. If an agent is designated, a notarized designation of agent, signed by all of the claimants with proper address given, must be submitted with this waiver.
- 7. This form must be filed no later than September 1st for the upcoming assessment year in the BLM State Office where the mining claims or sites are recorded, or the waiver cannot be granted by the BLM. (Example: To obtain a waiver for the assessment year 2012, which begins on September 1, 2011, you must qualify for and file for a waiver no later than September 1, 2011, in the proper BLM State Office.)
- 8. For all mining claims which require assessment work, you must record an affidavit of labor on or before the December 30th immediately following the filing of this waiver. For all other mining claims or sites waived, you must record a notice of intent to hold on or before the December 30th immediately following the filing of this waiver.
- 9. Mill and tunnel sites may also be listed on this waiver and be waived from payment of the maintenance fee. A notice of intent to hold for these sites is required to be filed by the December 30th following the filing of this waiver.

PHOENIX, ARIZO

### UNITED STATES DEPARTMENT OF THE INTERIOR BUREAU OF LAND MANAGEMENT

#### MAINTENANCE FEE WAIVER CERTIFICATION

FORM APPROVED OMB NO. 1004-0114 Expires: October 31, 2016

SEE	INSTRUCTIONS	ON PAGE	2
SEE	INSTRUCTIONS	UN PAGE	4

1. This small miner waiver is filed for the assessment year beginning on September 12014 and ending on S	September 1, 2015.	
----------------------------------------------------------------------------------------------------------	--------------------	--

2. The undersigned and all related parties owned ten or fewer mining claims, mill, or tunnel sites located and maintained on Federal lands in the United States of America on September 1, 2014.

The undersigned have performed the assessment work required by law for each mining claim listed prior to filing this waiver and understand that by filing this form, the undersigned must file an affidavit of assessment work with the Bureau of Land Management (BLM) by the December 30th following the filing of this waiver.

50

4. The undersigned understand that if the assessment work obligation has not yet come due under 30 U.S.C. 28 (for those claims in their first assessment year only), a notice of intent to hold reciting this condition must be recorded by the December 30th following the filing of this waiver.

The undersigned understand that mill and tunnel sites may also be listed on this waiver and be waived from payment of the maintenance fee, and that a notice of intent to hold for these sites is required to be filed with the BLM by the December 30th following the filing of this waiver.

The undersigned understand and acknowledge that pursuant to 43 U.S.C. 1212 and 18 U.S.C. 1001, the filing or recording of a false, fictitious, or fraudulent document with the BLM may result in a fine of up to \$250,000, a prison term not to exceed five years, or both.

CLAIM OR SITE NAME	BLM RECORDATI	ION SERIAL NUMBER	
Badger	1AMC 4/221	0	
06 M8 60 ld	AMC 41468	37	
Red FlatsTon	AMC 41468	-f	
RockyGulch	AMC 41468	79	
The RustilPick	AMC 414 100	90	
Unner Autolone Fast	AMC 414109	1	
Dober Antelope West	AMC 4146	9a	
i. PPCI HATCIOPCIO			
).			
0.			
The owner(s) (claimants) of the above mining claims and sites are:	, no 01	090	1
	Melburn 200	on ly	1
Edward C Husting	melburn DVI	usting	
(Owner's Name - Please Print)	(Owner's Signar	ure)	
11805 Avenida Sivrita	San Diego	CA 92818	
(Owner's Mailing Address)	(City)	(State) (Zip Code)	<b>-</b>
Kathleen A. Husting	Kathleen A Hus	sting agent	
(Owner's Name - Please Print)	(Owner's Signat	- ^ -	-)
11805 Avenda Sivrita	San Diego	CA 92818	<u>S</u>
(Owner's Mailing Address)	(City)	(State) (Zip Code)	
Melburn N VROOMAN	Melburn N Ki	doman Po	Á
(Owner's Name - Please Print)	Agent to	mre) Only Po	A
(Owner's Mailing Address)	(City)	(State) (Zip Code)	
(Owner's Name - Please Print)	(Owner's Signat	ture)	
(Owner's Mailing Address)	(City)	(State) (Zip Code)	
(Continued on page 2)			NW 912

(Owner's Name - Please Print)				(Owner's	Signature)	
Section 1.						•
(Owner's Mailing Address)		(	(City)	2	(State)	(Zip Code)
						pri ipi ibi ibi ibi ibi ibi ibi ibi ibi ib
(Owner's Name - Please Print)				(Owner's	Signature)	
(Owner's Mailing Address)		(	(City)		(State)	(Zip Code)
					3	
(Owner's Name - Please Print)	<del></del>			(Owner's	Signature)	
			elevis i			
(Owner's Mailing Address)		. (	(City)		(State)	(Zip Code)
					,,,,,,,,,,,,,,,,,,,,,,,,,,,,,,,,,,,,,,,	
(Owner's Name - Please Print)				(Owner's	Signature)	
(Owner's Mailing Address)	<del></del>	(	(City)		(State)	(Zip Code)

- 1. This certification is made under the provisions of 43 U.S.C. § 1744 and 30 U.S.C. §28-28k and the regulations thereunder (43 CFR Part 3830).
- 2. The claimant(s) must fill in the dates in paragraph 1 for the beginning and ending of the assessment year for which this waiver is sought.
- 3. The claimant(s) must fill in the date in paragraph 2 for the beginning of the assessment year for which this waiver is sought.
- 4. All claim and site names and BLM serial numbers must be listed for the mining claims, mill sites, and tunnel sites for which the waiver is sought.
- 5. All owners of the mining claims, mill sites, and tunnel sites and their addresses must be given.

false, fictitious or fraudulent statements or representations as to any matter within its jurisdiction.

- 6. This waiver form must be signed by all the claimants or their designated agent, in original form. If an agent is designated, a notarized designation of agent, signed by all of the claimants with proper address given, must be submitted with this waiver.
- 7. This form must be filed no later than September 1st for the upcoming assessment year in the BLM State Office where the mining claims or sites are recorded, or the waiver cannot be granted by the BLM. (Example: To obtain a waiver for the assessment year 2012, which begins on September 1, 2011, you must qualify for and file for a waiver no later than September 1, 2011, in the proper BLM State Office.)
- 8. For all mining claims which require assessment work, you must record an affidavit of labor on or before the December 30th immediately following the filing of this waiver. For all other mining claims or sites waived, you must record a notice of intent to hold on or before the December 30th immediately following the filing of this waiver.
- 9. Mill and tunnel sites may also be listed on this waiver and be waived from payment of the maintenance fee. A notice of intent to hold for these sites is required to be filed by the December 30th following the filing of this waiver.

RECEIVED
1 AZ STATE OFFICE
1 AUG 28 A 10 CONTROL
10ENIX, ARIZO
FOR OFFICE
FOR SERVICE
FOR OFFICE
FOR SERVICE
FOR OFFICE
FOR A 10 CONTROL
FOR OFFICE
FOR OF

# UNITED STATES 575 DEPARTMENT OF THE INTERIOR BUREAU OF LAND MANAGEMENT

## MAINTENANCE FEE WAIVER CERTIFICATION

(Owner's Mailing Address)

BY:

(Continued on page 2)

SEE INSTRUCTIONS ON PAGE 2 GC

FORM APPROVED OMB NO. 1004-0114 Expires: October 31, 2016

	/ -	
<ol> <li>This small miner waiver is filed for the assessment year beginning on September 2. The undersigned and all related parties owned ten or fewer mining claims, mill, of America on September 1, 2014.</li> <li>The undersigned have performed the assessment work required by law for each me the undersigned must file an affidavit of assessment work with the Bureau of Land 4. The undersigned understand that if the assessment work obligation has not yet contain a notice of intent to hold reciting this condition must be recorded by the December 5. The undersigned understand that mill and tunnel sites may also be listed on this we intent to hold for these sites is required to be filed with the BLM by the December 6. The undersigned understand and acknowledge that pursuant to 43 U.S.C. 1212 and document with the BLM may result in a fine of up to \$250,000, a prison term not to 17. The mining claims, mill or tunnel sites for which this waiver from payment of the</li> </ol>	r tunnel sites located and maintained on Fe ining claim listed prior to filing this waiver. Management (BLM) by the December 30 ne due under 30 U.S.C. 28 (for those claim r 30th following the filing of this waiver. aiver and be waived from payment of the n 30th following the filing of this waiver. I 18 U.S.C. 1001, the filing or recording of the exceed five years, or both. maintenance fees is requested are:	and understand that by filing this form, th following the filing of this waiver. It is in their first assessment year only), maintenance fee, and that a notice of a false, fictitious, or fraudulent
CLAIM OR SITE NAME	BLM RECOR	DATION SERIAL NUMBER
Crossover	Ame 41	4683
2.		
4.		
†.		
5.		
0.		
3.		
).		
0.		
The owner(s) (claimants) of the above mining claims and sites are:		
Patricia Cook	Patricia Cool	
3100 S. Whitehovse Pike #7  (Owner's Name - Please Print)  (Owner's Mailing Address)	Hammonton (City)	gnature)
Robert J. Prity	Robert J	Patty
(Qwner's Name - Please Print)	(Owner's Si	gnature)
Po Box 814 25545 GHOST TWN	Congress	A7 85332
(Owner's Mailing Address) Rd	(City)	(State) (Zip Code)
,	Melburn N V	rooman PoA
(Owner's Name - Please Print)	agention	Bulletine DALY POA
(Owner's Mailing Address)	(City)	(State) (Zip Code)
(Owner's Name - Please Print)	(Owner's Si	mature)
	(Owner s Si	gnature)


(City)

(State)

(Zip Code)

	 (Our	ner's Signature)	
(Owner's Name - Please Print)	(Ow	ner s orginature)	
(Owner's Mailing Address)	 (City)	(State)	(Zip Code)
(Owner's Name - Please Print)	 (Ow	ner's Signature)	
(Owner's Mailing Address)	(City)	(State)	(Zip Code)
(Owner's Name - Please Print)	(Ow	ner's Signature)	
(Owner's Mailing Address)	 (City)	(State)	(Zip Code)
(Owner's Name - Please Print)	 (Ow	vner's Signature)	
(Owner's Mailing Address)	 (City)	(State)	(Zip Code)

- 1. This certification is made under the provisions of 43 U.S.C. § 1744 and 30 U.S.C. §28-28k and the regulations thereunder (43 CFR Part 3830).
- 2. The claimant(s) must fill in the dates in paragraph 1 for the beginning and ending of the assessment year for which this waiver is sought.
- 3. The claimant(s) must fill in the date in paragraph 2 for the beginning of the assessment year for which this waiver is sought.
- 4. All claim and site names and BLM serial numbers must be listed for the mining claims, mill sites, and tunnel sites for which the waiver is sought.
- 5. All owners of the mining claims, mill sites, and tunnel sites and their addresses must be given.
- 6. This waiver form must be signed by all the claimants or their designated agent, in original form. If an agent is designated, a notarized designation of agent, signed by all of the claimants with proper address given, must be submitted with this waiver.
- 7. This form must be filed no later than September 1st for the upcoming assessment year in the BLM State Office where the mining claims or sites are recorded, or the waiver cannot be granted by the BLM. (Example: To obtain a waiver for the assessment year 2012, which begins on September 1, 2011, you must qualify for and file for a waiver no later than September 1, 2011, in the proper BLM State Office.)
- 8. For all mining claims which require assessment work, you must record an affidavit of labor on or before the December 30th immediately following the filing of this waiver. For all other mining claims or sites waived, you must record a notice of intent to hold on or before the December 30th immediately following the filing of this waiver.
- 9. Mill and tunnel sites may also be listed on this waiver and be waived from payment of the maintenance fee. A notice of intent to hold for these sites is required to be filed by the December 30th following the filing of this waiver.



# UNITED STATES 575 DEPARTMENT OF THE INTERIOR BUREAU OF LAND MANAGEMENT

## MAINTENANCE FEE WAIVER CERTIFICATION

(Owner's Mailing Address)

(Continued on page 2)

FORM APPROVED OMB NO. 1004-0114
. Expires: October 31, 2016

50

SEE	INSTRUCTIONS	ON PAGE 2	
-----	--------------	-----------	--

<ol> <li>This small miner waiver is filed for the assessment year beginning on September 7. The undersigned and all related parties owned ten or fewer mining claims, mill, of America on September 1, 2014.</li> <li>The undersigned have performed the assessment work required by law for each the undersigned must file an affidavit of assessment work with the Bureau of Lat 7. The undersigned understand that if the assessment work obligation has not yet or a notice of intent to hold reciting this condition must be recorded by the December 7.</li> </ol>	nor tunnel sites located and maintained on Fedmining claim listed prior to filing this waiver and Management (BLM) by the December 30th come due under 30 U.S.C. 28 (for those claims ber 30th following the filing of this waiver	deral lands in the United States  and understand that by filing this form the following the filing of this waiver. In their first assessment year only),
<ol><li>The undersigned understand that mill and tunnel sites may also be listed on this intent to hold for these sites is required to be filed with the BLM by the December</li></ol>	waiver and be waived from payment of the major 30th following the filing of this waiver	aintenance fee, and that a notice of
<ol><li>The undersigned understand and acknowledge that pursuant to 43 U.S.C. 1212 a</li></ol>	and 18 U.S.C. 1001, the filing or recording of	a false, fictitious, or fraudulent
document with the BLM may result in a fine of up to \$250,000, a prison term no 7. The mining claims, mill or tunnel sites for which this waiver from payment of the	ot to exceed five years, or both	
CLAIM OR SITE NAME	BLM RECORD	DATION SERIAL NUMBER
Crossover	VAMO 411	+683
2.		
3.		
4.		
5.		
5.		
J.		
1.		
8.		
9.		
10.		
The owner(s) (claimants) of the above mining claims and sites are:		
Cambridge Claims and sites are:	Melben N Vilo	ona agent
Patricia Cook	Patricia Cook	only
(Owner's Name - Please Print)	(Owner's Sig	gnature)
3100 S. Whitehorse Pike #7 (Owner's Mailing Address)	Hammonton	(State) (Zip Code)
Robert J. Prity	Robert J	Patty
(Owner's Name - Please Print)	(Owner's Sig	mature)
PO BOX 814 25545 GHOSTTWN	Congress	
	Congress (City)	116 0332
(Owner's Mailing Address) Rd	(City)	(State) (Zip Code)
Melborn N Vrooman	Melburn NV	Looman PoA
(Owner's Name - Please Print)	cigent 100	MANUEL DALY POA
(Owner's Mailing Address)	(City)	(State) (Zip Code)
(Owner's Name - Please Print)	(Owner's Sig	gnature)

fm


(City)

(State)

(Zip Code)

(Owner's Name - Please Print)		-		(Owner's Si	gnature)	
(Omior o rightino a respectively)				41 × 18		
 (Owner's Mailing Address)		-	(City)		(State)	(Zip Code)
 			 			,
 (Owner's Name - Please Print)		<u>-</u>		(Owner's Si	gnature)	
 (Owner's Mailing Address)		<u>-</u>	(City)		(State)	(Zip Code)
		THE REAL PROP CO.	 		<b>به هم هم مد بد بد بد بد بد بد</b> غ	
 (Owner's Name - Please Print)	)			(Owner's S	ignature)	
 (Owner's Mailing Address)		_	 (Cíty)		(State)	(Zip Code
 (Owner's Name - Please Print	)			(Owner's S	ignature)	
(Owner's Mailing Address)			 (City)		(State)	(Zip Code

- 1. This certification is made under the provisions of 43 U.S.C. § 1744 and 30 U.S.C. §28-28k and the regulations thereunder (43 CFR Part 3830).
- 2. The claimant(s) must fill in the dates in paragraph 1 for the beginning and ending of the assessment year for which this waiver is sought.
- 3. The claimant(s) must fill in the date in paragraph 2 for the beginning of the assessment year for which this waiver is sought.
- 4. All claim and site names and BLM serial numbers must be listed for the mining claims, mill sites, and tunnel sites for which the waiver is sought.
- 5. All owners of the mining claims, mill sites, and tunnel sites and their addresses must be given.
- This waiver form must be signed by all the claimants or their designated agent, in original form. If an agent is designated, a notarized designation of agent, signed by all of the claimants with proper address given, must be submitted with this waiver.
- 7. This form must be filed no later than September 1st for the upcoming assessment year in the BLM State Office where the mining claims or sites are recorded, or the waiver cannot be granted by the BLM. (Example: To obtain a waiver for the assessment year 2012, which begins on September 1, 2011, you must qualify for and file for a waiver no later than September 1, 2011, in the proper BLM State Office.)
- 8. For all mining claims which require assessment work, you must record an affidavit of labor on or before the December 30th immediately following the filing of this waiver. For all other mining claims or sites waived, you must record a notice of intent to hold on or before the December 30th immediately following the filing of this waiver.
- 9. Mill and tunnel sites may also be listed on this waiver and be waived from payment of the maintenance fee. A notice of intent to hold for these sites is required to be filed by the December 30th following the filing of this waiver.



# DEPARTMENT OF THE INTERIOR **BUREAU OF LAND MANAGEMENT**

#### MAINTENANCE FEE WAIVER CERTIFICATION

FORM APPROVED OMB NO. 1004-0114 Expires: October 31, 2016

SFF	INSTRI	ICTIONS	ON PA	GF 2

This small miner waiver is filed for the assessment year beginning on September 1, 30/4 and ending on September 1, 30/5

90

The undersigned and all related parties owned ten or fewer mining claims, mill, or tunnel sites located and maintained on Federal lands in the United States of America on September 1, 2014.

3. The undersigned have performed the assessment work required by law for each mining claim listed prior to filing this waiver and understand that by filing this form,

the undersigned must file an affidavit of assessment work with the Bureau of Land Management (BLM) by the December 30th following the filing of this waiver.

4. The undersigned understand that if the assessment work obligation has not yet come due under 30 U.S.C. 28 (for those claims in their first assessment year only), a notice of intent to hold reciting this condition must be recorded by the December 30th following the filing of this waiver.

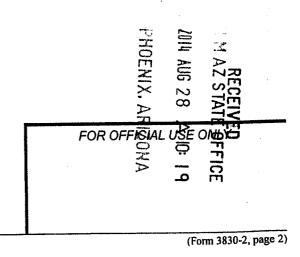
5. The undersigned understand that mill and tunnel sites may also be listed on this waiver and be waived from payment of the maintenance fee, and that a notice of intent to hold for these sites is required to be filed with the BLM by the December 30th following the filing of this waiver.

6. The undersigned understand and acknowledge that pursuant to 43 U.S.C. 1212 and 18 U.S.C. 1001, the filing or recording of a false, fictitious, or fraudulent

CLAIM OR SITE N	IAME		BLM RE	CORDATION SERIA	L NUMBER
1. Crossover			Ame a	+14683	
3.					-
4.					
5.					
6.	***************************************				
7.					
8.				-	TT
9.					
10.					
The owner(s) (claimants) of the above mining claims and site  Patricia Cook  (Owner's Name - Please Print)	es are:	Pat	TICIA Co	OK er's Signature)	agent
3100 S. Whitehouse Pr (Owner's Mailing Address)	ke#7	Han	monton (City)	(State)	08037 (Zip Code)
Robert J. Prit	4	T	Robert:	T Pritty	agent
Po Box (Owner's Name - Please Print) (Owner's Mailing Address)		p.		er's Signature)  A Z (State)	85332 (Zip Code)
(Owner's Name - Please Print)	ooman	m	elburn N cigention	Vicoman DA	POA TY POA
(Owner's Mailing Address)			(City)	(State)	(Zip Code)
(Owner's Name - Please Print)			(Own	er's Signature)	***************************************
(Owner's Mailing Address)			(City)	(State)	(Zip Code)

		e i sagra da katilita		in the second
(Owner's Name - Please Print)			(Owner's Signature)	
*	÷ .			
(Owner's Mailing Address)		(City)	(State)	(Zip Code)
			No. 100. 200. 100. 100. 100. 100. 100. 100	
(Owner's Name - Please Print)	<u> </u>		(Owner's Signature)	en de la companya de
(Owner's Mailing Address)	<del>-</del>	(City)	(State)	(Zip Code)
(Owner's Name - Please Print)			(Owner's Signature)	
		(0:1)	(State)	(Zip Code)
(Owner's Mailing Address)		(City)	(State)	(Zip Code)
		~~~~~~~~~~~~~~~~		
(Owner's Name - Please Print)			(Owner's Signature)	
	(Owner's Name - Please Print) (Owner's Mailing Address)	(Owner's Mailing Address) (Owner's Name - Please Print) (Owner's Mailing Address) (Owner's Name - Please Print)	(Owner's Name - Please Print) (Owner's Mailing Address) (Owner's Name - Please Print) (Owner's Mailing Address) (City) (Owner's Name - Please Print)	(Owner's Name - Please Print) (Owner's Mailing Address) (Owner's Name - Please Print) (Owner's Name - Please Print) (Owner's Mailing Address) (City) (State) (Owner's Signature) (Owner's Name - Please Print) (Owner's Signature)

- 1. This certification is made under the provisions of 43 U.S.C. § 1744 and 30 U.S.C. §28-28k and the regulations thereunder (43 CFR Part 3830).
- 2. The claimant(s) must fill in the dates in paragraph 1 for the beginning and ending of the assessment year for which this waiver is sought.
- 3. The claimant(s) must fill in the date in paragraph 2 for the beginning of the assessment year for which this waiver is sought.
- 4. All claim and site names and BLM serial numbers must be listed for the mining claims, mill sites, and tunnel sites for which the waiver is sought.
- 5. All owners of the mining claims, mill sites, and tunnel sites and their addresses must be given.
- 6. This waiver form must be signed by all the claimants or their designated agent, in original form. If an agent is designated, a notarized designation of agent, signed by all of the claimants with proper address given, must be submitted with this waiver.
- 7. This form must be filed no later than September 1st for the upcoming assessment year in the BLM State Office where the mining claims or sites are recorded, or the waiver cannot be granted by the BLM. (Example: To obtain a waiver for the assessment year 2012, which begins on September 1, 2011, you must qualify for and file for a waiver no later than September 1, 2011, in the proper BLM State Office.)
- 8. For all mining claims which require assessment work, you must record an affidavit of labor on or before the December 30th immediately following the filing of this waiver. For all other mining claims or sites waived, you must record a notice of intent to hold on or before the December 30th immediately following the filing of this waiver.
- 9. Mill and tunnel sites may also be listed on this waiver and be waived from payment of the maintenance fee. A notice of intent to hold for these sites is required to be filed by the December 30th following the filing of this waiver.



UNITED STATES DEPARTMENT OF THE INTERIOR

BUREAU OF LAND MANAGEMENT MAINTENANCE FEE WAIVER CERTIFICATION

FORM APPROVED OMB NO. 1004-0114

Expires: October 31, 2016

SEE INSTRUCTIONS ON PAGE 2 90

1.	This small miner waiver is filed for the assessment year beginning on September 1.30111
2	The undersigned and all related parties award to a see Segment year beginning on September 1, 2014 and ending on September 1, 2015
4.	the undersigned and all related parties owned ten or fewer mining claims, mill, or tunnel cites leasted and all related parties owned ten or fewer mining claims, mill, or tunnel cites leasted and all related parties owned ten or fewer mining claims.
	The undersigned and all related parties owned ten or fewer mining claims, mill, or tunnel sites located and maintained on Federal lands in the United States of America on September 1, 2014
	of Afficiated on September 12014

The undersigned have performed the assessment work required by law for each mining claim listed prior to filing this waiver and understand that by filing this form, the undersigned must file an affidavit of assessment work with the Bureau of Land Management (BLM) by the December 30th following the filing of this waiver.

The undersigned understand that if the assessment work obligation has not yet come due under 30 U.S.C. 28 (for those claims in their first assessment year only), a notice of intent to hold reciting this condition must be recorded by the December 30th following the filing of this waiver.

The undersigned understand that mill and tunnel sites may also be listed on this waiver and be waived from payment of the maintenance fee, and that a notice of intent to hold for these sites is required to be filed with the BLM by the December 30th following the filing of this waiver.

The undersigned understand and acknowledge that pursuant to 43 U.S.C. 1212 and 18 U.S.C. 1001, the filing or recording of a false, fictitious, or fraudulent document with the BLM may result in a fine of up to \$250,000, a prison term not to exceed five years, or both.

7. The mining claims, mill or tunnel sites for which this waiver from payment of the maintenance fees is requested are:

				requested are		
	CLAIM OR SITE	NAME		BLM I	RECORDATION SERI	AL NUMBER
1. Devil	s Nest AU2		V	AMC	358837	The same of the sa
2. Devil	s Nest AUIO			AMC	358838	
3. Devil	Nest AUII			AMO	358839	
4. Devils	Nest AUI			MAIR	250031	
5. END.R	1/1/			1.010	112/01/25	
6. 1 hatts	NICE		/	TIVIC	7-20135 1100 FI	
7.	70100		/	TIME	403516	
8.						
9.				-		
10.						
The owner(s) (claimar	nts) of the above mining claims and sit	tes are:				
					(,	
Melburr	(Owner's Name - Please Print)		Mal	Luna	NUMOMA vner's Signature) A2	
0 .	(Owner's Name - Please Print)		- ife	(0)	vner's Signature)	~
POBOX 81	4		Concer		10	
•	(Owner's Mailing Address)	TO BE AND DESCRIPTION OF THE PARTY OF THE PA	() (Cir	ty)	(State)	(Zip Code)
						(21p code)
	(Owner's Name - Please Print)	The second section is the second seco		(0)	vner's Signature)	
				(0)	viici s Signature)	
-27	(Owner's Mailing Address)		(Cit	v)	(State)	(7:- C- 1-)
					(State)	(Zip Code)
(R)						
Party Party	(Owner's Name - Please Print)			(Ov	/ner's Signature)	
	(Owner's Mailing Address)		(Cit	y)	(State)	(Zip Code)
14.5	<u>C</u> ,					
And the second s	(Owner's Name - Please Print)			(Ow	mer's Signature)	
		Market Section	Marie Comment of the		,	
Continued 2	(Owner's Mailing Address)	Married Company of the	(City	/)	(State)	(Zip Code)
Continued on page 2)		OLF IJ	4.014			
		BY: IM	NATURE OF THE PARTY OF THE PART			NWV 9/23/2

(Owner's Name - Please Print)		(Owner's Signatu	ure)	
(Owner's Name - Hoase Time)				
	(City)		(State)	(Zip Code)
(Owner's Mailing Address)	(Ony)			
		• •		
		(Owner's Signati	ure)	
(Owner's Name - Please Print)		(Owner o organic		
			(04-4-)	(Zin Code)
(Owner's Mailing Address)	(City)		(State)	(Zip Code)
(Owner's Name - Please Print)		(Owner's Signat	ure)	
(
(Owner's Mailing Address)	(City)		(State)	(Zip Code)
(Owner's iviating Address)				
(Owner's Name - Please Print)		(Owner's Signat	ure)	
(Owner 3 Name - Floure Francy)				
	(City)		(State)	(Zip Code)
(Owner's Mailing Address)	(Ohy)			
18 U.S.C. 1001 and 43 U.S.C. 1212 make it a crime for any person knowingly	and willfully to make to an	y department or ag	gency of the U	Jnited States an
false, fictitious or fraudulent statements or representations as to any matter wit	hin its jurisdiction.			
INSTRU	CTIONS		442 OFD D	2020)
This certification is made under the provisions of 43 U.S.C. § 1744 and 30 U	J.S.C. §28-28k and the regul	lations thereunder	(43 CFR Part	: 383U). t
				j.
The claimant(s) must fill in the dates in paragraph 1 for the beginning and of the The claimant(s) must fill in the date in paragraph 2 for the beginning of the All claim and site names and BLM serial numbers must be listed for the minute of the state	ing claims mill sites and to	innel sites for which	ch the waiver	is sought.
All claim and site names and BEN serial indirect most serial fall owners of the mining claims, mill sites, and tunnel sites and their address. This waiver form must be signed by all the claimants or their designated age	ent, in original form, If an ag	gent is designated,	a notarized d	esignation of
		Office where the	mining claim	s or sites are
was and a sthe waiver cannot be granted by the BLM. (Example: 10 obtain	S Mainel for the appearment	L JOHL LOID, MINE	begins on Se	ptember 1, 201
			th immediate	ly tollowing the
 For all mining claims which require assessment work, you must record an all filing of this waiver. For all other mining claims or sites waived, you must re 	ecord a notice of intent to he	old on or before the	e December 3	10th immediate
Mill and tunnel sites may also be listed on this waiver and be waived from p	payment of the maintenance	tee. A notice of in	tent to noid to	or these sites is
at the state of the waiver	•			

FOR OFFICIAL USE ON

required to be filed by the December 30th following the filing of this waiver.

UNITED STATES DEPARTMENT OF THE INTERIOR BUREAU OF LAND MANAGEMENT

MAINTENANCE FEE WAIVER CERTIFICATION

FORM APPROVED OMB NO. 1004-0114 Expires: October 31, 2016

SEE INSTRUCTIONS ON PAGE 2		50
----------------------------	--	----

1 This was a second of the sec	
1. This small miner waiver is filed for the assessment year beginning on September. The understand and all related parties award to a september of the septemb	12014 and ending on September 1,2015.
2. The undersigned and all related parties owned ten or fewer mining claims, mill, of America on September 1, 2014.	or tunnel sites located and maintained on Federal lands in the United States
3. The undersigned have performed the assessment work required by law for a	
3. The undersigned have performed the assessment work required by law for each not the undersigned must file an affidavit of assessment work with the Bureau of Landa. The undersigned understand that if the assessment work while the landau of Land	nining claim listed prior to filing this waiver and understand that by filing this form,
4. The undersigned understand that if the assessment work obligation has not yet co	when due under 30 LLS C. 28 (for those plains in their Continue of this waiver.
a notice of intent to hold reciting this condition must be recorded by the December	er 30th following the filing of this waiver
3. The undersigned understand that mill and tunnel sites may also be listed on this v	valver and he waived from payment of the maintenance for and that a nation of
micht to hold for these sites is required to be filed with the BLM by the Decembe	tr 30th following the filing of this waiver
of the undersigned understand and acknowledge that pursuant to 43 U.S.C. 1212 ar	ad 18 U.S.C. 1001 the filing or recording of a folia facilities and for the
accument with the BEW may result in a line of up to \$250 000, a prison ferm not	to exceed five years, or both
7. The mining claims, mill or tunnel sites for which this waiver from payment of the	e maintenance fees is requested are:
CLAIM OR SITE NAME	DIA A DECORPO (WAS A CORPORATE OF A
1 V- II DI	BLM RECORDATION SERIAL NUMBER
· De Vault Placers	MAMC 414684
2. Fletchers Gold	AMC 414685
3. Fletchers Gold Ext	AMC 44/10860
4. VIVA GOLD	ANIC HILLS
5. COUGHR RUM	1610 21610nB
6. TIKKER CITTED	11MC 344 108
7-4-11-11-11-11-11-11-11-11-11-11-11-11-1	17/VIC 345 233
1 HAIS NICE #2	AMC 403518
8.	1100 100 510
9.	
10.	
The owner(s) (claimants) of the above mining claims and sites are:	
c, comments and sites are.	
Dhalt D. H.	211
Robert J Pritty	Robert J. Prity (Owner's Signature)
(Owner's Name - Please Print)	(Owner's Signature)
POBOX814 25545 S. Ghosttwn	(Owner's Signature)
TO STORTING TWM	Congress AZ 85332
(Owner's Mailing Address)	(City) (State) (Zip Code)
20.	(Lip code)
	molbress al Vivoman
(Owner's Name - Please Print)	GOINT COmmercia Climature ANTIL Pap

(Owner's Mailing Address) (City) (State) (Zip Code) (Owner's Name - Please Print) (Owner's Signature) (Owner's Mailing Address) (City) (State) (Zip Code)

(Owner's Name - Please Print) (Owner's Signature) (Owner's Mailing Address)

(City)

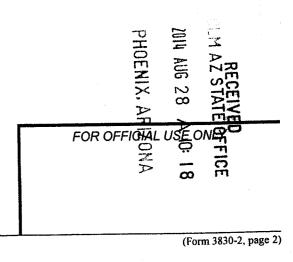
(Continued on page 2)

(Zip Code)

(State)

(Owner's Name - Please Print)		(Owner	r's Signature)
(0,,,,,,,,,,,,,,,,,,,,,,,,,,,,,,,,,,,,,			
(Owner's Mailing Address)		(City)	(State) (Zip Code)
(Owner's Name - Please Print)	-	(Owner	r's Signature)
(Owner's Mailing Address)		(City)	(State) (Zip Code)
(Owner's Name - Please Print)		(Owne	r's Signature)
(Owner's Mailing Address)		(City)	(State) (Zip Code)
(Owner's Name - Please Print)		(Owne	r's Signature)
(Owner's Mailing Address)		(City)	(State) (Zip Code)

- 1. This certification is made under the provisions of 43 U.S.C. § 1744 and 30 U.S.C. §28-28k and the regulations thereunder (43 CFR Part 3830).
- 2. The claimant(s) must fill in the dates in paragraph 1 for the beginning and ending of the assessment year for which this waiver is sought.
- 3. The claimant(s) must fill in the date in paragraph 2 for the beginning of the assessment year for which this waiver is sought.
- 4. All claim and site names and BLM serial numbers must be listed for the mining claims, mill sites, and tunnel sites for which the waiver is sought.
- 5. All owners of the mining claims, mill sites, and tunnel sites and their addresses must be given.
- 6. This waiver form must be signed by all the claimants or their designated agent, in original form. If an agent is designated, a notarized designation of agent, signed by all of the claimants with proper address given, must be submitted with this waiver.
- 7. This form must be filed no later than September 1st for the upcoming assessment year in the BLM State Office where the mining claims or sites are recorded, or the waiver cannot be granted by the BLM. (Example: To obtain a waiver for the assessment year 2012, which begins on September 1, 2011, you must qualify for and file for a waiver no later than September 1, 2011, in the proper BLM State Office.)
- 8. For all mining claims which require assessment work, you must record an affidavit of labor on or before the December 30th immediately following the filing of this waiver. For all other mining claims or sites waived, you must record a notice of intent to hold on or before the December 30th immediately following the filing of this waiver.
- 9. Mill and tunnel sites may also be listed on this waiver and be waived from payment of the maintenance fee. A notice of intent to hold for these sites is required to be filed by the December 30th following the filing of this waiver.



UNITED STATES DEPARTMENT OF THE INTERIOR BUREAU OF LAND MANAGEMENT

MAINTENANCE FEE WAIVER CERTIFICATION

FORM APPROVED OMB NO. 1004-0114 Expires: October 31, 2016

SEE	INSTRUCTIO	NS ON	PAGE	2
-----	------------	-------	------	---

This small miner waiver is filed for the assessment year beginning on September 1,2014 and ending on September 1,2015 The undersigned and all related parties owned ten or fewer mining claims, mill, or tunnel sites located and maintained on Federal lands in the United States of America on September 1, 2014.

The undersigned have performed the assessment work required by law for each mining claim listed prior to filing this waiver and understand that by filing this form,

the undersigned must file an affidavit of assessment work with the Bureau of Land Management (BLM) by the December 30th following the filing of this waiver.

The undersigned understand that if the assessment work obligation has not yet come due under 30 U.S.C. 28 (for those claims in their first assessment year only), a notice of intent to hold reciting this condition must be recorded by the December 30th following the filing of this waiver.


The undersigned understand that mill and tunnel sites may also be listed on this waiver and be waived from payment of the maintenance fee, and that a notice of intent to hold for these sites is required to be filed with the BLM by the December 30th following the filing of this waiver.

The undersigned understand and acknowledge that pursuant to 43 U.S.C. 1212 and 18 U.S.C. 1001, the filing or recording of a false, fictitious, or fraudulent

ode)
ode)
OA
32 ode)
nly
- · · · · · · · · · · · · · · · · · · ·
BER
3

 (Owner's Name - Plea	ase Print)			_				(Ow	ner's Sign	ature)	
(0),,,,,,,,,,,,,,,,,,,,,,,,,,,,,,,,,,,,											
(Owner's Mailing A	ddress)				,		(City)		 -	(State)	(Zip Cod
								(0	ner's Sign	phire)	
(Owner's Name - Ple	ase Print)							(OW	ner 2 2 ign	aturc)	
i salah s						29.53			·	484	/7:- O-
(Owner's Mailing A	ddress)						(City)			(State)	(Zip Co
(Owner's Name - Ple	ase Print)				. <u> </u>			(Ow	mer's Sign	ature)	
 (Owner's Mailing	Address)		·				(City)			(State)	(Zip Co
 Course a series.						,			_ ~ _ = = = =		
 (Owner's Name - Ple	ase Print))						(Ov	mer's Sign	ature)	
										(01-1-1)	(7in Co
 (Owner's Mailing	Address)			-			(City)			(State)	(Zip Co

- 1. This certification is made under the provisions of 43 U.S.C. § 1744 and 30 U.S.C. §28-28k and the regulations thereunder (43 CFR Part 3830).
- 2. The claimant(s) must fill in the dates in paragraph 1 for the beginning and ending of the assessment year for which this waiver is sought.
- 3. The claimant(s) must fill in the date in paragraph 2 for the beginning of the assessment year for which this waiver is sought.
- 4. All claim and site names and BLM serial numbers must be listed for the mining claims, mill sites, and tunnel sites for which the waiver is sought.
- 5. All owners of the mining claims, mill sites, and tunnel sites and their addresses must be given.
- 6. This waiver form must be signed by all the claimants or their designated agent, in original form. If an agent is designated, a notarized designation of agent, signed by all of the claimants with proper address given, must be submitted with this waiver.
- 7. This form must be filed no later than September 1st for the upcoming assessment year in the BLM State Office where the mining claims or sites are recorded, or the waiver cannot be granted by the BLM. (Example: To obtain a waiver for the assessment year 2012, which begins on September 1, 2011, you must qualify for and file for a waiver no later than September 1, 2011, in the proper BLM State Office.)
- 8. For all mining claims which require assessment work, you must record an affidavit of labor on or before the December 30th immediately following the filing of this waiver. For all other mining claims or sites waived, you must record a notice of intent to hold on or before the December 30th immediately following the filing of this waiver.
- 9. Mill and tunnel sites may also be listed on this waiver and be waived from payment of the maintenance fee. A notice of intent to hold for these sites is required to be filed by the December 30th following the filing of this waiver.



NOTICE OF INTENTION TO HOLD MINING CLAIMS/SITES When Recorded Return Document to: INCLVR com an Po Box 814 Congress A2 85332	BLM Date Stamp	PHOENIX. A	2014 AUG 27	RECE!
Check here if this is a change of address. Telephone: +80-399-5805 E-mail Address VRo 700 Yahoo Com		ARIZONA	P 2: 32	VED TE OFFICE
I (We) intend to hold the claims(s) and/or site(s) listed below for the cale file a Notice of Intent to Hold in the county where the claim (s) is located. Reason for filing a Notice of Intent to Hold instead of an assessment wor Maintenance fee was paid to maintain claim(s) during this assessment will or tunnel sites. Claim(s) was located during the current assessment year. BLM has deferred assessment work (attach copy of decision granting deferment including date petition was filed.)	k filing (check one): ent year.			


Line No.	AMC NUMBER	CLAIM/SITE NAME	COUNTY RECORDER DATA (If available)	TWP	RNG	SEC
1 /	426135	END RUN	B 4996 P. 757	ION	5W	
2			1110 11. 10	10/1	WC	36
3						
4	2 1					
5						
6						
7						
8						
9						
10						

Two Sided Document

Form: MCF110 Revised Jan.2006 Page 1 of 2

Roton

NOTICE OF INTENTION TO HOLD MINING CLAIMS/SITES page 2



1. State of Arizona, County of	
Malhan N V	Rooman
	Ghost town Rd
3. Reside at (Address)	As Court 47 7in 8533 Z being duly sworn, depose and
City Congress County Vava	Oai State AZ Zip 8533Z being duly sworn, depose and ethan eighteen years of age, that all of the facts set forth in this facts. Sc. 1001 pertaining to the filling of false, fictitious, or fraudulent of 18 U.S.C. 1001 pertaining to the filling of false, information and belief.
	e than eighteen years of age, that all of the lacts set lotter in the filling of false, fictitious, or fraudulent f 18 U.S.C. 1001 pertaining to the filling of false, fictitious, or fraudulent correct according to the best of my knowledge, information and belief.
notice, subject to the provisions and permanents with the United States, are true and	f 18 U.S.C. 1001 pertaining to the filling of laise, licitalists, or water f 18 U.S.C. 1001 pertaining to the best of my knowledge, information and belief.
Statement and a bound in	tems 1-3 above).
4. Owner's name and address (If not shown in I	letila 1.0 das 1.7.
5. Dated: 8/16/14 Signature:	Tolkurn N Vrooman
5. Dated: Offer Signature.	1
	No. of Claims:/ x \$10 =/O
Bureau of Land Management	Check No: Init 5C
Arizona State Office	2114530
www.az.blm.gov	Receipt No.: 3//4530
	For BLM Use Only

Form: MCF110 Revised Jan. 2006 Page 2 of 2 Send To:

NOTICE OF INTENTION TO HOLD MINING CLAIMS/SITES When Recorded Return Document to: Patricia Stein metz Po Box 953 Congress AZ 85332 Check here if this is a change of address. Telephone: 480-399-5806	BLM Date Stamp	PHOENIX, ARIZON	2014 AUG 27 P 2:	M AZ STATE OFF
E-mail Address		2	2	A
I (We) intend to hold the claims(s) and/or site(s) listed below for the file a Notice of Intent to Hold in the county where the claim (s) is loc Reason for filing a Notice of Intent to Hold instead of an assessment Maintenance fee was paid to maintain claim(s) during this assessment of the country of the claim (s) during this assessment.		i¶iend I (Wo	e) have	∍ filed or

Claim(s) was located during the current assessment year.

BLM has deferred assessment work (attach copy of decision granting deferment, or pending petition for deferment including date petition was filed.)

,	-					
Line No.	AMC NUMBER	CLAIM/SITE NAME	COUNTY RECORDER DATA (If available)	TWP	RNG	SEC
1	426136	First Forty		9N	14.0/	10
2	426 37	Second Forty		9N	1110	18
3	426139	Little Weaver		9N	TVV	18
4	426141	Red Twister			5W	24
5	426142	Twisted Sister		JON	5 W	25
6	426138	Indian Creek North		ION	5W	25
7 1	426140	Red Metal		ION	5W	25
	426134	East-twenty		ION	5W	25
9		ivelity		911	4W	18
10						
			5771	A sollar hos		

Two Sided Document

Form: MCF110
AUG 2 9 20 Revised Jan.2006
Page 1 of 2


NOTICE OF INTENTION TO HOLD MINING CLAIMS/S page 2	ITES
	BLM Date
	Date Stamp AND AND AND AND AND AND AND AN
	HOENIX, ARIZONA
	ZON ZON
1. State of Arizona, County of Yavapai	
2.1 (Name) Patricia Stellamen	
3. Reside at (Address)	tate <u>A2</u> Zip 85332 being duly sworn, depose and eighteen years of age, that all of the facts set forth in this
say that I am a citizen of the United States, more trial notice, subject to the provisions and penalties of 18 U. statements with the United States, are true and correct	S.C. 1001 pertaining to the filing of false, fictitious, or frauduler s.C. 1001 pertaining to the filing of false, fictitious, or frauduler taccording to the best of my knowledge, information and belief
4. Owner's name and address (If not shown in Items 1	-3 above).
5. Dated: 8 17 2014 Signature:	icia Steinmetz
	No. of Claims: $8 \times 10 = 80$
Bureau of Land Management Arizona State Office	Check No: C Init. SC
www.az.blm.gov	Receipt No.: 3//4530
	For BLM Use Only

When Recorded Return Document to: Melburn N VRosman
PO Box 214
Congress, AZ 85332
Check here is this is a change of address.
Telephone: 480 - 399 5805
E-mail address: VRO 78 @ Yahavi Cow

AF	FIDA	VIT OF PERF	ORMANCE OF ANNUAL W	ORK .			Charles and the Control of the Contr
						2	8
1. \$	State	of Arizona, Co	unty of Vavapa	ss:	DIM	HOENIX, ARIZONA	M AZ STAI
2. I	(Nam	ne) Me	unty of Yavapai	man	BLM Date	N. X	REC Z S
3. 1	Reside	e at (Address)	PO BOX 814		Stamp	AR -	AN AN
	***************************************					170	000
City	v_C	ongress	County Ya 32 being duly sworn, depart that all of the facts set for	Vapai		> \(\times \)	STATE OFFICE
Sta	te AZ	zip 853	32 being duly sworn, der	nose and say that I am a	nitiman at the tri		
115	11	101 Mariaimina	An Alas Elizabeth	and annountly outly	or to the provisio	os and ben	ISITIAC OF 18
cor	rect a	ccording to the	to the filing of false, fictitious best of my knowledge, inforddress (If not shown in Items	s, or fraudulent statemen mation and belief	ts with the United	States, an	e true and
4. (wner	s name and a	ddress (If not shown in Items	s 1-3 above)W [lliam P	Kirk	er minde
-		195	Rainbow Road	LIVINGSTON	TexA	5 77	7339
5. T	hat I a	am personally	acquainted with the mining a	laine(a) The			
			, contract of the	gaous group of claims, its	stea on this docu	ment, are s	and at the
<u></u> /	Nea	Ver	_ (optional) Mining District; _	yavapai	County	, Arizona.	
	Line No.	AMC NUMBER	CLAIM/SITE NAME	COUNTY RECORDER DATA (If available)		RNG	SEC
-	1	403598			1014	400	30
-	2	403599	74.00		ION	460	30
-	3	405743	Flight Deck	B. 4796 P.1	39 9N	400	8
1	4		,				
	5						
	6					***************************************	

Form: MCF108 Revised Jan. 2006 Page 1 of 2





		Same of the Control							
				BLM Date		¥	201	garages	
				Stamp	ar Ay Av	OEN	A I	1 AZ	
						HOENIX, ARIZ	AUG 27	STA	
						RIZC	U		
7				Village S.A.	Aug de est	ONA	m m	#10E	
8						a jak	* + ·	ter e e	
9	i i					12.5			
10	111		4.5		-				
a contiguous group of claims for the benefit of all, not including the location work. 7. That the following persons were employed to perform the work and improvements described herein: Mel Vroman, Paul Kirkemindi, Justin Smith, John Barrett 8. That the work and improvements performed were: Claim Improvements, Roads Access, Security									
9. Dated: 8/27/14 Signature: Melburn N Vrooman Melburn N Vrooms SUBSCRIBED AND SWORN TO before me, a Notary Public, this 27th day of Angust 20 14									
		•	y Public, this _	<u> </u>	day of the	1943	1 20		
By: Melburn Voorvon Notary Public JAIME ROGOZINSKI Notary Public - Arizona Maricopa County My Commission Expires									
Notary	Public						Notary P Maric	ublic - Ariz opa Count	, [
•	\ \ \ \ \ \ \ \ \ \ \ \ \ \ \ \ \ \ \	November 15	, 2017				Votary P Maric Ny Comr	ublic - Ariz opa Count	pires

Form: MCF108 Revised Jan. 2006 Page 2 of 2

When	Recorded Ret	urn Document to:					4146
	el VROOM	lan					
PC	TEN A						
	ngress	85332					
Talant	neck here is th	is is a change of address.					
Telepho		0-399-5805					
E-mail	address:				••		
AFFIDA	VIT OF PER	FORMANCE OF ANNUAL V	VORK				
1. State	of Arizona, Co	ounty of Vavapai		1		70	20
2. I (Nar		11	SS:	BLM Date		HOENIX, ARIZON	= 3
		7.00/0/	de	Stam			AZ AZ
o. Resig	le at (Address	1 PO BOX 814				\geq	2 50
							J AN
City	Congres	County	6460			17	
a. A	2 0500	1 1		and the second second	in agramma in the end of the energy arrange and		ATE OFF
eighteen	Zzip <u>8533</u>	being duly sworn, de and that all of the facts set f	pose and say that I ar	n a citize	en of the Ur	J C	w c
U.S.C. 1	001 pertaining	to the filing of foles 5-44	orar in and amuavit, St	bject to	the provisio	ns and per	nalties of 18
COLLECT 9	CCOrdina to the	a hact of my lemmaded a	The state of the s	CHICA MAICH	rule United	i States ar	e true and
	- Harrio di la c	address (ii flot snown in Item	IS 1-3 above) F	ward	C Hust	ina O	ind
Kat	hleen At	Justing 11805 A	venida Sivarta	San	Diana	(B 0	2818
J. FIICH I	ann bersonam	acquainted with the					
expense	of the owner(s	acquainted with the mining s) of said claim(s). Said conti	ciaim(s). The work and quous group of claims	improve	ements wer	e made by	and at the
Wear			· 9 up or ciairiis	, iisted O	n inis docui	ment, are s	situated in th
		(optional) Mining District;	Yavapai		County	, Arizona.	
Line	AMC NUMBER	CLAIM/SITE NAME	COUNTY RECORD	ER		Ţ.	
No.			DATA (If available)		TWP	RNG	SEC
1	412210	Badger	B4835 P. 800		121	.	+
			- 1	0,401	13N	lw	21
2	414687	OH My Gold	B 4870 P9	28	10 N	HW	18
3	414688	Red Flats Top	- 1	10			
				724	10 N	HW	18
4	414689	Rocky Gulch	B 4870 F	1927	101V	yw	18
5	414690	The Rusty Pick	0.10.	2			
6	4146911	: 1//		1926	10N	44	18
0	117071	Upper Andelope EAS	1 B4870 P.	929	10N	4W	17
		,	,			Form. MCI	

Form: MCF108
Revised Jan. 2006
Page 1 of 2

7 414 692 Upper Anlelope West B, 4870 P, 930 16 N 4W 17 8 9 10 10 S. That between the dates starting at 12 o'clock noon on September 1, 20 13 and ending at 12 o'clock noon on September 1, 20 14 at least \$ 18.58 dollars worth of work and improvements were done and perform upon said claim(s) or upon one or more of a contiguous group of claims for the benefit of all, not including the location work. 7. That the following persons were employed to perform the work and improvements described herein: Nel Vroman Tohn Barett Justin Smith Dave Repin 3. That the work and improvements performed were: P. Dated: \$\frac{\beta114}{\beta114}}\$ Signature: \textit{Melburn N Vrooman Melburn N Vrooman Melburn N Vrooman Markeps County Wish Commission Expires November 25, 2017 Notary Public Notary Public No. of Claims: \textit{7 x \ \signatures} x \ \signatures \textit{10 - To} Check \ \textit{No.: \textit{21 \ \frac{14}{530}} \ 50 - \textit{70 - \textit{50 \						BLM Date Stamp		HOENIX, ARIZONA	RECEIN AZ STAT	
9 10 3. That between the dates starting at 12 o'clock noon on September 1, 20 13 and ending at 12 o'clock noon on September 1, 20 14 at least \$ 18.58 dollars worth of work and improvements were done and perform upon said claim(s) or upon one or more of a contiguous group of claims for the benefit of all, wholly or partly outside a contiguous group of claims for the benefit of all, not including the location work. 7. That the following persons were employed to perform the work and improvements described herein: Net Vrooman Tohn Barett Justin Smith Daye Repin 3. That the work and improvements performed were: Rads to Claim Chaim Improvements. 9. Dated: \$ 21/4 Signature: Melburn N Vrooman Melburn N Vrooman Subscribed herein: By: Vally Volume 1 Signature: Melburn N Vrooman Melburn N Vrooman Makeropa County My Commission Expires Notary Public Artson Makeropa County My Commission Expires November 25, 2017 No. of Claims: 7 x \$10 = 70 Check No.: CC Init. SC Receipt No.: 3/1 4530	7	414 692	Upper Anlel	ope West	B, 4870	P. 930	16 N	4W	17	
3. That between the dates starting at 12 o'clock noon on September 1, 20 13 and ending at 12 o'clock noon on September 1, 20 14 at least \$ 18.58 dollars worth of work and improvements were done and perform upon said claim(s) or upon one or more of a contiguous group of claims for the benefit of all, wholly or partly outsid a contiguous group of claims for the benefit of all, not including the location work. 7. That the following persons were employed to perform the work and improvements described herein: Nel VROOMAN Tohn Barett Systin Smith Dayle Repin 3. That the work and improvements performed were: Roads to Claim Claim Improvements 9. Dated: \$ \frac{1}{3}\frac{1}{14}\] Signature: Melburn N VROOMAN Malburn A VROOMAN Malburn A VIOLENTA MALBURN MALBU								· ·		
3. That between the dates starting at 12 o'clock noon on September 1, 20 13 and ending at 12 o'clock noon on September 1, 20 14 at least \$ 18.58 dollars worth of work and improvements were done and perform upon said claim(s) or upon one or more of a contiguous group of claims for the benefit of all, wholly or partly outside a contiguous group of claims for the benefit of all, wholly or partly outside a contiguous group of claims for the benefit of all, wholly or partly outside a contiguous group of claims for the benefit of all, wholly or partly outside a contiguous group of claims for the benefit of all, wholly or partly outside a contiguous group of claims for the benefit of all, wholly or partly outside a contiguous group of claims for the benefit of all, wholly or partly outside a contiguous group of claims for the benefit of all, wholly or partly outside a contiguous group of claims for the benefit of all, wholly or partly outside a contiguous group of claims for the benefit of all, wholly or partly outside a contiguous group of claims for the benefit of all, wholly or partly outside a contiguous group of claims for the benefit of all, wholly or partly outside a contiguous group of claims for the benefit of all, wholly or partly outside and improvements described herein: Net VROOMAN Tohn Barett Justin Smith Days Indian				·						
SUBSCRIBED AND SWORN TO before me, a Notary Public, this 27 day of August 20 III By: Notary Public - Arizona Maricopa County My Commission Expires November 25, 2017 No. of Claims: 7 x \$10 = 70 Check No.: CC Init. SC Receipt No.: 3/1 4530	a contiguer. That t	nous group on the following polypoons	f claims for the be persons were emp an Tohn	nefit of all, not in ployed to perform Barrett J	n the work are	ocation work			Impro men	- - ve 75
By: McLourn Vrbonan Notary Public Maricopa County My Commission Expires November 25, 2017 No. of Claims: 7 x \$10 = 70 Check No.: CC Init. SC Receipt No.: 3/1 4530	9. Dated	: 8/27/14	Signature: _/	Melburn N	' Vrooma	n m		NV	oomar	<u></u>
Notary Public Notary Public Notary Public Notary Public - Arizona Maricopa County My Commission Expires November 25, 2017 No. of Claims: 7 x \$10 = 70 Check No.: CC Init. SC Receipt No.: 3/1 4530	SUBSC	RIBED AND	SWORN TO before	re me, a Notary	Public, this _	21.	day of TW	1945T 2	20 17	
No. of Claims: 7 x \$10 = 70 Bureau of Land Management Arizona State Office www.az.blm.gov No. of Claims: 7 x \$10 = 70 Check No.: CC Init. SC Receipt No.: 3/1 4530	Notary I		rn Vrot	man	<u>).</u>		0	Notary Pu Marico	blic - Arizona pa County Ission Expires	I
Bureau of Land Management Arizona State Office www.az.blm.gov Check No.: CC Init. SC Receipt No.: 3/1 4530	My Com	nmission Exp	ires NOV CM	16er 25	, 2011	.,				~
ror of the cony	Arizona	a State Office			Check No.	o.: <u>CC</u> No.: <u>3//</u>	Init	\$10 = 7 (\$C	<u> </u>	

Form: MCF108 Revised Jan. 2006 Page 2 of 2 When Recorded Return Document to:

Mel VROOMEN

TO BOX 814

Congress Az 85332

Check here is this is a change of address.

Telephone: 480-399-5805


E-mail address: VRO 76@ Yahvo Cor

AFFIDAVIT OF PERFORMANCE OF ANNUAL WORK				- Amaga
1. State of Arizona, County of Yavapai ss: 2. I (Name) Mellourn N Vrooman 3. Reside at (Address) PO BOX 814	BLM Date Stamp	OENIX, AR	2	RECEIV M AZ STATE
City CONGRESS COURTY VOVAA		ANOZI	P 2: 34	STATE OFFICE
State AZzip 85332 being duly sworn, depose and say that I am a eighteen years of age, and that all of the facts set forth in this affidavit, subjust. C. 1001 pertaining to the filing of false, fictitious, or fraudulent statemer correct according to the best of my knowledge, information and belief. 4. Owner's name and address (If not shown in Items 1-3 above).	a citizen of th ect to the pro its with the U	e United Stavisions and nited States	ates, m	nore than

5. That I am personally acquainted with the mining claim(s). The work and improvements were made by and at the expense of the owner(s) of said claim(s). Said contiguous group of claims, listed on this document, are situated in the

V	veav	er	(optional) Mining District; _	Yavapa'i		County	, Arizona.	
	Line No.	AMC NUMBER	CLAIM/SITE NAME	COUNTY RECO	ORDER ble)	TWP	RNG	SEC
_	1_	358837	Devils Nest AUZ	BK4108	P.99	ION	4W	30,31
•	2	358838	Devils Nest AU10	BK 4108	P.100	ION	4W	30,31
-	3	358839	Devils Nest AUII	BK4108	P. 95	ION	4W	31
-	4	358836	Devils Nest Au	BK4109	P.97	10N	4W	31
_	5	344 708	CougarRun			ION	5W	35
A	6	345233	LIKKER Gitter			ION	5W	35

Form: MCF108 Revised Jan. 2006 Page 1 of 2



					BLM Date Stamp		3	1 LZ SOV NOZ	M AZ STATE
	The second of th						ARIZONA	P 2: 34	OF FICE
7	403514	Thats	Nice	BK 476	6 P.491	911	4W	5]
8	403518	That's N	ice#2	BK 476	6 P.492	ION	# N	30	
9	403517	That's Nu	2#1	BK 476:	7 P117	ION	.5.W	36	FEE
10						·	·	,	
Septen upon sa a contig 7. That	aid claim(s) or guous group of the following p	ates starting at 15 at least \$ _160 upon one or more claims for the be persons were emp	e of a contiguence of a contiguence of a contiguence of all, representations of all, representations of all and a contiguence of a contiguence	uous group of control	aims for the b location work	enefit of all ents descri	, wholly or	partly out	side of
septem upon sa contiq	aid claim(s) or guous group of the following point the following point the work and it the work and it	_at least \$ <u>_7 6 c</u> upon one or more f claims for the be	e of a contiguence of all, replayed to per Barre of the control of	tollars worth of uous group of continct including the efform the work at the continuous form the conti	aims for the blocation work and improvem 1 Taylo	enefit of all ents descril	wholly or bed herein	partly out	side of
7. That 8. That	aid claim(s) or guous group of the following point the work and in the work an	at least \$ 760 upon one or more claims for the be persons were empt the Steve improvements per Comprovements Signature:	e of a contiguence of all, no bloyed to per Barret of all, no bloyed to per Barret of the Barret of	uous group of continct including the efform the work at the work at the work at the efform the work at the efform the work at the efform the work at the efformation of the efformation	aims for the blocation work and improvement Taylo Repair Report	enefit of all ents descril	wholly or bed herein lam Balam	partly out	side of
7. That 7. That 8. That 9. Date	aid claim(s) or guous group of the following point $\frac{1}{2}$ the work and it the work and it $\frac{1}{2}$ the $\frac{1}{2}$	upon one or more claims for the be persons were empty. H. Steve improvements per CM Prove m. Signature: SWORN TO before	e of a contiguent of all, reported to person of the second	uous group of continct including the efform the work at the work at the work at the efform the work at the efform the work at the efform the work at the efformation of the efformation	aims for the blocation work and improvement Taylo Repair Report	enefit of all ents descril	wholly or bed herein Lam B. LAIM:	partly out Erridge Total Rogozinis	side of
7. That 7. That 8. That 9. Date SUBSC By: \(\lambda \) Notary	aid claim(s) or guous group of the following roll by Barre the work and it the	at least \$ 760 upon one or more claims for the be persons were empt the Steve improvements per Signature: sworn to before	e of a contiguent of all, replayed to per Barret of all, repla	tary Public, this	aims for the blocation work and improvement Taylo Repair Report	enefit of all ents descril	wholly or bed herein lam Ballam Balla	partly out :	side of
7. That 7. That 8. That 9. Date SUBSC By: \(\lambda \) Notary	aid claim(s) or guous group of the following roll by Barre the work and it the	upon one or more claims for the be persons were empty. H. Steve improvements per CM Prove m. Signature: SWORN TO before	e of a contiguent of all, replayed to per Barret of all, repla	tary Public, this	aims for the blocation work and improvement Taylo Repair Report	enefit of all ents descril	wholly or bed herein lam Ballam Balla	partly out EROGOZINS Public - Arintelination of Execution in Executio	side of

Form: MCF108 Revised Jan. 2006 Page 2 of 2

When R	Recorded Retu	rn Document to:				
P	Box	814				
	ongress	AZ 85332				
	7	s is a change of address.				
Telepho	ne: <u>480</u>	-399-5805				
E-mail a	ddress:					
AFFIDA	VIT OF PERF	ORMANCE OF ANNUAL WO	DRK _			
					70 5	≥
		ounty of <u>Xavapa</u>	ss:	BLM	PHOENIX, ARIZON	
2. I (Nan		Iburk N VR	coman	Date Stamp	XIX.	
3. Resid	e at (Address)	PO BOX 81	1		À -	J AE
	<u></u>				ZIZO,	
City	Longre	SS County XQ	vapai		7. 1.	
State 1	Ezip 853	being duly sworn, depand that all of the facts set fo	pose and say that I am a	citizen of the	United States	more than
U.S.C. 1	001 pertaining	to the filing of false fictitious	an francial dant state	at to the proof	dia peri	alties of 18
4. Owner	ccording to the 's name and a	be best of my knowledge, informaddress (If not shown in Items	mation and belief.	a Conk	(AMC 414	
1	Robert	T Pritty 8	5535 Ghost +	Dun Rd	Consisse	(1 >
5. That I	am personally	acquainted with the mining of	daim(a) The work and in		9	85337
expense	of the owner(s	acquainted with the mining of said claim(s). Said contig	guous group of claims, lis	iprovements wated on this do	<i>r</i> ere made by cument, are s	and at the ituated in th
wear	er	(optional) Mining District; _			nty, Arizona.	
Line No.	AMC NUMBER	CLAIM/SITE NAME	COUNTY RECORDER DATA (If available)	TWP	RNG	SEC
- 1	414684	De Vault Placers		ION	4w	17
- 2	414685	Fletchers Gold		ION	4w	18
3	414686	Fletchers Gold Ext		ION	4w	18
4	414693	VIVAGOLA		lon	4w	18
5	414683	Crossover		ION	4W	18
6	The state of the s				,,,,,,	, ,

Form: MCF108 Revised Jan. 2006 Page 1 of 2



	• .		and the second second	1 1			
				BLM Date Stamp		PHOENIX. ARIZONA	RECEIVED M AZ STATE OFFICE
7							
8			1.000 (1.000 (1.000 (1.000 (1.000 (1.000 (1.000 (1.000 (1.000 (1.000 (1.000 (1.000 (1.000 (1.000 (1.000 (1.000				
9							
10							
7. That	the following particles the work and	persons were employed to per	form the work ar man, Toc e: <u>Claim</u>	d improvement Id Jenki Improv	ents describ ns, Jo ements	hn B	arrett adwork
		4 Signature: <u>Melborn</u> SWORN TO before me, a Nota			Iburn day of Are	N 1	Licoman
		n Vrodman	ary Public, this _		day of IV		
Notary	Public	AM P	<u> </u>			Nota My C	ME ROGOZINSKI ry Public - Arizona laricopa County commission Expires evember 25, 2017
Му Со	mmission Expi	les <u>November 29</u>	0, 2011				
Arizon	u of Land Man a State Office z blm.gov		No. of Cla Check No Receipt N For BLM U	:: <u>CC</u> ::: <u>3//4</u>	Init	10 = <u>5</u>	

Form: MCF108 Revised Jan. 2006 Page 2 of 2

When Recorded Return Document to: Dennis Tabes 305 Scots Ave SF MCINTOSH MN 56556	BLM Date Stamp	PHOENIX, ARI	ZOIN AUG 27 P	RECEIVE M AZ STATE
Check here if this is a change of address. Telephone: 218 +31 0154 E-mail Address		ARIZONA	2:3	OFFICE
I (We) intend to hold the claims(s) and/or site(s) listed below for the caler file a Notice of Intent to Hold in the county where the claim (s) is located. Reason for filing a Notice of Intent to Hold instead of an assessment wor Maintenance fee was paid to maintain claim(s) during this assessment will or tunnel sites. Claim(s) was located during the current assessment year. BLM has deferred assessment work (attach copy of decision grantin deferment including date petition was filed.)	k filing (check one): ent year.	Bear of the second		

Line No.	AMC NUMBER	CLAIM/SITE NAME	COUNTY RECORDER DATA (If available)	TWP	RNG	SEC
11	403517	Thats Nice#1		ION	5W	36
2					0.0	36
3						
4						
5						
6						
7						
8				,		The state of the s
9						
10			Many a	tion 55 EA		***************************************

Form: MCF110 Revised Jan.2006 Page 1 of 2 NOTICE OF INTENTION TO HOLD MINING CLAIMS/SITES page 2

	1.11		4.
BLM Date Stamp	PHOENIX. ARIZONA	2014 AUG 27 P 2: 31	RECEIVED AZ STATE OFFICE

1. State of Arizona, County of	
2.1 (Name) Dentis Johes	
3. Reside at (Address) 325 Scots	Ave SF McIntosh M
notice, subject to the provisions and penalties of 18	State MN zip 56556 being duly sworn, depose and han eighteen years of age, that all of the facts set forth in this 3 U.S.C. 1001 pertaining to the filing of false, fictitious, or fraudulent rrect according to the best of my knowledge, information and belief.
5. Dated: 8/18/14 Signature: Denovo	
	No. of Claims: / x \$10 = /O
Bureau of Land Management Arizona State Office	Check No: C Init. 5C
www.blm.gov/az	Receipt No.: 3/14530

Form: MCF110 Revised July 2014 Page 2 of 2

1	When Recorded, mail to:	RECEIVED MAZ STATE OFFICE
2		2014 AUG 27 P 2: 40
3		
4		PHOENIX, ARIZONA
5 6		
7	SPECIAL DURABLE FINANCI	AL POWER OF ATTORNEY
8	KNOW ALL MEN BY THESE PRESENTS:	
9	The same same same same same same same sam	
10	That I, Patricia M. Cook, the undersigned principal,	whose address is 3100 S. White Herse Dike
11	#7, Hammonton, New Jersey 08037 by this instrument,	
12	Melburn N. Vrooman, whose address is P.O.Box 814, 25	
13	85332, as my Agent to act in my name, place, stead,	
14	personally present to transact such business and per	
15		
16	 Locate, acquire, contract, manage, file a 	nd record mining claims on my behalf; and to
17	effect any or all of the above described	transactions to any entities on such terms
18	and at prices my attorney may deem proper	, and in my name to make, execute,
19	acknowledge and deliver any instrument neo	cessary to effect such transactions; and to
20	ask for, demand, sue for, collect, recover	r and receive all monies which may become due
21 -	and owing to me by reason of such transact	cion;
22		
23	FURTHERMORE, I specifically authorize my a	above named agent to:
24		
25	1. Buy, sell, contract, receive, p	possess, transfer, lease,
26		encumber, hypothecate, or mortgage,
27	whichever is applicable to acco	omplish the objectives heretofore described.
28		
29	Sign, seal, deliver or otherwis	
30		s, or documents requisite and necessary to
	accomplish the objectives heret	ofore described.

ACKNOWLEDGMENT OF PRINCIPAL

I, Patricia M. Cook , the principal, sign my name to this power of attorney this <u>35</u> day of <u>November</u>, 2011, and being first duly sworn, do declare to the undersigned authority that I sign and execute this instrument as my power of attorney, and that I sign it willingly, or willingly direct another to sign for me, that I execute it as my free and voluntary act for the purposes expressed in the power of attorney and that I am eighteen years of age or older, of sound mind and under no constraint or undue influences.

Atricia M. Cook

M AŽSTATE OFFICE 2014 AUG 27 P 2: 41 PHOENIX. ARIZONA

AFFIDAVIT OF WITNESS

I, Scholl , the witness, sign my name to the foregoing power of attorney being first duly sworn and do declare to the undersigned authority that the principal signs and executes this instrument as his power of attorney and that he signs it willingly, or willingly directs another to sign for him, and that I in the presence and hearing of the principal, sign this power of attorney as witness to the principal's signing and that to the best of my knowledge, the principal is eighteen years of age or older, of sound mind and under no constraint or undue includence.

Signature of Witness

1				
2				
3				
4	ACKNOWLEDGMENT			
5				
6	County of Arcantic			
7	County of Arrange			
8		0	۸۸	
9	SUBSCRIBED, SWORN TO AND ACKNOWLEGE before me by _	YAMLEW	1//	Cran
L O	the principal, and subscribed and sworn to before		•	-
L1	((11400), the witness, this 25 day of NAKME	<u></u> 2011.		
12				
L3	A A A			
L 4				
15	NOTARY PUBLIC			
16				
17				
18	GREGORÝ BOND 2NO Notary Public			
19	State of New Jersey My Commission Expires Mar 16, 2016			
20		He	1107	
21		e M	SOLY NIOZ	H AZ S
22		PHOENIX, ARIZOMA		STA
23		ARIZ	υ	TE C
24		W0.	27 P 2: 41	TATE OFFICE
25	,	,,>		CH
26			ļ	
27				
28				
29				

1	necessary to fully accomplish the inter	•
2	Power of Attorney, and therefore, I he	
3	that said Agent shall lawfully do or c	ause to be done by virtue of these
4	presents.	
5		
6	The validity of this Special Power of	
7	any subsequent disability, incapacity,	
8	continue in full force and effect duri	ng my lifetime, unless sooner
9	revoked or terminated by me in writing	J.
10		
11	IN WITNESS WHEREOF, I (we) have hereur	nto set my (our) hand(s) and seal Z013
12	this day of	
13		2146
14	Melbun W (hoor	19 M) (/wa)
15	Signature of Witness	Signature of
16	DO 011	PoBox 814
17	16 Box 814	
18	Address of Witness	Address of Principal
19	C 1- 85322	Congress AZ 85332
20	Congress, Az 25332	
21	City/State/Zip	Citý/State/Zip
22		·
23		
24		
25		
26		

ACKNOWLEDGMENT OF PRINCIPAL

I, Robert 5 Party , the principal, sign my name to this
power of attorney this
first duly sworn, do declare to the undersigned authority that I sign and
execute this instrument as my power of attorney, and that I sign it
willingly, or willingly direct another to sign for me, that I execute it
as my free and voluntary act for the purposes expressed in the power of
attorney and that I am eighteen years of age or older, of sound \min and
under no constraint or undue influences.

Signature of

AFFIDAVIT OF WITNESS

I, Melven Norman, the witness, sign my name to the foregoing power of attorney being first duly sworn and do declare to the undersigned authority that the principal signs and executes this instrument as his power of attorney and that he signs it willingly, or willingly directs another to sign for him, and that I in the presence and hearing of the principal, sign this power of attorney as witness to the principal's signing and that to the best of my knowledge, the principal is eighteen years of age or older, of sound mind and under no constraint or undue influence.

Signature of Witness

1	
2	ACKNOWLEDGMENT
3	
4	State of Arizona County of Maricopa
5	county of Maricopa
6	0
7	SUBSCRIBED, SWORN TO AND ACKNOWLEGE before me by KO
8	the principal, and subscribed and sworn to before me by
9	Vyvoman the witness, this
10	
11	
12	Canolina Karnes
13	NOTAR Carolina Ramos
14	Notary Public Mancopa County, Anzona
15	My Comm. Expires 08-22-15
16	
17	
18	
19	
20	
21	
22	
23	
24	
25	
26	

1	ACKNOWLEDGMENT OF PRINCIPAL
2	
3	I, Robert 5 Party , the principal, sign my name to this
4	power of attorney this
5	first duly sworn, do declare to the undersigned authority that I sign and
6	execute this instrument as my power of attorney, and that I sign it
7	willingly, or willingly direct another to sign for me, that I execute it
8	as my free and voluntary act for the purposes expressed in the power of
9	attorney and that I am eighteen years of age or older, of sound mind and
10	under no constraint or undue influences.
11	1111
	KI HILL X
12	John June 1
13 14	Signature of
15	Service of the Control of the Contro
16	AFFIDAVIT OF WITNESS
	THE
17	VIII Valentinia
18	I, Melburn Victoria, the witness, sign my name to the
19	foregoing power of attorney being first duly sworn and do declare to the
20	undersigned authority that the principal signs and executes this
21	instrument as his power of attorney and that he signs it willingly, or
22	willingly directs another to sign for him, and that I in the presence and
23	hearing of the principal, sign this power of attorney as witness to the
24	principal's signing and that to the best of my knowledge , the principal
25	is eighteen years of age or older, of sound mind and under no constraint
26	or undue influence.
27	·
28	MAZ STATE OFFIC HOENIX, ARIZONA Signature of Witness
29	Signature of Witness NIX. ARIZONA
30	ARIZONA
	ZOI 2
	NA F
	- m

2 3							
4	State	of Ari	zana				
5		y of Mai					
7	SUBSC	CRIBED, SWORN principal; and MMAD the wi	ro and acknowl	EGE before me	by Rober	+ 1 P	:111
8,	the	orincipal, and	subscribed an	d sworn to be	fore me by M	ulbur	DN
9	Vvoc	Man, the wi	tness, this	1 day of Q	bruary 	(S.	
.o	Λ						***
.1		MALAN	Kaner	(**)			
.3	NOTAL		Carolina Ramo				
4			Notary Public Mancopa County, Ar	izona			
			Ay Comm. Expires 08	122.15			
L6							
8			· Simulation	1			
.9							
20							
<u>}1</u>							
23							
24							
2 5 26					WENTA, ARIZ	TILE SAN NAT	A
					<u> </u>	- 'S'	AZ STATE
2 <i>1</i> 7 28				I was a second	É	ט	THE COLUMN

1	When Recorded, mail to:
2	P ~
3	HOE HA
4	ENIX AZE
5	27 F
6	CDECTAL DIDAGE
7	A -
8	KNOW ALL MEN BY THESE PRESENTS:
9	
10	That I, EDWARD C. HUSTING, the undersigned principal, whose address is
11	11805 Avenion Sivrita SAN DIEgo, CA 92128 by this instrument, hereby constitute and appoint
12	Melburn N. Vrooman, whose address is P.O.Box 814, 25545 South Ghost Town Road, Congress, Arizona
13	85332, as my Agent to act in my name, place, stead, and for my use and benefit, as if I were
14	personally present to transact such business and perform every act requisite and necessary to:
15	
16	1. Locate, acquire, contract, manage, file and record mining claims on my behalf; and to
17	effect any or all of the above described transactions to any entities on such terms
18	and at prices my attorney may deem proper, and in my name to make, execute,
19	acknowledge and deliver any instrument necessary to effect such transactions; and to
20	ask for, demand, sue for, collect, recover and receive all monies which may become due
21	and owing to me by reason of such transaction;
22	
23	FURTHERMORE, I specifically authorize my above named agent to:
24	
25	 Buy, sell, contract, receive, possess, transfer, lease,
26	Let, demise, remise, release, encumber, hypothecate, or mortgage,
27	whichever is applicable to accomplish the objectives heretofore described.
28	
29	 Sign, seal, deliver or otherwise execute and/or acknowledge
30	any and all instruments, papers, or documents requisite and necessary to
	accomplish the objectives heretofore described.

6

7 8

9

10

11

12

13

14

15

16 17

18

19

20

21 22

23

24

25

26

27 28

29

30

I, EDWARD C, HUSTING, the principal, sign my name to this 2012 SCH gower of attorney this 2012 MARCh, 2011, and being first duly sworn, do declare to the undersigned authority that I sign and execute this instrument as my power of attorney, and that I sign it willingly, or willingly direct another to sign for me, that I execute it as my free and voluntary act for the purposes expressed in the power of attorney and that I am eighteen years of age or older, of sound mind and under no constraint or whoue influences.

Signature of

HOENIX, ARIZONA

AFFIDAVIT OF WITNESS

LOMES & WASS the witness, sign my name to the foregoing power of attorney being first duly sworn and do declare to the undersigned authority that the principal signs and executes this instrument as his power of attorney and that he signs it willingly, or willingly directs another to sign for \mbox{him} , and that I in the presence and hearing of the principal, sign this power of attorney as witness to the principal's signing and that to the best of my knowledge , the principal is eighteen years of age or older, of sound mind and under no constraint or undue influence.

106 56 James Usen

Signature of Witness

1		
2	GIVING AND GRANTING unto said Agent,	full power and authority to transact
3	any business, perform every act and	thing whatsoever requisite and
4	necessary to fully accomplish the in	tent and purposes of this Special
5	Power of Attorney, and therefore, I h	hereby ratify and confirm every act
6	that said Agent shall lawfully do or	cause to be done by virtue of these
7	presents.	
8		
9	The validity of this Special Power of	Attorney shall not be affected by
10	any subsequent disability, incapacity	, or lapse of time, and shall
11	continue in full force and effect dur	ring my lifetime, unless sooner
12	revoked or terminated by me in writing	g.
13		
14	IN WITNESS WHEREOF, I (we) have hereur	nto set my (our) hand(s) and seal
15	this day of march	
16	Samy & was	SILLA
17	Samy o Wase	5 pestra
18	Signature of Witness	Signature of
19	106567 CASENDED	
20	106567 CASENORD	11805 AVENIDASIVEITA, SAND Address of Principal CA 92128
21	Address of Witness	Address of Principal CA 92128
22	SON DIECO CA. 92128	
23		
24	City/State/Zip	City/State/Zip
25		7
26		M AZ STATE OFFI 2014 AUG 27 P 2: 4 PHOENIX, ARIZONA
27		AZ STATE OFFIC AUG 27 P 2: 4 DENIX, ARIZONA
28		TATE (7 P ARIZ
29		OFFIC OFFIC 2: 4 ZONA
30		TA + Fic

When Recorded, mail to:

-

<u>__</u>

WILLIAM PAUL KIRKERMINDE II 195 Rainbow Drive, #9560 LIVINGSTON, TX 77399 M AZ STATE OFFICE

2014 AUG 27 P 2: 41

PHOENIX, ARIZONA

SPACE ABOVE THIS LINE FOR RECORDER'S USE

SPECIAL DURABLE FINANCIAL POWER OF ATTORNEY

KNOW ALL MEN BY THESE PRESENTS:

That I, WILLIAM PAUL KIRKERMINDE II, the undersigned principal, whose address is 195 Rainbow Drive, #9560, Livingston, TX 77399 by this instrument, hereby constitute and appoint MELBURNE N. VROOMAN, whose address is P.O. Box 814, 25545 South Ghost Town Road, Congress, AZ 85332, as my Agent to act in my name, place, and stead, and for my use and benefit as if I were personally present to transact such business and perform every act requisite and necessary to:

1. Locate, acquire, contract, manage, file, and record mining claims on my behalf; and to effect any or all of the above-described transactions to any entities on such terms and at prices my attorney may deem proper, and in my name to make, execute, acknowledge and deliver any instrument necessary to effect such transactions; and to ask for, demand, sue for, collect, recover and receive all monies which may become due and owing to me by reason of such transaction;

FURTHERMORE, I specifically authorize my above named agent to:

- Buy, sell, contract, receive, possess, transfer, lease, let, demise, remise, release, encumber, hypothecate, or mortgage, whichever is applicable to accomplish the objectives heretofore described.
- 2. Sign, seal deliver or otherwise execute and/or acknowledge any and all instruments,

papers, or documerate quisite and necessary to accomplish bjectives heretofore described.

GIVING AND GRANTING unto said Agent, full power and authority to transact any business, perform every act and thing whatsoever requisite and necessary to fully accomplish the intent and purposes of this Special Power of Attorney, and therefore, I hereby ratify and confirm every act that said Agent shall lawfully do or cause to be done by virtue of these presents.

The validity of this Special Power of Attorney shall not be affected by my subsequent disability, incapacity, or lapse of time, and shall continue in full force and effect during my lifetime, unless sooner revoked or terminated by me in writing.

IN WITNESS WHEREOF, I (we) have hereunto set my (our) hand(s) and seal this

16th day of Septembor, 20 10

Signature of Witness

Signature of William Paul Kirkerminde II

3120 & Introducted John Robert Rd - 195 Rambou Do # 9560

Address of Witness

Address of Principal

Address of Principal

City/State/Zip

City/State/Zip

RECEIVED
AZ STATE OFFICE
UN AUG 27 P 2: 41
PHOENIX, ARIZONA

ACKNOWLEDGITHAT OF PRINCIPAL I, William Paul Kinkerm, ob., II, the principal, sign my name to this power of attorney this 16th day of 5cptcabel , 2010, and being first duly sworn, do declare to the undersigned authority that I sign and execute this instrument as my power of attorney and that I sign it willingly, or willingly direct another to sign for me, that I execute it as my free and voluntary act for the purposes expressed in

the power of attorney and that I am eighteen years of age or older, of sound mind and under

William Paul Kirkerminde II

no constraint or undue influence.

AFFIRAVIT OF WITNESS

Signature of Witness

I AZ STATE OFFICE

ACKNOWLEDGMENT

State of Arizona County of Maricopa

SUBSCRIBED, SWORN TO AND ACKNOWLDGE before me by William Paul

Andorson, the witness, this 15 day of Saptember, 2010

MY COMMISSION EXPIRES:

Donald F. Steward
NOTARY PUBLIC - ARIZONA
MARICOPA COUNTY
My Commission Expires
September 13, 2014

NOTARY PUBLIC

MAZSTATE OFFICE

PREPARATION STATEMENT

This document was prepared by:

Donald F. Steward, AZCLDP #80339 Document Resource Center, AZCLDP #80340

PHOENIX, ARIZONA

Paul Kirkermindi Page 5 POA

1	When Recorded, mail to:
2	
3	
4	
5	
6	SPECIAL DURABLE FINANCIAL POWER OF ATTORNEY
7	
8	KNOW ALL MEN BY THESE PRESENTS:
9	
10	That I, KAThleen A. HUSTING, the undersigned principal, whose address is
11	1/805 Avenida Sivrita SAN Diego, CA 92128 by this instrument, hereby constitute and appoint
12	Melburn N. Vrooman, whose address is P.O.Box 814, 25545 South Ghost Town Road, Congress, Arizona
13	85332, as my Agent to act in my name, place, stead, and for my use and benefit, as if I were
14	personally present to transact such business and perform every act requisite and necessary to:
15	
16	 Locate, acquire, contract, manage, file and record mining claims on my behalf; and to
17	effect any or all of the above described transactions to any entities on such terms
18	and at prices my attorney may deem proper, and in my name to make, execute,
19	acknowledge and deliver any instrument necessary to effect such transactions; and to
20	ask for, demand, sue for, collect, recover and receive all monies which may become due
21	and owing to me by reason of such transaction;
22	· · · · · · · · · · · · · · · · · · ·
23	
24	FURTHERMORE, I specifically authorize my above named agent to:
25	1. Buy, sell, contract, receive, possess, transfer, lease,
26	Let, demise, remise, release, encumber, hypothecate, or mortgage,
27	whichever is applicable to accomplish the objectives heretofore described.
28	
29	 Sign, seal, deliver or otherwise execute and/or acknowledge
30	any and all instruments, papers, or documents requisite and necessary to
	accomplish the objectives heretofore described.

1		
2	GIVING AND GRANTING unto said Agent	, full power and authority to transact
3	any business, perform every act and	
4	necessary to fully accomplish the in	
5	Power of Attorney, and therefore, I	
6		cause to be done by virtue of these
7	presents.	are some by various of these
8		
9	The validity of this Special Power o	f Attorney shall not be affected by
10	any subsequent disability, incapacity	
11	continue in full force and effect dur	
12	revoked or terminated by me in writin	
13		
14	IN WITNESS WHEREOF, I (we) have hereu	nto set my (our) hand(s) and seal
15	this 200 day of MARCH	2012 RAH , 2011.
16		
17	Famer dwars	Kather J. Husting K. 94
18	Signature of Witness	Signature of
19		
20	106567 Cosens RD	11805 AVENIDA SIVRITA
21	Address of Witness	Address of Principal
22		
23	SAN DIEGO GA 92128	5AN Diego, CA 52128
24	City/State/Zip	City/State/Zip
25		
26		2014 2014
27		RECEI AZ STA AUG 27 DENIX. A
28		AZ STAI AUG 27 ENIX. A
29		VED TEO RIZ
30		RECEIVED AZ STATE OFFIC 2014 AUG 27 P 2: 4; HOENIX, ARIZONA

1.1

I, KAThleen A, Husting, the principal, sign my name to this 2012 KAT 2012 K

AFFIDAVIT OF WITNESS

foregoing power of attorney being first duly sworn and do declare to the undersigned authority that the principal signs and executes this instrument as his power of attorney and that he signs it willingly, or willingly directs another to sign for him, and that I in the presence and hearing of the principal, sign this power of attorney as witness to the principal's signing and that to the best of my knowledge, the principal is eighteen years of age or older, of sound mind and under no constraint or undue influence.

Signature of Witness

Same Suces

1		
2		
3		
4		ACKNOWLEDGMENT
5		
6		State of Q1. Forn. 4 County of San Dego
7		County of S
. 8		
9		SUBSCRIBED, SWORN TO AND ACKNOWLEGE before me by Kathleen A Hus
10		the principal, and subscribed and sworp to before
11	Nota	17 Public, the witness, this 19 day of Much, 2011. 2012.
12		3012
13		
14		James All
15		NOTARY PUBLIC
16		JANICE GRIFFING COMM. #1952528 m
17		SAN DIEGO COUNTY My Comm. Exp. OCT 14, 2015 F
18		
19	•	
20		
21		
22		
23		
24		
25		~~~~~~~~~~~~~~~~~~~~~~~~~~~~~~~~~~~~~~
26		HOE THE STATE OF T
27		ALX AZZ
28		HAZ STATE OFFICE
29		TE O
30		FF11 2: 4
		~ £

United States Department of the Interior Bureau of Land Management

LANDS/RECREATION & PLANNING ONE N CENTRAL AVE PHOENIX, AZ 85004 -2203 Phone: 602-417-9200



Transaction #: 3206289 Date of Transaction: 08/27/2014	
	CUSTOMER:
MELBURN VROOMAN PO BOX 814 CONGRESS,AZ 85332-0814 US	

LINE #	QTY	DESCRIPTION	REMARKS	UNIT PRICE	TOTAL
1	1.00		NOI (9) POL (24) 2014, WAIVER (33) 2015	- n/a -	330.00
			TOTA	AL:	\$330.00

	PAYMENT INFORMATION							
NOTE: It	NOTE: Items will appear on credit card statement as "Bureau of Land Mgmt CO".							
1	AMOUNT:	330.00	POSTMARKED:	N/A				
	TYPE:	CREDIT CARD	RECEIVED:	08/27/2014				
		VROOMAN, MELBURN PO BOX 814 CONGRESS AZ 85332-0814 US						
	CARD NO:	XXXXXXXXXXXX9178	AUTH CODE:	05260C				
	NAME ON CARD:	EDWARD HUSTING						
	EXPIRES: 10/2014							
	SIGNATURE:							

REMARKS	

This receipt was generated by the automated BLM Collections and Billing System and is a paper representation of a portion of the official electronic record contained therein.

Form 3830-2 (September 2010)

ED STATES DEPART T OF THE INTERIOR BUREAU OF LAND MANAGEMENT

MAINTENANCE FEE WAIVER CERTIFICATION

FORM APPROVED OMB NO. 1004-0114 358836

Expires: August 31, 2013 4035

SEE IN	ISTRUCTIONS	ON	PAGE 2
--------	-------------	----	--------

1. This small miner waiver is filed for the assessment year beginning on September 1, 201	3 and ending on September 1, 2014
 The undersigned and all related parties owned ten or fewer mining claims, mill, or tunnel United States of America on September 1, 2013. 	sites located and maintained on Federal lands in the
3. The undersigned have performed the assessment work required by law for each mining cla	im listed prior to filing this waiver and understand that by
filling this form, an affidavit of assessment work must be recorded by the December 30th for	ollowing the filing of this waiver
4. The undersigned understand that if the assessment work obligation has not yet come due up	nder 30 U.S.C. 28 (for those claims in their first
assessment year only), a notice of intent to hold reciting this condition must be recorded by	y the December 30th following the filing of this waiver.
 The undersigned understand that mill and tunnel sites may also be listed upon this waiver a that a notice of intent to hold for these sites is required to be recorded by the December 30. 	and be waived from payment of the maintenance fee, and
 ine undersigned understand and acknowledge that pursuant to 43 U.S.C. 1212 and 18 U.S. 	C 1001 the filing or recording of a false fictitious or
traudulent document with the Bureau of Land Management may result in a fine of up to \$2	250,000, a prison term not to exceed five years, or both
7. The mining claims, mill or tunnel sites for which this waiver from payment of the maintenance.	ance fees is requested are:
CLAIM OR SITE NAME	BLM RECORDATION SERIAL NUMBER
1. Delta	AMC 403598
2. Thats Nice #3	AMC 403599
3. Elaht Deck	Amc 405743
4.	FINC 403 143
5.	
6.	
7.	
8.	
9.	
10.	.~
The owner(s) (claimants) of the above mining claims and sites are:	
William P. Kirkeminde Wil	liam P Kirkeminde
(Owner's Name - Please Print)	(Owner's Signature)
195 Rambar Davis	
(Street or P.O. Box)	Control . No
1 1 1 70260	
Livingston 1x 1/399	\$ 50 S
(City) (State) (Zip Code)	
(Owner's Name - Please Print)	(Owner's Signature)
	(Owner o signature)
(Street or P.O. Box)	
(Substitution Box)	0 65
(City) (State) (Zip Code)	
Agentonly / POA on tile Melbural	N 1/Rooman
(Owner's Name - Please Print)	(Owner's Signature)
Agentonly / PoA on file Melburn (Owner's Namle - Please Print) Melburn Melburn	un N Viooman
(Street or P.O. Box)	
(City) (State) (Zip Code)	Annual and the smallester Hillering School Hillering Side
(Continued on page 2)	FNIEREN

When Recorded Return Document to: Mel VRooman Po Box 814 Congress AZ 8533Z				
Check here is this is a change of address. Telephone: 480-399-5805 E-mail address: VRo 700 yahoo.com				
AFFIDAVIT OF PERFORMANCE OF ANNUAL WORK 1. State of Arizona, County of Yavapai s 2. I (Name) Melburn N Vrooman 3. Reside at (Address) Po Box 814	S: BLM Date - Stamp	PHOENIX, ARIZON	2013 AUG 27 P 2:	ELM AZ STATE OFF
City Congress County Yavapai State PZip 85332 being duly sworn, depose and say that I eighteen years of age, and that all of the facts set forth in this affidavit, U.S.C. 1001 pertaining to the filing of false, fictitious, or fraudulent state correct according to the best of my knowledge, information and belief. 4. Owner's name and address (If not shown in Items 1-3 above). W	ements with the Uni	United State sions and pe ted States, a	re true	than of 18 and

5. That I am personally acquainted with the mining claim(s). The work and improvements were made by and at the expense of the owner(s) of said claim(s). Said contiguous group of claims, listed on this document, are situated in the

Weaver (optional) Mining District; Yavapai County, Arizona.

Line No.	AMC NUMBER	CLAIM/SITE NAME	COUNTY RECORDER DATA (If available)	TWP	RNG	SEC
1	403598			ION	40	30
2	403599	Thats Nice #3		10N	4W	30
3	405743	Flight Deck	B.4796 P.139	91	4W	8
4						
5						
6						

Form: MCF108
Revised Jan. 2006
Page 1 of 2
SEP 11 2013
BY:

						BLM Date Stamp		PHOENIX, ARIZONA	2013 AUG 27 P 2: 15	EN AZ STATE OFFISE
	7									
	8									
	9									
	10									
8		Barret k and impro	t, Ste	ve Bac		Vivomo	y Dave ovenen	· Pepir	n pads	Rooman
B	UBSCRIBED y:	Ste Ste	RN TO before	e me, a Noi N V V	tary Public, this_	27	757 /570	Stacey Seg Notary Pub ricopa County Comm. Expires	gal Jic , Arizona	
Ai	ureau of Land rizona State (ww.az.bim.go)	Office	ent		Check No	aims: <u>3</u> o.: <u>Cast</u> Io.: <u>286</u> Use Only	Init	10=30 NULF)	

Form: MCF108 Revised Jan. 2006 Page 2 of 2 Form 3830-2 (September 2010)

(City)

(Continued on page 2)

(State)

(Zip Code)

U ED STATES DEPARTMENT OF THE INTERIOR BUREAU OF LAND MANAGEMENT

Nox

FORM APPROVED OMB NO. 1004-0114 Expires: August 31, 2013

MAINTENANCE FEE WAIVER CERTIFICATION

SEE INSTRUCTIONS ON PAGE 2

SEE INSTRUCTIONS ON PAGE 2							
 This small miner waiver is filed for the assessment year beginning on September 1, 201 The undersigned and all related parties owned ten or fewer mining claims, mill, or tunnel 	3 and ending on September 1, 2014. sites located and maintained on Federal lands in the						
United States of America on September 1, 2013. 3. The undersigned have performed the assessment work required by law for each mining cla	aim listed prior to filing this waiver and understand that by						
filing this form, an affidavit of assessment work must be recorded by the December 30th following the filing of this waiver. The undersigned understand that if the assessment work obligation has not yet come due under 30 U.S.C. 28 (for those claims in their first							
assessment year only), a notice of intent to hold reciting this condition must be recorded by	y the December 30th following the filing of this waiver.						
5. The undersigned understand that mill and tunnel sites may also be listed upon this waiver that a notice of intent to hold for these sites is required to be recorded by the December 30	and be waived from payment of the maintenance fee, and						
The undersigned understand and acknowledge that pursuant to 43 U.S.C. 1212 and 18 U.S.	.C. 1001, the filing or recording of a false, fictitious, or						
fraudulent document with the Bureau of Land Management may result in a fine of up to \$2.7. The mining claims, mill or tunnel sites for which this waiver from payment of the mainten	250,000, a prison term not to exceed five years, or both. ance fees is requested are:						
CLAIM OR SITE NAME	BLM RECORDATION SERIAL NUMBER						
1. CROSS OVER	AMC 414683						
2. De Vault Placers	AMC 414 684 POHyon						
3. Fletchers Gold	AMC 414685 Fally an						
4. Fletchers Gold Ext	AMC 414686 Primar						
5.	AMC 41469 mil						
6. VIVA Gold	AMC 414693 Pally on						
7.							
8.							
9.							
10.							
The owner(s) (claimants) of the above mining claims and sites are:	P 2- 3-						
Robert J Pritty Robe	AT Potte 50 MM						
(Owner's Name - Please Print)	(Owner's Signature)						
25535 Ghost town Rd Allews met "	whicher I To The						
(Street or P.O. Box)	7 2 2						
Congress AZ 85332 entered and J(City) (State) (Zip Code)	Juny R2 13 5 5 7						
Patr	ICIA M COOK						
(Owner's Name - Please Print)	(Owner's Signature)						
(Street or P.O. Box)							
3100 S, While horce P, Ke #7 (City) (State) (Zip Code)	(1)						
	Melburn N VRooman						
Hammonton, NJ 08037 Agent/	POA Melfun V Vivoman						
(Owner's Name - Please Print)	(Owner's Signature)						
(Street or P.O. Box)							

SEP 19 2013

When Re	VROOM	n Document to:					
Con	gress A	06222					
Cho	als barra in Abia	8533Z					
Telephor		is a change of address. O - 399 - 58 05					
		070@ Yahoo, con	1				
AFFIDAY	VIT OF PERF	ORMANCE OF ANNUAL WO) RK			No.	
							Rica
1. State		unty of Yavapai	ss:	BLM		N K	300
2. I (Nam	ne) <u>Melb</u>	UTN N VROOMAN		Date Stamp		IX. ARIZONA	n A
3. Reside	e at (Address)	PO BOX 814				703	
						> 0	- वि
City	ongress	County Yax	1Apai		nach de marganis d'Albahan para dell'aranch		
U.S.C. 10 correct a	years of age, 001 pertaining ccording to the	32 being duly sworn, de and that all of the facts set for to the filing of false, fictitious best of my knowledge, informaddress (If not shown in Items	orth in this affidavit, so s, or fraudulent staten mation and belief.	ubject to th	ne provision	ns and pen	alties of 18
Ro	bert J.	Pritty and Pa	tricia Cook	855	35 Gh	iost tou	un Rd
5. That I expense	am personally	acquainted with the mining of said claim(s). Said conti	claim(s). The work an	Con d improve s, listed or	gress francis were this documents	e made by nent, are s	332_ and at the situated in the
Weave	er	(optional) Mining District;	Yavapai		County	, Arizona.	
Line No.	AMC NUMBER	CLAIM/SITE NAME	COUNTY RECORD DATA (If available)		TWP	RNG	SEC
1	44683	Cross Over	B.4870 P.9	25	ION	4W	18
2	414684	De Vault Placers	B4870 P. 9	34	10 N	4W	17
3	414685	Fletchers Gold	B 4870 P.9	132	ION	4W	18
4	414686	Fletchers Gold Ext.	B. 4870 P. 9	31	10 N	4W	18
5	414693	VIVA Gold	B.4870 P.9	33	ION	4W	18
6							
						Form: MC	CF108

Form: MCF108
Revised Jan. 2006
Page I of 2

SEP 1 1 26:3

		BLM Date Stamp	MHATEGEIVED JUB AUG 27 P 2 FHOENIX, ARIZO
		Project Laudina, 1	> = =
7			
8			
9	33		Country of Athaest
10		And the second s	and ending at 12 o'clock noon on provements were done and perform
. That the following Me\VRoo		not including the location work and improven the work and improven the Lave Pepi	nents described nerelli.
Mel VRoo		form the work and improven	nents described herein: n John Barrétt ove ments Roads, Brus
Mel VRoo	persons were employed to perman, Steve Barre dimprovements performed we	rform the work and improven the Dave Pepi re: Claim Impro	n John Barrett nents Roads, Brus
Mel VRoo That the work an Dated: 8/27	g persons were employed to persons were employed to persons were employed to persons dispersons and the second dispersons dispersons and the second dispersons disper	re: Claim Improven	n John Barrett ove ments Roads, Brus
Mel VRoo That the work an Dated: 8/27 SUBSCRIBED AN	persons were employed to persons were employed to persons. Steve Bassed improvements performed were the signature: D SWORN TO before me, a Not before me, a N	the work and improvent Dave Pepi re: Claim Improvent Claim Improvent North Nor	day of August 20 13

Form: MCF108 Revised Jan. 2006 Page 2 of 2 Form 3830-2 (September 2010)

L ED STATES DEPARTMENT OF THE INTERIOR BUREAU OF LAND MANAGEMENT

MAINTENANCE FEE WAIVER CERTIFICATION

FORM APPROVED OMB NO. 1004-0114

Expires: August 31, 2013

SEE INSTRUCTIONS ON PAGE 2

1.	This small miner waiver is filed for the assessment year beginning on September 1, 2013 and ending on September 1,
2.	. The undersigned and all related parties owned ten or fewer mining claims, mill, or tunnel sites located and maintained on Federal lands in the
	United States of America on September 1, 2013

3. The undersigned have performed the assessment work required by law for each mining claim listed prior to filing this waiver and understand that by filing this form, an affidavit of assessment work must be recorded by the December 30th following the filing of this waiver.

4. The undersigned understand that if the assessment work obligation has not yet come due under 30 U.S.C. 28 (for those claims in their first assessment year only), a notice of intent to hold reciting this condition must be recorded by the December 30th following the filing of this waiver.

5. The undersigned understand that mill and tunnel sites may also be listed upon this waiver and be waived from payment of the maintenance fee, and

that a notice of intent to hold for these sites is required to be recorded by the December 30th immediately following the filing of this waiver. 6. The undersigned understand and acknowledge that pursuant to 43 U.S.C. 1212 and 18 U.S.C. 1001, the filing or recording of a false, fictitious, or fraudulent document with the Bureau of Land Management may result in a fine of up to \$250,000, a prison term not to exceed five years, or both. 7. The mining claims, mill or tunnel sites for which this waiver from payment of the maintenance fees is requested are: CLAIM OR SITE NAME BLM RECORDATION SERIAL NUMBER 1. 2. 3. 4. 5. 6. 7. 8. 9. 10. The owner(s) (claimants) of the above mining claims and sites are: Edward (Owner's Signature) 818 (State) (Zip Code) (Owner's Name - Please Print) (State) an (Owher's Name - Please Print) (Street or P.O. Box) (Zip Code) (City) (State) (Continued on page 2)

When Recorded Return Document to: Mel VRooman Po Box 814 Congress AZ 85332 Check here is this is a change of address. Telephone: 480-399-5805 E-mail address: VRo 700 Yahoo.com		
AFFIDAVIT OF PERFORMANCE OF ANNUAL WORK		
1. State of Arizona, County of <u>Yavapa</u> ss:	BLM	3 2
2.1 (Name) Melburn N VROoman	Date Stamp	
3. Reside at (Address) Po Box 814	Stamp	113 AUG 27 F
		ā n

State AZ zip 85332 being duly sworn, depose and say that I am a citizen of the United States, more than eighteen years of age, and that all of the facts set forth in this affidavit, subject to the provisions and penalties of 18 U.S.C. 1001 pertaining to the filing of false, fictitious, or fraudulent statements with the United States, are true and correct according to the best of my knowledge, information and belief.

4. Owner's name and address (If not shown in Items 1-3 above). Edward C Husting and
Kathleen A Muctine 11865 August 1 Such Co D. C. 1875

5. That I am personally acquainted with the mining claim(s). The work and improvements were made by and at the expense of the owner(s) of said claim(s). Said contiguous group of claims, listed on this document, are situated in the

Weaver (optional) Mining District; Vavapai County, Arizona.

County Vavapan

City Congress

			/			
Line No.	AMC NUMBER	CLAIM/SITE NAME	COUNTY RECORDER DATA (If available)	TWP	RNG	SEC
1	412210	Badger	B4835 P. 800 Amend B. 4846 P. 401	13N	IW	21
2	414687	on My Gold	B.4870 P.928	10N	4W	18
3	414688	Red Flats Top	B.4870 P. 924	ION	4w	18
4	414689	Rocky Gulch	B4870 P. 927	ION	4W	18
5	414690	The Rusty Pick	B4870 P. 926	10N	4W	18
6	414692	Upper Antelope EAST	B 4870 P. 929	ION	4 W	17

414692

Form: MCF108
Revised Jan. 2006
Page 1 of 2
SEP 11 2003

					Stamp	T I	OENIX, ARIZO	A7 STATE OF 1	
7	414692	Upper	Antelope West	B, 48	10 P. 930	ION	471	-/7-	ř.
8						The second secon			
9					and the second second				c)
Septen spon s conti	nber 1, 20 1≥ aid claim(s) or guous group o t the following	persons	ting at 12 o'clock new for more of a conting of the benefit of all were employed to produce the produc	guous group not includin perform the v	of claims for the g the location wolverk and improver Barrett	benefit of all k.	bed herei	r partty out	
			N. 01	N	(\ \ \ \ \ \ \ \ \ \ \ \ \ \ \ \ \ \ \		`		
	ed: 8 27	13 Sign	ature:	Notary Public	this aver	day of _A	ugust	-20 <i>[3</i>	
By: Notan My Co Bures Arizo		pires (N Vroma 25/31/2016	No Ch	o. of Claims:	Samra Nota Maricopa (My Comm. E	Habibavis ry Public County, Arizo Expires 05-3 \$10 = 1	1-16 7 D	
				L					

BLM Date

Form: MCF108 Revised Jan. 2006 Page 2 of 2 Form 3830-2 (September 2010)

U D STATES DEPARTMENT OF THE INTERIOR BUREAU OF LAND MANAGEMENT

MAINTENANCE FEE WAIVER CERTIFICATION



FORM APPROVED OMB NO. 1004-0114 Expires: August 31, 2013

SEE INSTRUCTIONS ON PAGE 2

(Street or P.O. Box)

(State)

(Zip Code)

(City)

(Continued on page 2)

 This small miner waiver is filed for the assessment year beginning on September 1, 201 The undersigned and all related parties owned ten or fewer mining claims, mill, or tunnel 	3 and ending on September 1, 2014
United States of America on September 1, 2013.	sites located and maintained on Federal lands in the
3. The undersigned have performed the assessment work required by law for each mining cla	im listed prior to filing this waiver and understand that b
filing this form, an affidavit of assessment work must be recorded by the December 30th for	ollowing the filing of this waiver.
 The undersigned understand that if the assessment work obligation has not yet come due un 	nder 30 U.S.C. 28 (for those claims in their first
assessment year only), a notice of intent to hold reciting this condition must be recorded by	the December 30th following the filing of this waiver.
5. The undersigned understand that mill and tunnel sites may also be listed upon this waiver a	and be waived from payment of the maintenance fee, and
that a notice of intent to hold for these sites is required to be recorded by the December 30 6. The undersigned understand and acknowledge that pursuant to 43 U.S.C. 1212 and 18 U.S.	th immediately following the filing of this waiver.
fraudulent document with the Bureau of Land Management may result in a fine of up to \$2	250 000, a prison term not to exceed five years or both
7. The mining claims, mill or tunnel sites for which this waiver from payment of the maintenance.	ance fees is requested are:
CLAIM OR SITE NAME	BLM RECORDATION SERIAL NUMBER
1. Devils Nest AU2 /	AMC 358837
2. Devils Nest Aulo	Amc 358838
3. Devils Nest AUII	AMC 358839
4. Devils Nest AUI	AMC 358836
5. Cougar Run	AMC 344708
6. LIKKER GITTER	Amc 345233
7. Thats Nice	AMC 403516
8. Thats Nice #1	AMC 403517
9. That's Nice # 2	AMC 403518
10.	· ·
The owner(s) (claimants) of the above mining claims and sites are:	
Melburn Vrooman M	olkum A Varanca
(Owner's Name - Please Print)	(Owner's Signature)
	(Similar)
(Street or P.O. Box)	****
Congress AZ 8533Z	
(City) (State) (Zip Code)	65
	Z 5 N2
(Owner's Name - Please Print)	(0 1 si + × 10 10 10 10 10 10 10 10 10 10 10 10 10
(Owner's Name - Flease Frint)	(Owner's Signature)
	₹ ¬ ¬ ¬ =
(Street or P.O. Box)	N OO
	9 12 3
(City) (State) (Zip Code)	\$ - 3
(State) (Elp Code)	σ
(Ownards Manna Diagoa Duine)	(0
(Owner's Name - Please Print)	(Owner's Signature)

SEP 19 2013
BY: RS

AFFIDAVIT OF PERFORMANCE OF ANNUAL WORK	
Check here is this is a change of address. Telephone: 480-399-5805 E-mail address: VRO 700 yahoo.com	
When Recorded Return Document to: Mel VRooman Po Box 814 Congress AZ 85332	

VRooman

City Congress County Yavapai County State AZzip 85332 being duly sworn, depose and say that I am a citizen of the United States, more than eighteen years of age, and that all of the facts set forth in this affidavit, subject to the provisions and penalties of 18 U.S.C. 1001 pertaining to the filing of false, fictitious, or fraudulent statements with the United States, are true and correct according to the best of my knowledge, information and belief.

BLM Date

Stamp

4. Owner's name and address (If not shown in Items 1-3 above). __

1. State of Arizona, County of Vava

2. I (Name)


3. Reside at (Address) _

5. That I am personally acquainted with the mining claim(s). The work and improvements were made by and at the expense of the owner(s) of said claim(s). Said contiguous group of claims, listed on this document, are situated in the

Weaver (optional) Mining District; <u>Vavapai</u> County, Arizona.

Line No.	AMC NUMBER	CLAIM/SITE NAME	COUNTY RECORDER DATA (If available)	TWP	RNG	SEC
1	358837	Devils Nest AUZ	BK 4108 P.99	ION	4 W	30,31
2	358838	Devils Nest AU10	BK 4108 P. 100	10 N	4w	30,31
3	358839	Deuls Nest Auil	BK 4108 P. 95	ION	4 W	31
4	358836	Devils NestAUI	BK4109 P.97	ION	4W	31
5	344708	Cougar RUN		ION	5 W	35
6	345233	•/		ION	5W	35

Form: MCF108 Revised Jan. 2006



				Marian	
		BLM Date Stamp		"HOENIX, ARIZO	ZIII AUG 27 P
7 403516 That's Nice 1	3K 4766	P.491	9 N	4W	2 T
	3K 4765	P.117	ION	5w	36
102510 -1 1 1	3K 4766	P.492	ION	4W	30
10			TWP	RNG	SEC
John Barrett, Steve Barrett, D	Pave Pep	in Me	ents descrit	man	
	Pave Pep	In Me	el VROC	man	
That the work and improvements performed were:	Dave Pep Claim	Imp	cove me	man nts, Ro	
That the work and improvements performed were:	Pave Pep Claim Vrooman	Imp	cove me	man nts, Ro	oads, Brus
UBSCRIBED AND SWORN TO before me, a Notary	Pave Pep Claim Vrooman	Impo	ove me	man nts, Re Mot 2 Stacey Seg	bads, Brus
Dated: 8/26/13 Signature: Melburn N UBSCRIBED AND SWORN TO before me, a Notary otary Public And Sworn To before me, a Notary	Pave Pep Claim Vrooman	Impo	ove me	Stacey Seg Notary Publicopa County, omm. Expires	nooman nooman
Dated: 8/26/13 Signature: Melburn N UBSCRIBED AND SWORN TO before me, a Notary otary Public Commission Expires	Pre Pep Claim VROOMAN Public, this _ DIN AU	Imp	ove me	Stacey Seg Notary Publicopa County, omm. Expires	nooman nooman
Dated: 8/26/13 Signature: Melburn N UBSCRIBED AND SWORN TO before me, a Notary otary Public And Sworn To before me, a Notary	Pre Pep Claim VROOMAN Public, this Div A No. of Cla Check No.	Imp	day of Ala	Stacey Seg Notary Publicopa County, omm. Expires	nooman nooman

Form: MCF108 Revised Jan. 2006 Page 2 of 2 When Recorded, mail to:

WILLIAM PAUL KIRKERMINDE II 195 Rainbow Drive, #9560 LIVINGSTON, TX 77399

SPACE ABOVE THIS LINE FOR RECORDER'S USE

SPECIAL DURABLE FINANCIAL POWER OF ATTORNEY

KNOW ALL MEN BY THESE PRESENTS:

_

That I, WILLIAM PAUL KIRKERMINDE II, the undersigned principal, whose address is 195 Rainbow Drive, #9560, Livingston, TX 77399 by this instrument, hereby constitute and appoint MELBURNE N. VROOMAN, whose address is P.O. Box 814, 25545 South Ghost Town Road, Congress, AZ 85332, as my Agent to act in my name, place, and stead, and for my use and benefit as if I were personally present to transact such business and perform every act requisite and necessary to:

1. Locate, acquire, contract, manage, file, and record mining claims on my behalf, and to effect any or all of the above-described transactions to any entities on such terms and at prices my attorney may deem proper, and in my name to make, execute, acknowledge and deliver any instrument necessary to effect such transactions; and to ask for, demand, sue for, collect, recover and receive all monies which may become due and owing to me by reason of such transaction;

FURTHERMORE, I specifically authorize my above named agent to:

- 1. Buy, sell, contract, receive, possess, transfer, lease, let, demise, remise, release, encumber, hypothecate, or mortgage, whichever is applicable to accomplish the objectives heretofore described.
- 2. Sign, seal deliver or otherwise execute and/or acknowledge any and all instruments,

papers, or documents requisite and necessary to accomple the objectives heretofore described.

GIVING AND GRANTING unto said Agent, full power and authority to transact any business, perform every act and thing whatsoever requisite and necessary to fully accomplish the intent and purposes of this Special Power of Attorney, and therefore, I hereby ratify and confirm every act that said Agent shall lawfully do or cause to be done by virtue of these presents.

The validity of this Special Power of Attorney shall not be affected by my subsequent disability, incapacity, or lapse of time, and shall continue in full force and effect during my lifetime, unless sooner revoked or terminated by me in writing.

IN WITNESS WHEREOF, I (we)	have hereunto set my (our) hand(s) and seal this
lbtr day of Septembar	, 20 /O
Signature of Witness	Signature of William Paul Kirkerminde II
3170 E. Indean School Rd. Address of Witness	195 Painhow Dr # 9560 S Address of Principal
Phoenix AZ 85016 City/State/Zip	City/State/Zip

ACKNOWLEDGMENT OF PRINCIPAL			
I, William Path Kirkerminds II, the principal, sign my attorney this 16th day of Saparatas			
attorney this 16th day of Sapicaba (name to t	his po	wer of
	_ 3016) .;	and
being first duly sworn, do declare to the undersigned authority that I	sign and e	execut	e this
instrument as my power of attorney and that I sign it willingly, or wil	lingly dir	ect and	other
to sign for me, that I execute it as my free and voluntary act for the p	urposes ex	(press	ed in
the power of attorney and that I am eighteen years of age or older, of	sound mi	nd and	l under
no constraint or undue influence.			
Signature of William Paul Kirkerminde II			
AFFIDAVIT OF WITNESS			
I, Sundra N And erson, the witness, sign my nar			
power of attorney being first duly guern and do to	ne to the	forgoi	ng
power of attorney being first duly sworn and do declare to the undersign the principal signs and executes this	gned author	ority th	nat
the principal signs and executes this instrument as his power of attorned willingly or willingly disease.	y and tha	t he si	gns it
willingly, or willingly directs another to sign for him, and that I in the	presence a	and he	aring
of the principal, sign this power of attorney as witness to the principal'	s signing	and th	at to
the best of my knowledge the principal is eighteen years of age or older	, of sound	l mind	l and
under no constraint or undue influence.			
Landonaluso	on the second se	2011 1.05	
Signature of Witness	× >	23	35
	HIX, ARIZONA	Ū	ंटि
	3	.;·	7
		5	(<u>)</u>
		E102	OFFICELMA
	1 1 1	<u>≥</u>	NA.
	1.5	N	:_

PREPARATION STATEMENT

This document was prepared by:

Donald F. Steward, AZCLDP #80339 Document Resource Center, AZCLDP #80340

BLM AZ STATE OFFICE RECEIVED

2013 AUG 27 P 2: 19

PHOENIX, ARIZONA

PHOENIX, ARIZONA

PHOENIX, ARIZONA

ACKNOWLEDGMENT

State of Arizona County of Maricopa

SUBSCRIBED, SWORN TO AND ACKNOWLDGE before me by William Paul

Kirkerminde II, the principal, and subscribed and sworn to before me by $\frac{5a-67a}{\lambda}$.

Anderson, the witness, this 16th day of September, 2010

MISSIPORATO P. Steward NOTARY PUBLIC - ARIZONA MARICOPA COUNTY My Commission Expires September 13, 2014

NOTARY PUBLIC

AZSTATE OFFICE RECEIVED

AUG 21 P 2: 19



1 2 SPECIAL DURABLE FINANCIAL POWER OF ATTORNEY 3 4 KNOW ALL MEN BY THESE PRESENTS: 5 6 B box 814 Congress AZ by this instrument, hereby constitute and appoint Melburn N. Vrooman, whose address is P.O.Box 814, 25545 South Ghost Town Road, Congress, Arizona 9 85332, as my Agent to act in my name, place, stead, and for my use and benefit, as if I were 10 personally present to transact such business and perform every act requisite and necessary to: 11 12 Locate, acquire, contract, manage, file and record mining claims on my behalf; and to 13 effect any or all of the above described transactions to any entities on such terms 14 and at prices my attorney may deem proper, and in my name to make, execute, 15 acknowledge and deliver any instrument necessary to effect such transactions; and to 16 ask for, demand, sue for, collect, recover and receive all monies which may become due 17 ___ and owing to me by reason of such transaction; 18 19 FURTHERMORE, I specifically authorize my above named agent to: 20 21 Buy, sell, contract, receive, possess, transfer, lease, 22 Let, demise, remise, release, encumber, hypothecate, or mortgage, 23 whichever is applicable to accomplish the objectives heretofore described. 24 25 2. Sign, seal, deliver or otherwise execute and/or acknowledge 26 any and all instruments, papers, or documents requisite and necessary to 27 accomplish the objectives heretofore described. 28 29 GIVING AND GRANTING unto said Agent, full power and authority to transact 30 any business, perform every act and thing whatsoever requisite and

Special Power of Attorney 1

This POA doc, recol
Feb 12 2014, supplies
the full into needed
within the 60-day
time for RS 2.12.12



1	ACKNOWLEDGMENT OF PRINCIPAL
2	1 0
3	I, Robert 5 Ratty , the principal, sign my name to this power of attorney this
4	power of attorney this
5	first duly sworn, do declare to the undersigned authority that I sign and
6	execute this instrument as my power of attorney, and that I sign it
7	willingly, or willingly direct another to sign for me, that I execute it
8	as my free and voluntary act for the purposes expressed in the power of
9	attorney and that I am eighteen years of age or older, of sound mind and
10	under no constraint or undue influences.
11	
12	Solut They D
13	Signature of
14	
15	
16	AFFIDAVIT OF WITNESS
17	
18	I, Melburn N VRooman, the witness, sign my name to the
19	foregoing power of attorney being first duly sworn and do declare to the
20	undersigned authority that the principal signs and executes this
21	instrument as his power of attorney and that he signs it willingly, or
22	willingly directs another to sign for him, and that I in the presence and
23	hearing of the principal, sign this power of attorney as witness to the
24	principal's signing and that to the best of my knowledge , the principal
25	is eighteen years of age or older, of sound mind and under no constraint
26	or undue influence.
27	Melken V Vvon Signature of Witness 2 2 2 2 2 2 2 2 2 2 2 2 2 2 2 2 2 2
28	Melken V Von
29	Signature of Witness
30	

26

1	When Recorded, mail to:			
2				
3				
4				
. 5				
6	CDECTAT			
7	SPECIAL DURABLE FINANCIAL POWER OF ATTORNEY			
8	KNOW ALL MEN BY THESE PRESENTS:			
9	SI INESE PRESENTS:			
10	That I. Patricia M. Cook Av.			
11	That I, Patricia M. Cook, the undersigned principal, whose address is 3100 S. White Horse Pike,			
	#7, Hammonton, New Jersey 08037 by this instrument, hereby constitute and appoint			
12	Melburn N. Vrooman, whose address is P.O.Box 814, 25545 South Ghost Town Road, Congress, Arizona			
13	85332, as my Agent to act in my name, place, stead, and for my use and benefit, as if I were			
14	personally present to transact such business and perform every act requisite and necessary to:			
15				
16	 Locate, acquire, contract, manage, file and record mining claims on my behalf; and to 			
17	effect any or all of the above described transactions to any entities on such terms			
18	and at prices my attorney may deem proper, and in my name to make, execute,			
19	acknowledge and deliver any instrument necessary to effect such transactions; and to			
20	ask for, demand, sue for, collect, recover and receive all monies which may become due			
21	and owing to me by reason of such transaction;			
22	STATE OF STA			
23	FURTHERMORE I SPORI STORY			
24				
25	1. Buy, sell, contract, receive, possess, transfer, lease,			
26				
27	Let, demise, remise, release, encumber, hypothecate, or mortgage,			
28	whichever is applicable to accomplish the objectives heretofore described.			
29	2. Sign soal dalima			
30	organ, seal, deliver or otherwise execute and/or acknowledge			
- 0	any and all instruments, papers, or documents requisite and necessary to			
	accomplish the objectives heretofore described.			

1	
2	GIVING AND GRANTING unto said Agent, full power and authority to transact
3	any business, perform every act and thing whatsoever requisite and
4	necessary to fully accomplish the intent and purposes of this Special
5 .	Power of Attorney, and therefore, I hereby ratify and confirm every act
6	that said Agent shall lawfully do or cause to be done by virtue of these
7	presents.
8	
9	The validity of this Special Power of Attorney shall not be affected by
10	any subsequent disability, incapacity, or lapse of time, and shall
11	continue in full force and effect during my lifetime, unless sooner
12	revoked or terminated by me in writing.
13	of the the willing.
14	IN WITNESS WHEREOF, I (we) have hereunto set my (our) hand(s) and seal
15	this 25 day of Wismsen, 2011.
16	/14 ()
17	africa M. Cook
18	Signature of Witness
19	Signature of
20	975. White horse pitce 31005. WHP # 7
21	Address of Mitness
22	Address of Principal
23	Hammonton W 08037 Hammon ton, NJ 0803;
24	City/State/Zip City/State/Zip City/State/Zip
25	City/State/Zip
26	City/State/Zip City/State/Zip City/State/Zip City/State/Zip City/State/Zip City/State/Zip
27	, 'P. = m
28	
29	
30	o H

ACKNOWLEDGMENT OF PRINCIPAL

Atricia M. Cook

BLM AZ STATE OFFICE

AFFIDAVIT OF WITNESS

, the witness, sign my name to the foregoing power of attorney being first duly sworn and do declare to the undersigned authority that the principal signs and executes this instrument as his power of attorney and that he signs it willingly, or willingly directs another to sign for him, and that I in the presence and hearing of the principal, sign this power of attorney as witness to the principal's signing and that to the best of my knowledge, the principal is eighteen years of age or older, of sound mind and under no constraint or undue incluence.

Signature of Witness

1				
2				
3				
4	ACKNOWLEDGMENT			
5				
6	State of Serse			
7	County of Arante			
8	W.CA.M.C			
9	SUBSCRIBED, SWORN TO AND ACKNOWLEGE before me by	۰,Λ/) A	
10	the principal, and subscribed and sworn to before me by Ω	LICIA !	1. Cray	
11	(14400), the witness, this 25 day of Navember, 2	415	=	
12	A Natember 2	.011.		
13				
14	-// R			
15	NOTARY PUBLIC			
16				<u>p</u>
17		PHOENIX, ARIZONA	ZIII3 NUG 27 P	BLMAZSTATE OFFICE
18	GREGORÝ BOND 2ND	ij	SON S	75
19	State and New Public		27	
20	My Commission Expires Mar 16, 2016	72.2	U	200
21		الورسط مرسط مرسط	2: 2	3
22			0	[7]
23				
24				
25				
26				
27				
28				
29				

1	When Recorded, mail to:			
2				
3				
4				
5				
6	SPECIAL DUDABLE STATE			
7	SPECIAL DURABLE FINANCIAL POWER OF ATTORNEY			
8	KNOW ALL MEN BY THESE PRESENTS:			
9				
10	That I, KAThleen A. HUSTING, the undersigned principal, whose address is			
11	SAN DIEGO, CA 92128 by this instrument, hereby constitute and appoint			
12	Melburn N. Vrooman, whose address is P.O.Box 814, 25545 South Ghost Town Road, Congress, Arizona 85332, as my Agent to a second			
13	85332, as my Agent to act in my name, place, stead, and for my use and benefit, as if I were			
14	personally present to transact such business and perform every act requisite and necessary to:			
15	and perform every act requisite and necessary to:			
16	1. Locate, acquire, contract, manage, file and record mining claims on my behalf; and to			
17	effect any or all of the above described transactions to any entities on such terms			
18	and at prices my attorney may deem proper, and in my name to make, execute,			
19	acknowledge and deliver any instrument necessary to effect such transactions; and to			
20	ask for, demand, sue for, collect, recover and receive all monies which may become due			
21	and owing to me by reason of such transaction;			
22	TO A STREET OF THE STREET OF T			
23	FURTHERMORE, I specifically authorize my above named agent to:			
24 25	FURTHERMORE, I specifically authorize my above named agent to:			
26	1. Buy, sell, contract, receive, possess, transfer, lease,			
27	Let, demise, remise, release, encumber, hypothecate, or mortgage,			
28	whichever is applicable to accomplish the objectives heretofore described.			
29	2. Sign goal and			
30	orgn, sear, deliver or otherwise execute and/or acknowledge			
	any and all instruments, papers, or documents requisite and necessary to			
	accomplish the objectives heretofore described.			

1		
2	GIVING AND GRANTING unto said Agen	t, full power and authority to transact
3	any business, perform every act and	d thing whatsomer requisits
4		intent and purposes of this Special
5	Power of Attorney, and therefore	hereby ratify and confirm every act
6	that said Agent shall lawfully do	or cause to be done by virtue of these
7	presents.	recause to be done by virtue of these
8		
9	The validity of this Special Power	of Attorney shall not be affected by
10	any subsequent disability, incapacit	or Attorney shall not be affected by
11	continue in full force and effect du	cy, or lapse of time, and shall
12	revoked or terminated by me in writi	
13	1 33 41111	ng.
14	IN WITNESS WHEREOF, I (we) have here	Unto got an Amaria
15	this 2005 day of MARCH	ZO12 KAH
16	James d wars	
17	James of wars	Kather Justing KAH
18	Signature of Witness	Signature of
19		
20	106567 COSENO RD	11805 AVENIDA SIVRITA
21	Address of Witness	Address of Principal
22		
23	SAN DIEGO CA 92128	SAN Diego, CA 52128
24	City/State/Zip	City/State/Zip
25	나타 돌은 영화 이 경영을 보고 없다	
26		
27		AND
28		RECEI BLM AZ STA 2013 AUG 27
29		
30		0FF
		20

3	ACKNOWLEDGMENT OF PRINCIPAL
4	
5	I. KAthleen A. Husting
6	I, KAThleen A, Husting, the principal, sign my name to this 19th 2012 KAH power of attorney this 2000 day of MARCH, 2011, and being
7	
8	first duly sworn, do declare to the undersigned authority that I sign and
9	execute this instrument as my power of attorney, and that I sign it
10	willingly, or willingly direct another to sign for me, that I execute it
	as my free and voluntary act for the purposes expressed in the power of
11	attorney and that I am eighteen years of age or older, of sound mind and
12	under no constraint or undue influences.
13)
14	Fathleen a. Thisting
15	Signature of Signature of
16	AUG REC
17	
18	AFFIDAVIT OF WITNESS AFFIDAVIT OF WITNESS AFFIDAVIT OF WITNESS
19	AFFIDAVIT OF WITNESS
20	I, AMES A: WASS
21	, the witness, sign my name to the
22	foregoing power of attorney being first duly sworn and do declare to the
23	undersigned authority that the principal signs and executes this
24	instrument as his power of attorney and that he signs it willingly, or
25	"fillingly directs another to sign for him, and that I in the presence and
	healing of the principal, sign this power of attorney as witness to the
26	principal's signing and that to the best of my knowledge , the principal
27	is eighteen years of age or older, of sound mind and under no constraint
28	or undue influence.
9	
0	Some of 11 bear

Signature of Witness

1	
2	
3	
4	ACKNOWLEDGMENT
5	
6	State of California County of San Diego
7	County of S
8	Jan Diego
9	SUBSCRIBED, SWORN TO AND ACKNOWLEGE before me by Kathleen A Hustin
10	the principal, and subscribed
11	Notax Dille the witness the second of the before me by
12	the principal, and subscribed and sworn to before me by Janua Gotting Notwork, the witness, this 19 day of Mach, 2011. Doil
13	A second
14	And Mills
15	NOTARY PUBLIC
16	JANICE GRIFFING COMM. #1952528
17	Notary Public-California SAN DIEGO COUNTY My Comm. Exp. OCT 14, 2016
18	
19	RECEI MAZ STA PHOELIA.
20	Z S REC
21	
22	
23	OFFICE 20 2: 20
24	O M
25	
26	
27	
28	

1	when Recorded, mail to:
2	
3	
4	
5	
6	SPECTAL DIDARLE STREET
7	SPECIAL DURABLE FINANCIAL POWER OF ATTORNEY
8	KNOW ALL MEN BY THESE PRESENTS:
9	
10 11	That I, EDWARD C. HUSTING, the undersigned principal, whose address is 11805 Arenion Sivrita SAN DIEGO, CA 92128 by this instrument, hereby constitute and appoint
12	Melburn N. Vrooman, whose address is P.O.Box 814, 25545 South Ghost Town Road, Congress, Arizona
13	85332, as my Agent to act in my name, place, stead, and for my use and benefit, as if I were
14	personally present to transact such business and perform every act requisite and necessary to:
15	to:
16	 Locate, acquire, contract, manage, file and record mining claims on my behalf; and to
17	effect any or all of the above described transactions to any entities on such terms
18	and at prices my attorney may deem proper, and in my name to make, execute,
19	acknowledge and deliver any instrument necessary to effect such transactions; and to
20	ask for, demand, sue for, collect, recover and receive all monies which may become due
21	and owing to me by reason of such transaction;
22	AUG
23	FURTHERMORE, I Specifically and
24	
25	1. Buy, sell, contract, receive, possess, transfer, lease,
26	Let, demise, remise, release, encumber, hypothecate, or mortgage,
27	whichever is applicable to accomplish the objectives heretofore described.
28	
29	Sign, seal, deliver or otherwise execute and/or acknowledge
30	any and all instruments, papers, or documents requisite and necessary to
	accomplish the objectives heretofore described.

101,567 James Wan

Signature of Witness

or undue influence.

24

25

26

27

28

29

30

principal's signing and that to the best of my knowledge , the principal

is eighteen years of age or older, of sound mind and under no constraint

1	
2 GIVING AND GRANTING unto said Agent, full	
3 any business, perform every act and thing	power and authority to transact
4 necessary to fully accomplish the	wnatsoever requisite and
necessary to fully accomplish the intent	and purposes of this Special
Power of Attorney, and therefore, I hereby	y ratify and confirm every act
that said Agent shall lawfully do or cause presents.	e to be done by virtue of these
8	
The validity of this Special Power of Atto	rney shall not be affected by
any subsequent disability, incapacity, or	lapse of time, and shall
continue in full force and effect during my	y lifetime, unless sooner
revoked or terminated by me in writing.	
13	
14 IN WITNESS WHEREOF, I (we) have hereunto se	t mu (aux) i
15 Ecof this day of man he	2012 14 /
16	
17 James & was	
18 Signature of Witness	1 pestra
19	gnature of
20 106567 COSENORD II	1005 1005
21 Address of Witness	1805 AVENIDASIVEITA, SANDIEG Brincipal CA 92128
22	
SAN DIECO CA. 92128	PHOSING 27 F
24 City/State/Zip	ty/State/zin G O
25	ty/State/Zip G SEC
26	
27	9 N H
28	ICE 20
29	

	\cdot
1	
2	
3	
4	ACKNOWLEDGMENT
5	
. 6	State of (c), f
7	County of Contract of Contract of County of Co
8	State of California County of San Diego
9	SUBSCRIBED, SWORN TO AND ACKNOWLEGE before me by
10	the principal, and subscribed and
11	Notary Polic, the witness, this 19 day of Murch; 2011 2012 2011
12	day of Much; 2011 Osia SCH
13	
14	Janua All
15	NOTARY PUBLIC
16	
17	JANICE GRIFFING COMM. #1952528
18	Notary Public California SAN DIEGO COUNTY
19	My Comm. Exp. Oct 14, 2018
20	AUG 2
21	Sen All All All All All All All All All Al
22	ס ש Eine Company ש היי איז איז איז איז איז איז איז איז איז א
23	ED ED POFFICE P 2: 20
24	
25	
26	
27	
28	
29	

United States Department of the Interior Bureau of Land Management

Receipt

LANDS/RECREATION & PLANNING ONE N CENTRAL AVE PHOENIX, AZ 85004 -2203

No:

2866618

Phone: 602-417-9200 **Transaction #:** 2952547

Date of Transaction: 08/27/2013

CUSTOMER:

MELBURN VROOMAN

PO BOX 814

CONGRESS,AZ 85332-0814 US

LINE #	QTY	DESCRIPTION	REMARKS	UNIT PRICE	TOTAL
1	1.00	LOCATABLE MINERALS / MINING CLAIMS- NOT NEW-UNADJUD,ONE AUTH NO. ONLY / MINING CLAIM MONEY RECEIVED CASES: AMC358837/\$240.00	POL 2013/24 WAV	- n/a -	240.00
The tribution of anythings	TOTAL: \$240.0				

	PAYMENT INFORMATION						
1	AMOUNT:	240.00	POSTMARKED:	N/A			
	TYPE:	CASH	RECEIVED:	08/27/2013			
		VROOMAN, MELBURN PO BOX 814					
		CONGRESS AZ 85332-0814 US					

REMARKS	

This receipt was generated by the automated BLM Collections and Billing System and is a paper representation of a portion of the official electronic record contained therein.

When Recorded Return Document to: Mel VROOMAN PO BOX 814					
Congress AZ			2	588	31
Check here is this is			4	0359	8
Check here is this is a change of address Telephone:				0574	
E-mail address: VRO 100 Yahoo. C	_			1468	
- Janbo. C	<u>om</u>			12210	
			3	4523	27
			3	4470	2 ~
AFFIDAVIT OF PERFORMANCE OF ANNUA	AI WORK		40	0351	, (
					_
1. State of Arizona, County of Yavapai			hurban	F974	
2.1 (Name) William P. Kir	Keminde ss:	BLM Date	PHOENIX, ARIZON		
3. Reside at (Address) 195 RAIN	abow Drive	Stamp	EN	5 N2	
	21.16		X. A	35	- 1
City LIVINGSTON County			ARIZ		- 1
State 14 7: 77260			107	00	
	depose and say that I am a at forth in this affidavit, subjective, or fraudulent state.	citizen of the		0	
eighteen years of age, and that all of the facts se U.S.C. 1001 pertaining to the filing of false, fictitic correct according to the best of my knowledge, in 4. Owner's name and address (If not shown in Ite	ous, or fraudulent statement	ct to the provi	sions and p	es, more the enalties of	nan 18
4. Owner's name and address (If not shown in Ite	ms 1-3 above).	mar are on	led States,	are true an	d
5. That I am personally acquainted with the mining expense of the owner(s) of said claim(s). Said continuous (optional) Mining District;	claim(s). The work and imp	rovements we	ere made b ument, are	/ and at the	e the
Line AMC	7	Count	y, Arizona.		
No. NUMBER CLAIM/SITE NAME 1 403598 DELTA	COUNTY RECORDER DATA (If available)	TWP	RNG	SEC	7
2 403599 That's Nice #3		ION	4W	30	
3 405743 Flight Deck		ION	4W	30	
3 405743 Flight Deck				30	
5		1			
6					
Dago Jan (Ama zuman		Fo	rm: MCF10	08	

Revised Jan. 2006 Page 1 of 2

Verified by examination of loc notice ENTERED IN COMPUTER 20 balance use Q5 9.17.1>

AE 9.17.12

140 balance

AVIT OF PERFORMANCE STATE		PHOENIX. ARIZONA	_=	3
	1		~	\$
	1	2	NU6 24	> 記記
	BLM	~ ×	N	STATE OFFICE
	Date	, >	二	≥‡
	Stamp	22	JO.	四面
		70		물4
		Ž	-: 36	골 .
		<i>1</i> -3	5	m
· ·				-
nat between the dates starting at 12 o'clock noon on September 1, 20 12 at least \$				
nat between the dates starting at 12 o'clock noon on Septentern 1, 20 12 at least \$	11 -	nd anding at	12 o'clo	CK Hoor or
n said claim(s) or upon one of more of	Jaks, Melb	URN VK	10116	**
Tahn Marrell 10 1000 1100	1/2 Lin In	provem	<u>ents</u>	, Road , Br
Tahn Marrell 10 1000 1100	Plaim In	provem	<u>ents</u>	, Road, Br
That the work and improvements performed were:	<u>laim 1 m</u>	provem		
That the work and improvements performed were:	<u>laim 1 m</u>	provem		
That the work and improvements performed were:	<u>laim 1 m</u>	provem		
That the work and improvements performed were:	<u>laim 1 m</u>	provem		
That the work and improvements performed were: Cl 23/12 Signature: Paul Kirkemin	laim 1 m	provem		
That the work and improvements performed were: Cl 23/12 Signature: Paul Kirkemin	laim 1 m	provem		
That the work and improvements performed were: Color Sarrell Steve Sarrell Sa	laim 1 m	provem	tonly	Molbrum NV
That the work and improvements performed were: Dated: 923/12 Signature: Paul Kirkemin JBSCRIBED AND SWORN TO before me, a Notary Publication Output Description: A Van Custing Control of the control	laim 1 m	provem	Lonly A CUL BARY NOTARY	Molbum NV
That the work and improvements performed were: CHE Dated: 923/12 Signature: Paul Kirkemin JBSCRIBED AND SWORN TO before me, a Notary Publication CHE DAYAL CASTALLO	laim 1 m	provem	Fon Ly SAFT NOTARY MARIC MY COI	Molbum NV AH CASTILLO PUBLIC ARIZONA COPA COUNTY mmission Expires
That the work and improvements performed were: CHE Dated: 923/12 Signature: Paul Kirkemin JBSCRIBED AND SWORN TO before me, a Notary Publication CHE DAYAL CASTALLO	laim 1 m	provem	Fon Ly SAFT NOTARY MARIC MY COI	Molbrum AV AH CASTILLO PUBLIC ARIZONA COPA COUNTY mmission Expires arch 19, 2013
That the work and improvements performed were: CHE Dated: 823/12 Signature: Paul Kirkemin JBSCRIBED AND SWORN TO before me, a Notary Public Otary Public MANICIPA M.	laim 1 m	File agent	BART/NOTARY! MARIC My Con	AH CASTILLO PUBLIC ARIZONA COPA COUNTY mmission Expires arch 19, 2013
That the work and improvements performed were: Color Sterior Sterior	$\frac{2 \text{ aim}}{1000} = \frac{1000}{1000}$ $\frac{1000}{1000} = \frac{1000}{1000}$ $\frac{1000}{1000} = \frac{1000}{1000}$	File agent	Fon Ly SAFT NOTARY MARIC MY COI	Molbrum AV AH CASTILLO PUBLIC ARIZONA COPA COUNTY mmission Expires arch 19, 2013
That the work and improvements performed were: Compared Compa	laim 1 m Inde / POA on Ic, this 23 Vo. of Claims:	File agent	BART/NOTARY! MARIC My Con	AH CASTILLO PUBLIC ARIZONA COPA COUNTY mmission Expires arch 19, 2013
That the work and improvements performed were: Compared Compa	2 aim 1 m 1 de / POA on 1c, this 23 103/19/2013 No. of Claims:	File agent	BAH NOTARY MARIC My Con Me	AH CASTILLO PUBLIC ARIZONA COPA COUNTY mmission Expires arch 19, 2013
That the work and improvements performed were: Dated: 923/12 Signature: Paul Kirkemin JBSCRIBED AND SWORN TO before me, a Notary Public Otary Public Ty Commission Expires Muricupa AL Otary Of Land Management	2 aim 1 m 1 de / POA on 1c, this 23 103/19/2013 No. of Claims:	File agent	BAH NOTARY MARIC My Con Me	AH CASTILLO PUBLIC ARIZONA COPA COUNTY mmission Expires arch 19, 2013
That the work and improvements performed were: Compared Compa	laim 1 m Inde / POA on Ic, this 23 Vo. of Claims:	The agent day of A	BAH NOTARY MARIC My Con Me	AH CASTILLO PUBLIC ARIZONA COPA COUNTY mmission Expires arch 19, 2013

Form: MCF108 Revised Jan. 2006 Page 2 of 2

NOTICE OF INTENTION TO HOLD MINING CLAIMS/SITES When Recorded Return Description				
When Recorded Return Document to: Melburn N VROGMAN PO BOX BIY Congress A 2 85 332	BLM Date Stamp	PHOENIX, A	BLM AZ STAT	
Check here if this is a change of address. Telephone: E-mail Address VRo 76@ Yahoo.com		ARIZONA	TE OFFICE	
I (We) intend to hold the claims(s) and/or site(s) listed below for the calen file a Notice of Intent to Hold in the county where the claim (s) is located. Reason for filing a Notice of Intent to Hold instead of an assessment work Maintenance fee was paid to maintain claim(s) during this assessment Mill or tunnel sites. Claim(s) was located during the current assessment year. BLM has deferred assessment work (attach copy of decision granting deferment including date petition was filed.)	t filing (check o	ne):		or will

Line No.	AMC NUMBER	CLAIM/SITE NAME	COUNTY RECORDER DATA (if available)	TWP	RNG	SEC
1	414683	Cross Over	B.4870 P. 925	ION	4W	18
3	414684	De Vault Placers Fletchers Gold		ION	4W	17
4	414686	Fletchers Gold Ext	B.4870 P. 932 B.4870 P. 931	10 N	4W	18
5	414693	VIVA Gold	B. 4870 P. 933	10 N	4W	18
6				1014	400	18
7 8						
0						


Form: MCF110 Revised Jan.2006 Page 1 of 2

NOTICE OF INTENTION TO HOLD MINING CLAIMS/SIT	ES
page 2	
	BLM Date Stamp BLM The stamp of the stamp o
	PHOENIX. ARIZONA
•	Zu X. AR
	ED OFF
	TO TICE
1. State of Arizona, County of Yavapaı	
2.1 (Name) Rober T J PRITIS	
3. Reside at (Address)	ate <u>AZ</u> Zip <u>85332</u> being duly sworn, depose and eighteen years of age, that all of the facts set forth in this
say that I am a citizen of the United States, more than a say that I am a citizen of the United States, more than a say that I am a citizen of the provisions and penalties of 18 U.S.	ate <u>P</u> Z Zip <u>85332</u> being duly sworn, dependence of age, that all of the facts set forth in this seighteen years of age, that all of the facts set forth in this seighteen years of age, that all of the facts set forth in this seighteen years of age, that all of the facts set forth in this seighteen years of age, that all of the facts set forth in this seighteen years of age, that all of the facts set forth in this seighteen years of age, that all of the facts set forth in this seighteen years of age, that all of the facts set forth in this seighteen years of age, that all of the facts set forth in this seighteen years of age, that all of the facts set forth in this seighteen years of age, that all of the facts set forth in this seighteen years of age, that all of the facts set forth in this seighteen years of age, that all of the facts set forth in this seighteen years of age, that all of the facts set forth in this seighteen years of age, that all of the facts set forth in this seighteen years of age, that all of the facts set forth in this seighteen years.
statements with the office	3 above). Patricia M GOR
4. Owner's name and address (If not shown in Items 1	ike # 7 Hammonton, NJ 08037
alasta simulura Rabert I	ritty, part only
5. Dated: 8/23/12 Signature. Notes Melburn N VRooman	Welborn N Nooman x \$10 = 50
	No. of Claims: 50
Bureau of Land Management Arizona State Office	Check No:
www.az.blm.gov	For BLM Use Only

NOTICE OF INTENTION TO HOLD MINING CLAIMS/SITES When Recorded Return Document to: Mcloury N Vrooman Po Box 814 Congress AZ 85332	BLM Date Stamp	PHOENIX, ARI	2012 AUG 24 P	BLM AZ STATE	
Check here if this is a change of address. Telephone: E-mail Address VRo 700 yahoo. Com		ARIZONA	1: 39	OFFICE	
I (We) intend to hold the claims(s) and/or site(s) listed below for the caled file a Notice of Intent to Hold in the county where the claim (s) is located. Reason for filing a Notice of Intent to Hold instead of an assessment wor Maintenance fee was paid to maintain claim(s) during this assessment will or tunnel sites. Claim(s) was located during the current assessment year. BLM has deferred assessment work (attach copy of decision grantin deferment including date petition was filed.)	k filing (check one ent year.	e):			or wil

Line No.	AMC NUMBER	CLAIM/SITE NAME	COUNTY RECORDER DATA (If available)	TWP	RNG	SEC
1	412210	BAdger	B. 4835 P. 800	13N	IW	21
2	414687	OH MY Gold	B4870 P.928	ION	4W	18
3	414 688	Red Flats Top	B.4870 P. 924	ION	4W	18
4	414689	Rocky Gulch	B 4870 P. 924	ION	4W	18
	414690	The Rusty Pick		10N	4W	18
- 1	414692	Upper Antelope East		10N	4W	17
8	714012	upper Antelope West	B4870 P. 930	10 N	4W	17
9						
10			·			

Form: MCF110 Revised Jan.2006 Page 1 of 2 NOTICE OF INTENTION TO HOLD MINING CLAIMS/SITES page 2



notice, subject to the provisions and penalties of 18 U. statements with the United States, are true and correct 4. Owner's name and address (If not shown in Items 1)	tate CA Zip 92818 being duly sworn, depose and eighteen years of age, that all of the facts set forth in this S.C. 1001 pertaining to the filing of false, fictitious, or fraudulent according to the best of my knowledge, information and belief.
Bureau of Land Management	No. of Claims. CC Init. SC
Arizona State Office www.az.blm.gov	Receipt No.: 2639794 For BLM Use Only

Form: MCF110 Revised Jan. 2006 Page 2 of 2

When Recorded Return Document to: Melburn N VRooman Po Box 814
Congress AZ 85332
☐ Check here is this is a change of address. Telephone: 480 - 399 - 5806
E-mail address: VRO 70@ Yahoo. Com

AFFIDAVIT OF PERFORMANCE OF ANNUAL WORK		
1. State of Arizona, County of YQVQ pq' ss: 2. I (Name) Melburn N Vroman 3. Reside at (Address) PO BOX 814	BLM Date Stamp	BLM AZ STATE OFFI
City Concyess County Vava par State AZ zip 85332 being duly sworn, depose and say that I am eighteen years of age, and that all of the facts set forth in this affidavit, subjustic. 1001 pertaining to the filing of false, fictitious, or fraudulent statement according to the best of my knowledge, information and belief. 4. Owner's name and address (If not shown in Items 1-3 above).	a citizen of the ect to the pro nts with the Ui	United States, more than

5. That I am personally acquainted with the mining claim(s). The work and improvements were made by and at the expense of the owner(s) of said claim(s). Said contiguous group of claims, listed on this document, are situated in the

Weaver (optional) Mining District; Yavapa, County, Arizona

Line No.	AMC NUMBER	CLAIM/SITE NAME	COUNTY REC	CORDER able)	TWP	RNG	SEC
1	358837	Devils Nest AU2	BK4108	P.99	ION	4 W	30,31
2	358838	Devils Nest AUID	BK4108	f. 100	IUN	4W	30,31
3	358839		BK 4108	P. 95	10 N	4 W	31
4	358836	Devils Nest AUI	BK4109	P97	ION	4w	31
5	344708	Cougar RUN			10 N	5 W	35
6	345233	LIKKER CITTED			1014		2.1

AFFIDAVIT OF PERFORMANCE OF ANNUAL WORK - page 2

				BLM Date Stamp		70).	BLM AZ STATE OFFICE
	AMC#	Claimsite Name	DATA IF AU	ajobe	TWP	RNG	T SEC
7	403516	That's NICE	BK 4766 P	491	91	HW	5
		Thats NICE#1	BK 4765 P.	117	19N	5W	36
<u> </u>				492	ION	4W	30
9	4035 18	That's NICE#2	DK 7/66 1		1,011	·	
10		dates starting at 12 0'clock II					1

6. That between the dates starting at 12 o'clock noon on September 1, 20 11 and ending at 12 o'clock noon on September 1, 20 12 at least \$ 1800 dollars worth of work and improvements were done and performed upon said claim(s) or upon one or more of a contiguous group of claims for the benefit of all, wholly or partly outside of a contiguous group of claims for the benefit of all, not including the location work.

a Cominguous group or statute and a comi
7. That the following persons were employed to perform the work and improvements described herein:
7. That the following persons were employed to perform the work and improvements described horasty. Tohn Barrett, Steve BARRETT, Melburn Vrooman, Robert Pritty 8. That the work and improvements performed were: Claim Improvements
John Darrett Joseph Cilo Tomania ments
8. That the work and improvements performed were:
Melburn N Vrgoman
Slazla mally Down PoA agent only
9. Dated: 8/23/12 Signature: Melbur Novon PoA agent only
9. Dated dought My Child 20 17
9. Dated: 5/23/12 Signature: 7/ PERSON TO before me, a Notary Public, this 23 day of 20 12
By: Sarah Castillo
By: SARAH CASTILLO
Notary Public MARICOPA COUNTY NOTARY PUBLIC ARIZON MARICOPA COUNTY
Notary Public MAHICOPA COUNTY My Commission Expires
My Commission Expires My Commission Expires March 19, 2013 My Commission Expires
90

Bureau of Land Management Arizona State Office www.az.bim.gov No. of Claims: $9 \times $10 = 90$

Check No.: CC Init. 50

Receipt No.: <u>2439794</u>

MAINTENANCE FEE PAYMENT		
Claimant Name: Mclovan N Vrooman Address: Po Box 814 City: Congress State: AZ zip: B5332 Telephone: 480-399-5806 E-mail address: VRO 70@ yahoo. Com Signature: Melburn N Vrooman Check here if this is a change of address.	BLM Date Stamp	BLM AZ STATE OFFIC 2012 AUG 24 P 1: 4 PHOENIX. ARIZONA
LINE		W m

LINE NO.	AMC NUMBER	CLAIM/SITE NAME	COUNTY RECORDER	TWP	5 R	
1	345232	Devils Delight	DATA (If available)	- TVVP	RNG	SEC
2		Delight		ION	5W	25,26
3						
4				+		
5						
6						
7						
8						
9						
10						

List additional claims on Form MCF114.

Bureau of Land Management Arizona State Office

www.az.blm.gov

No. of Claims: Check No: 1 Init.

Receipt No.: 263979

For BLM Use Only

Form: MCF112

This form is available from the Arizona Department of Mines and Mineral Resources and may be reproduced.

United States Department of the Interior Bureau of Land Management

LANDS/RECREATION & PLANNING ONE N CENTRAL AVE PHOENIX, AZ 85004 -2203 Phone: 602-417-9200

Receipt

No:

2639794

Transaction #: 2720404 Date of Transaction: 08/24/2012

CUSTOMER:

MELBURN VROOMAN

PO BOX 814

CONGRESS,AZ 85332-0814 US

LINE #	QTY	DESCRIPTION LOCATABLE MONERAY & MARKET AND LOCATABLE DATABLE MONERAY & MARKET AND LOCATABLE DATABLE D	REMARKS	UNIT PRICE	TOTAL
1	1.00	MINING CLAIM MONEY RECEIVED	MAINT (1) 2013, WAIVER (24) NOI (12), POL (12)	- n/a -	380.00
			ТОТА	L:	\$380.00

]				
NOTE		PAYMENT INFORMATION		
NOTE: It	ems will appear on cre	dit card statement as "Bureau of Land Mgm	rt CO"	
1	AMOUNT:	1290.00	7	
		CREDIT CARD	POSTMARKED:	N/A
			RECEIVED:	08/24/2012
	NAME:	VROOMAN, MELBURN		
		PO BOX 814		
		CONGRESS AZ 85332-0814 US		
	CARD NO:	XXXXXXXXXXX9402	AUTH CODE:	207771
	NAME ON CARD:	MELBURN N VROOMAN FRONTIER G	OLD DD CCD	30///1
	EXPIRES:	10/2014	OLD PROSP	
		10/2014		
	SIGNATURE:			

	REMARKS	
	REWIARK	
	* (T) 1 1 1 (1 (1 (1)	·
		·
		•
· · · · · · · · · · · · · · · · · · ·		
		·

This receipt was generated by the automated BLM Collections and Billing System and is a paper representation of a portion of the official electronic record contained therein.

Form 3830-2 (November 2007)

UNL STATES DEPARTMENT OF THE INTERIOR BUREAU OF LAND MANAGEMENT

MAINTENANCE FEE WAIVER CERTIFICATION



FORM APPROVED OMB NO. 1004-0114

Expires: February 28, 2010

SEE INSTRUCTIONS ON PAGE 2

1. This small miner waiver is filed for the assessment year beginning at noon on September 1, 20/2 and ending at noon on September 1, 20 2. The undersigned and all related parties owned ten or fewer mining claims, mill, or tunnel sites located and maintained on Federal lands in the United States of America on September 1, 2012.

3. The undersigned have performed the assessment work required by law for each mining claim listed prior to filing this waver and understand that by filing this form; an affidavit of assessment work must be recorded by the December 30th following the filing of this waiver.

4. The undersigned understand that if the assessment work obligation has not yet come due under 30 U.S.C. 28 (for those claims in their first assessment year only); a notice of intent to hold reciting this condition must be recorded by the December 30th following the filing of this waiver.

5. The undersigned understand that mill and tunnel sites may also be listed upon this waiver and be waived from payment of the maintenance fee; and that a notice of intent to hold for these sites is required to be recorded by the December 30th immediately following the filing of this waiver.

The undersigned understand and acknowledge that pursuant to 43 U.S.C. 1212 and 18 U.S.C. 1001; the filing or recording of a false, fictitious, or fraudulent document with the Bureau of Land Management may result in a fine of up to \$250,000, a prison term not to exceed five years, or both.

7. The mining claims, mill or tunnel sites for which this waiver from payment of the maintenance fees is requested are: CLAIM OR SITE NAME BLM RECORDATION SERIAL NUMBER 1. 412210 2. 4. 5. 414 691

7. Upper A.	ntelope W.	est	AMC 414692
8.	•		
9.		*	
10.			
The owner(s) (claimants) of the	ne above mining claims	and sites are:	
Edward (Owner's	C Hustin S Name - Please Print)	9	Edward C Husting (Owner's Signature)
11805 A	reet of P.O. Box)	vrita	
San Diego	(State)	92818 (Zip Code)	
KAthleen (Owner's	A Hustin Name - Please Print)	9	KAthleen A Husting (Owner's Signature)
11805 Av	enida Sivr	ita	
San Diego	(State)	92318 (Zip Code)	
Agent /Por	Manute - Please Print)		Melburn N VRooman Melburn Vroom POA (Grant's Signature) Agentonly
(Str	eet or P.O. Box)		
(City)	(State)	(Zip Code)	ENTERED IN COMPUTER
Continued on page 2)			RE 9.17.12


	, ,		
(Owner's Name - Please Print)	(Owr	ier's Signature)	
(Street or P.O. Box)	(City)	(State)	(Zip Code
	, ,,,	(,	,
(Owner's Name - Please Print)	(Own	er's Signature)	
(Street or P.O. Box)	(City)	(State)	(Zip Code
(Owner's Name - Please Print)	(Own	er's Signature)	
(Street or P.O. Box)	(City)	(State)	(Zip Code
(Owner's Name - Please Print)	(Own	er's Signature)	
(Street or P.O. Box)	(City)	(State)	(Zip Code)

INSTRUCTIONS

- 1. This certification is made under the provisions of §1744 of Title 43 and § 28-28k of Title 30 of the United States Code; and the regulations thereunder (43 CFR Part 3830).
- 2. The claimant(s) must fill in the dates in paragraph 1 for the beginning and ending of the assessment year for which this waiver is sought.
- 3. The claimant(s) must fill in the date in paragraph 2 for the beginning of the assessment year for which this waiver is sought.

agency of the United States any false, fictitious or fraudulent statements or representations as to any matter within its jurisdiction.

- 4. All claim and site names and Bureau of Land Management (BLM) serial numbers must be listed for the mining claims, mill sites, and tunnel sites for which the waiver is sought.
- 5. All owners of the mining claims, mill sites, and tunnel sites and their addresses must be given.
- 6. This waiver form must be signed by all the claimants or their designated agent, in original form. If an agent is designated, a notarized designation of agent, signed by all of the claimants with proper address given, must be submitted with this waiver.
- 7. This form must be filed no later than September 1st for the upcoming assessment year in the BLM State Office where the mining claims or sites are recorded, or the waiver cannot be granted by the BLM. (Example: to obtain a waiver for the assessment year 2000, which begins at noon on September 1, 1999, you must qualify for and file for a waiver no later than September 1, 1999, in the proper BLM State Office).
- 8. For all mining claims which require assessment work, you must record an affidavit of labor on or before the December 30th immediately following the filing of this waiver. For all other mining claims or sites waived, you must record a notice of intent to hold on or before the December 30th immediately following the filing of this waiver.
- 9. Mill and tunnel sites may also be listed upon this waiver and be waived from payment of the maintenance fee. A notice of intent to hold for these sites is required to be filed by the December 30th following the filing of this waiver.



	1	when Recorded, mail to:
	2	
	3	
·	4	
	5	
	6	SPECIAL DURABLE FINANCIAL POWER OF ATTORNEY
	7	THE POWER OF ALTORNEY
	8	KNOW ALL MEN BY THESE PRESENTS:
	9	
	10	That I, KAThleen A. HUSTING, the undersigned principal, whose address is
	11	SAN DIEGO, CA 92128 by this instrument, hereby constitute and appoint
	12	Melburn N. Vrooman, whose address is P.O.Box 814, 25545 South Ghost Town Road, Congress, Arizona
-	13	85332, as my Agent to act in my name, place, stead, and for my use and benefit, as if I were
]	14	personally present to transact such business and perform every act requisite and necessary to:
]	.5	
1	. 6	1. Locate, acquire, contract, manage, file and record mining claims on my behalf; and to
1	.7	effect any or all of the above described transactions to any entities on such terms
1	.8	and at prices my attorney may deem proper, and in my name to make, execute,
1	9	acknowledge and deliver any instrument necessary to effect such transactions; and to
2	0	ask for, demand, sue for, collect, recover and receive all monies which may become due
2	1	and owing to me by reason of such transaction;
2	2	
2	3	FURTHERMORE, I specifically authorize my above named agent to:
2	4	C AA
2.	5	1. Buy, sell, contract, receive, possess, transfer, lease,
2	6	Let, demise, remise, release, encumber, hypothecate, or mortgage,
2	7	whichever is applicable to accomplish the objectives heretofore described.
28	3	
29)	2. Sign, seal, deliver or otherwise execute and/or acknowledge
30)	any and all instruments, papers, or documents requisite and necessary to
		accomplish the objectives heretofore described.

1		. C	
2		GIVING AND GRANTING unto said Agent, ful	l power and authority to transact
3		any business, perform every act and thin	g whatsoever requisite and
4		necessary to fully accomplish the intent	and purposes of this Special
5		Power of Attorney, and therefore, I here	by ratify and confirm every act
6		that said Agent shall lawfully do or cau	se to be done by virtue of these
7	,	presents.	
8			•
9		The validity of this Special Power of At	torney shall not be affected by
10		any subsequent disability, incapacity, o	r lapse of time, and shall
11		continue in full force and effect during	my lifetime, unless sooner
12		revoked or terminated by me in writing.	
13			
14		IN WITNESS WHEREOF, I (we) have hereunto	set my (our) hand(s) and seal 2012 KAH
15		this 200 day of MARCH	2012 NATE
16		À. 4	() 2.1 KAH
17	.•	Camer & Wass	Kather A Husting KAH
18		Signature of Witness	Signature of
19		101 Meg Comme to	C
20	: -	106567 Cosens RP	11805 AVENIDA SIVRITA
21	·	Address of Witness	Address of Principal
22		C. Nova Ca 02/70	5.)
23		SAN DIECO CA 92128	SAN Diego, CA 52/28
24		City/State/Zip	City/State/Zip
25			
26			
27	A C		

I, KAH leen A, Husting, the principal, sign my name to this 2012 KAH power of attorney this 2013 day of MARCH, 2011, and being first duly sworn, do declare to the undersigned authority that I sign and execute this instrument as my power of attorney, and that I sign it willingly, or willingly direct another to sign for me, that I execute it as my free and voluntary act for the purposes expressed in the power of attorney and that I am eighteen years of age or older, of sound mind and under no constraint or undue influences.

Kattleen a. Thesting

Signature of

PHOENIX. ARIZONA

BLM AZ STATE OFFICE

AFFIDAVIT OF WITNESS

foregoing power of attorney being first duly sworn and do declare to the undersigned authority that the principal signs and executes this instrument as his power of attorney and that he signs it willingly, or willingly directs another to sign for him, and that I in the presence and hearing of the principal, sign this power of attorney as witness to the principal's signing and that to the best of my knowledge, the principal is eighteen years of age or older, of sound mind and under no constraint or undue influence.

Samoducen

Signature of Witness

1								-		
2						•				
3										
4				ACKNOWLEDG	ÆNT			F		
5					/					
6				State of	(al. for San (1.4				-
7				County of	5 an (Deal				
8						J				A Host
9				SUBSCRIBED,	SWORN TO AND	ACKNOWLEGE	before m	by K	thleen	
10				the princip	oal, and subsc	cribed and sw	orn to be	efore me l	by Jane	<u>e Gy</u> H.,
11			Nota	y Public.	the witness,	this <u> </u>	day of	nach.	3011- Oo	KAH /
12		•								9
13	114.4		•							
14				france	20 July					
15				NOTARY PUBL	IC ())		1		ANICE GRIF	FING
16			•		, ()		3	3	AN DIEGO COU	
17							1	M) C	omm. Exp. OCT	14, 2015
18		1.3 (3.								
19										
20									·	
21										
22										
23										
24					•					

. 1	when Recorded, mail to:	
2		*
3		
4		
5		
6 ⁻	SPECIAL DURABLE ETNAM	CIAL POWER OF ATTORNEY
7	212011 DOIGNIE ETHAN	CIAL POWER OF ATTORNET
8	KNOW ALL MEN BY THESE PRESENTS:	
9		
10	That I, EDWARD C. Husting, the undersigned	principal, whose address is
11	11805 AveniOA SIVRITA SAN DIEgo, CA 92128 by this instrument	
12	Melburn N. Vrooman, whose address is P.O.Box 814	25545 South Ghost Town Road, Congress, Arizona
13	85332, as my Agent to act in my name, place, stea	nd, and for my use and benefit, as if I were
14	personally present to transact such business and	perform every act requisite and necessary to:
15		
16	 Locate, acquire, contract, manage, fit 	e and record mining claims on my behalf; and to
17	effect any or all of the above describ	ed transactions to any entities on such terms
18	and at prices my attorney may deem pro	per, and in my name to make, execute,
19	acknowledge and deliver any instrument	necessary to effect such transactions; and to
20	ask for, demand, sue for, collect, rec	over and receive all monies which may become due
21	and owing to me by reason of such tran	saction;
22		40EI W A
23	FURTHERMORE, I specifically authorize	The same of the sa
24		
25	 Buy, sell, contract, receive 	e, possess, transfer, lease,
26	Let, demise, remise, releas	e, encumber, hypothecate, or mortgage, w
27	whichever is applicable to	accomplish the objectives heretofore described.
28		
29	2. Sign, seal, deliver or othe	cwise execute and/or acknowledge
30	any and all instruments, pa	pers, or documents requisite and necessary to
	accomplish the objectives he	eretofore described.

-

I, EDWARD C, HUSTING, the principal, sign my name to this 2012 SCH power of attorney this 2012 MARCh, 2011, and being first duly sworn, do declare to the undersigned authority that I sign and execute this instrument as my power of attorney, and that I sign it willingly, or willingly direct another to sign for me, that I execute it as my free and voluntary act for the purposes expressed in the power of attorney and that I am eighteen years of age or older, of sound mind and under no constraint or undue influences.

AFFIDAVIT OF WITNESS

Signature of

I, Jones J. Wass, the witness, sign my name to the foregoing power of attorney being first duly sworn and do declare to the undersigned authority that the principal signs and executes this instrument as his power of attorney and that he signs it willingly, or willingly directs another to sign for him, and that I in the presence and hearing of the principal, sign this power of attorney as witness to the principal's signing and that to the best of my knowledge, the principal is eighteen years of age or older, of sound mind and under no constraint or undue influence.

106 569 James Wen

Signature of Witness

NOTICE!!

These documents have been scanned! Do not place un-scanned documents beneath this notice! Do not remove this notice from this file!

GPO Jacket No. 560-102 Print Order 61540 Rise Business Services, LLC Job=AZ15 5/16/2019



Box Number = AZ15054



Claim Begin-End: AMC412210-AMC412210

6 Location Notices-Amendments and Supporting Documents

MINING CLAIM STATUS REPORT

DATA	MTP Checked by
ENTERED DEC 1.5 2011 pa	GEO Checked by
LEAD SERIAL NUMBER AMC 122	thru AMC
# OF CLAIMS & TYPE	CHARGES
# LODE	Location Fee @ \$34 = \$
# PLACER	Processing Fee @ \$15 = _\$
# ASSOCIATION PLACER	Maintenance Fee @ \$140 = _\$
# MILL SITE	Overage (+) \$
# TUNNEL SITE	Shortage(-) \$
	Other Fees \$
	TOTAL \$ 4/89 '
ARE THERE ENOUGH LOCATORS? Yes () No ()	8 acres + 1 AMEND - \$10
Over-the-Counter () Mail ()	TIMELY FILED? Yes (1) No ()
LEGAL DESCRIPTION - T /3/ R /	W sec 2 /
T R	SEC
	SEC
T R	SEC
BLM () FOREST SERVICE ()	SUBJ TO PL 359: Yes () No ()
WILDERNESS AREA: No () Yes () _	
SPLIT ESTATE - N/A() SX() PX() S Proper Notice Filed if Located on SHR.	
RECONVEYED MINERALS ON BLM LANDS REQUIR Open to Entry on:	E OPENING ORDERS FROM 1944 TO 1993 -
OTHER () The claim med fees a filing 2) filed win on lands open to minu when the location relice w	90 days of location 2 3) located
Claimant acknowledges that portions of the following	lowing claims(s) site(s) may be void or voldable.
	· · · · · · · · · · · · · · · · · · ·
Printed Name of Claimant	Signature of Claimant
****** FINAL	ADJUDICATION *****************
DATE 161	2 INITIALS

United States Department of the Interior Bureau of Land Management

LANDS/RECREATION & PLANNING ONE N CENTRAL AVE PHOENIX, AZ 85004 -2203

Phone: 602-417-9200

Receipt

No:

2467407

Transaction #: 2543625

Date of Transaction: 11/22/2011

CUSTOMER:

DEC 15 2011 QB

EDWARD C HUSTING

PO BOX 814

CONGRESS,AZ 85332-0814 US

LINE #	QTY	DESCRIPTION	REMARKS	UNIT PRICE	TOTAL	
1		LOCATABLE MINERALS / MINING CLAIMS-NEW,UNADJUD, ONE OR MORE AUTH NOS / NEW MINING CLAIM LOCATION FEE \$34 CASES: AMC412210/\$34.00		- n/a -	34.00	
2	1.00	LOCATABLE MINERALS / MINING CLAIMS-NEW,UNADJUD, ONE OR MORE AUTH NOS / NEW MINING CLAIM MAINT FEE \$140 CASES: AMC412210/\$140.00		- n/a -	140.00	
3	1.00	LOCATABLE MINERALS / MINING CLAIMS-NEW,UNADJUD, ONE OR MORE AUTH NOS / NEW MINING CLAIM PROCESSING FEE \$15 CASES: AMC412210/\$15.00		- n/a -	15.00	
4	1.00	LOCATABLE MINERALS / MINING CLAIMS-NOT NEW- UNADJUD,ONE AUTH NO. ONLY / MINING CLAIM MONEY RECEIVED CASES: AMC412210/\$10.00	Amer I ment	- n/a -	10.00	
	TOTAL: \$199.00					

	PAYMENT INFORMATION					
NOTE: Iter	NOTE: Items will appear on credit card statement as "Bureau of Land Mgmt CO".					
1	AMOUNT:		POSTMARKED: N/A			
	TYPE:	CREDIT CARD	RECEIVED: 11/22/2011			
		HUSTING, EDWARD C PO BOX 814 CONGRESS AZ 85332-0814 US	TERED IN COMPUTER RE 1/6/12			
	CARD NO:	XXXXXXXXXXXX1750	AUTH CODE: 47034P			
	NAME ON CARD:	EDWARD C HUSTING	d L			
	EXPIRES:	09/2014				
	SIGNATURE:					

	Applications of the second of	
(REMARKS	

3	
C	
ţ	_
	-
1	J
1	S
C	כ

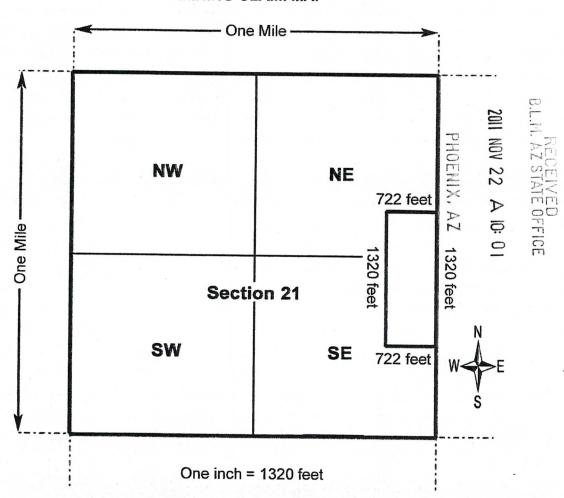
B: 4835 P: 800 09/2 ::34:31 PM NML Ana Wayman-Trujillo OFFICIAL RECORDS OF YAVAPAI COUNTY \$14.00 MELBURN VROOMAN 2011-0049842

B: 4835 P: 800 09/23/2011 04:34:31 PM NML \$14.00 Page: 1 of 2 2011-0049842

/							
X	Send To Location Notice For Placer N	Mining Claim		page 1 of 2			
	NOTICE IS HEREBY GIVEN						
/	that the <u>BAdger</u>	BLM	20	. co			
	placer mining claim has been located by	Date Stamp	PHO PHO				
	Edward CHusting and Kathleen & Husting	•	L .) OF			
	whose current mailing address is		× ×	4<			
	Po Box 814		AZ	3 90			
	Congress AZ 85332		C				
	The general course of this claim is South to North and it is situ	ated in Yavapai C	ountv. Ariz	zona.			
	This Claim is 1968 feet in length and 722 feet in width.		· · · · · · · · · · · · · · · · · · ·	-011d.			
	This claim runs from the location monument on which this loca	tion notice is post	ed				
	approximately feet in a direction to the			ment			
	and feet in a direction to the corner monument.						
	The claim is marked by four monuments, one at each corner of the location monument on which this notice is posted, is situated Township 13N Range 1W Gila and Salt River Meridian, in the Lyavapai County, Arizona.						
	This claim encompasses portions of the following quarter secti Township 13N Range 1W Gila and Salt River Meridian, in the L Yavapai County, Arizona.	ons SE and NE of ynx Creek Mining	Section 2 District,	1			
	The locality of this claim with reference to some natural object additional information concerning it's locality are as follows: 1. The Southeast corner of the claim is 1320 in a North direction monument of Section 21.	on from the Southe	ast corne				
	2. From the Southeast corner 1968 feet North to the Northeast to the Northwest corner thence 1968 feet South to the Southweel East to the beginning.	corner thence 722 est corner thence	2 feet Wes 722 feet	t			
	DATED AND POSTED on the ground this 17 th da	ay of September,	2011.				
	LOCATOR Edward C Hosting Addre	ess Po Box	814				
D'	LOCATOR Kathleen A. Husting Address	Congres	_	85332			
Curter	LOCATOR Kathleen A. Husting Addre	ess Po Box		Yavioni i			
	Melburn N Vroman (agent only)	Congress	A2 6	35222			
	Melburn N Vroman (agent only)	Lingiess		1000			

page 2 of 2

MINING CLAIM MAP



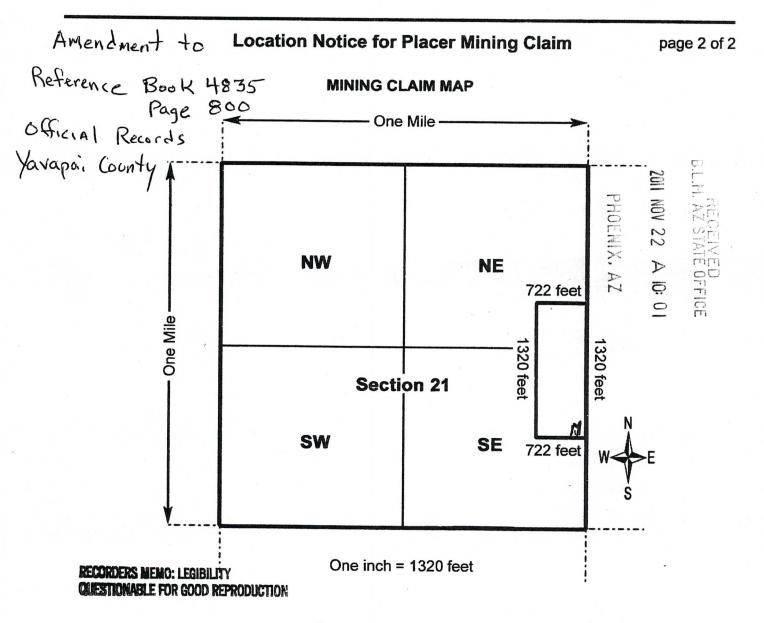
- 1. The above map depicts the ________ placer mining claim located on Section 21, Township 13N, Range 1W, NE and SE Quarter Sections, SENE and NESE, Gila and Salt River Meridian, the Lynx Creek Mining District, Yavapi County, Arizona.
- 2. The Type of corner and location monuments used are 2 inch white PVC posts more than 4 foot tall.
- 3. The bearings and distances in degrees and feet between claim corners are as depicted on the above map.

MC41221.0

B: 4846 P: 401 /21/2011 11:48:11 AM ANMI Ana Wayman-Trujill OFFICIAL RECORDS OF YAVAPAI COUNTY MELBURN VROOMAN 2011-0060464 B: 4846 P: 401 11/21/2011 11:48:11 AM \$14.00 Page: 1 of 2 2011-0060464 QNMI Pinton Pullinier ("Clerk De Christal Credus Christa (Christa Christa)" ("Crista) ("Crista) ("Crista) ("Crista) OFFICIAL RECORDS OF YAVAPAI COUNTY AMEND MENT For Placer Mining Claim page 1 of 2 NOTICE IS HEREBY GIVEN BADGER that the BLM placer mining claim has been located by Date Stamp whose current mailing address is 40 BOX 814 onare 55 The general course of this claim is South to North and it is situated in Yavapai County, Arizona. This Claim is 1968 feet in length and 722 feet in width. This claim runs from the location monument on which this location notice is posted direction to the corner monument feet in a <u>NoRTH</u> direction to the NE corner monument. The claim is marked by four monuments, one at each corner of the claim. The location monument on which this notice is posted, is situated on Section 21 Township 13N Range 1W Gila and Salt River Meridian, in the Lynx Creek Mining District, Yavapai County, Arizona. This claim encompasses portions of the following quarter sections SE and NE of Section 21 Township 13N Range 1W Gila and Salt River Meridian, in the Lynx Creek Mining District, Yavapai County, Arizona. The locality of this claim with reference to some natural object or permanent monument and additional information concerning it's locality are as follows:

1. The Southeast corner of the claim is 1320 in a North direction from the Southeast corner monument of Section 21. 2. From the Southeast corner 1968 feet North to the Northeast corner thence 722 feet West to the Northwest corner thence 1968 feet South to the Southwest corner thence 722 feet East to the beginning. DATED AND POSTED on the ground this day of September, 2011. LOCATOR Edward C Hust PO Box Address LOCATOR KAthlern BOX Address

RS 1/6/12



- 1. The above map depicts the BADGER placer mining claim located on Section 21, Township 13N, Range 1W, NE and SE Quarter Sections, SENE and NESE, Gila and Salt River Meridian, the Lynx Creek Mining District, Yavapi County, Arizona.
- 2. The Type of corner and location monuments used are 2 inch white PVC posts more than 4 foot tall.
- 3. The bearings and distances in degrees and feet between claim corners are as depicted on the above map.

United States Departm of the Interior Bureau of Land Management

LANDS/RECREATION & PLANNING ONE N CENTRAL AVE

> PHOENIX, AZ 85004 -2203 Phone: 602-417-9200

No:

Receipt

2467407

Transaction #: 2543625

Date of Transaction: 11/22/2011

CUSTOMER:

EDWARD C HUSTING

PO BOX 814

CONGRESS,AZ 85332-0814 US

LINE #	QTY	DESCRIPTION	REMARKS	UNIT PRICE	TOTAL
1	1.00	LOCATABLE MINERALS / MINING CLAIMS-NEW,UNADJUD, ONE OR MORE AUTH NOS / NEW MINING CLAIM LOCATION FEE \$34 CASES: AMC412210/\$34.00		- n/a -	34.00
2	1.00	LOCATABLE MINERALS / MINING CLAIMS-NEW,UNADJUD, ONE OR MORE AUTH NOS / NEW MINING CLAIM MAINT FEE \$140 CASES: AMC412210/\$140.00		- n/a -	140.00
3		LOCATABLE MINERALS / MINING CLAIMS-NEW,UNADJUD, ONE OR MORE AUTH NOS / NEW MINING CLAIM PROCESSING FEE \$15 CASES: AMC412210/\$15.00		- n/a -	15.00
4	1.00	LOCATABLE MINERALS / MINING CLAIMS-NOT NEW- UNADJUD,ONE AUTH NO. ONLY / MINING CLAIM MONEY RECEIVED CASES: AMC412210/\$10.00		- n/a -	10.00
	TOTAL: \$199.00				

	PAYMENT INFORMATION					
NOTE: Iter	NOTE: Items will appear on credit card statement as "Bureau of Land Mgmt CO".					
1	AMOUNT:	199.00	POSTMARKED: N/A			
	TYPE:	CREDIT CARD	RECEIVED: 11/22/2011			
	1	HUSTING, EDWARD C PO BOX 814				
		CONGRESS AZ 85332-0814 US				
	CARD NO:	XXXXXXXXXXXX1750	AUTH CODE: 47034P			
	NAME ON CARD:	EDWARD C HUSTING				
	EXPIRES:	09/2014				
	SIGNATURE:					

DEMARKS	
REMARKS	

RUN TIME: 09:54 AM

Adm State: AZ

UNITED STATES DEPARTMENT OF INTERIOR **BUREAU OF LAND MANAGEMENT** GEOGRAPHIC REPORT WITH LAND Sorted by Serial Number

RUN DATE:

11/22/2011 Page 1 of 1

Act Pend

Serial Number:

AZA 014686

Total Case Acres:

72.730

Case Disp 14 0130N 0010W Sect Sur Typ Sur Num Suff Subdivision Casetype

289101 **AUTHORIZED**

021 **ALIQ** S2NW,SW;

∃erial Number:

AZA 023607PT

Total Case Acres:

582.501

Sur Typ Sur Num Suff Subdivision Casetype Case Disp 14 0130N 0010W Sect **Act Pend**

220200 **AUTHORIZED**

FF 021 FF MS 2731 EXCPT EASEMENTS

2 AND M&B;

Serial Number:

AZA 030012PT

Total Case Acres:

1,434.864

Sur Typ Sur Num Suff Subdivision Casetype Case Disp 14 0130N 0010W <u>Sect</u> **Act Pend**

220200

AUTHORIZED

FF 021

PART OF MS 2731;

DEPARTMENT OF INTERIOR BUREAU OF LAND MANAGEMENT

RUN DATE:

11/22/2011 Page 1 of 1

Input Parameters for Geographic Report with Land

System Id = CR

Admin State = AZ

Geo State =

Casetype Begins With

Case Disp Txt = AUTHORIZED, CANCELLED, EXPIRED, PENDING, REJECTED, RELINQUISHED, VOID, WITHDRAWN

Mer Twp Rng =

Section =

Mtrs = 14 0130N 0010W 021, 14 0130N 0010W 999

Commodity =

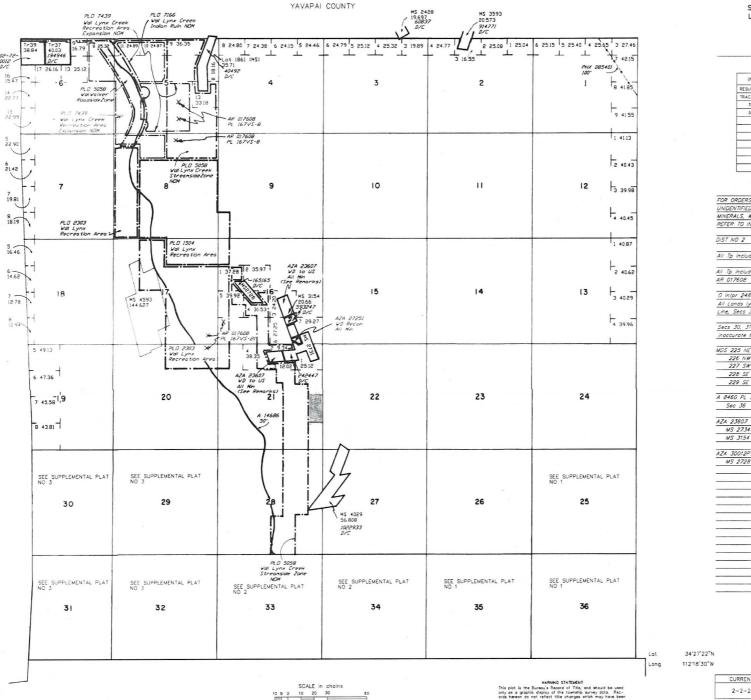
Commodity Txt =

Pending Org =

Pend Org Decode =

Total Rows Returned:

TOWNSHIP 13 NORTH RANGE 1 WEST OF THE GILA AND SALT RIVER MERIDIAN, ARIZONA



STATUS OF PUBLIC DOMAIN LAND AND MINERAL TITLES

RESURVEY	ORIGINAL SURVEY				
TRACT NO	T	R	SEC	SUBDIVISION	
37	13N	1 W	6	LOT 3	
38	13N	1 W	33	W1/2NW1/4SW1/4NE1/4	
	13N	1 W	33	W1/2SW1/4SW1/4NE1/4	
	13N	1 W	33	SE1/4NW1/4SW1/4NE1/4	
	13N	1 W	33	LOT 7	
		_	-		
			_		

FOR ORDERS AFFECTING DISPOSAL OR USE OF UNIDENTIFIED LANDS WITHDRAWN FOR CLASSIFICATION, MINERALS, WATER AND/OR OTHER PUBLIC PURPOSES, REFER TO INDEX OF MISCELLANEOUS DOCUMENTS.

All Tp included in Wdl Prescott NF Proc 6 10/21/1899

All Tp included in Determination Area PL 167 3/18/1957

O Intpr 248 1/29/1936 Wdl WP 9 (AR-6) includes All Lands lying within 50' of center line of Trans Line, Secs 30, 31, 32

Secs 30, 31 - Lot Acreage is not correct, due to inaccurate Mineral Surveys Resurveys pending.

226 NW 227 SW

A 8460 PL 359 within

AZA 23607 WD to US All including Road Esmt within MS 2734 : M&B (Re: Pot No 242447) MS 3154 : M&B (Re: Pat No 593247)

AZA 30012PT WD to US All including Road Esmt within MS 2728 : M&B (Re: Pat No 165165)

CURRENT TO